#### **CRUISE REPORT FOR THE HUDSON MISSION HUD 2008-037**

Leg 1: Sept 28-Oct 6, Leg 2 : Oct 7-Oct 13, Leg 3 : Oct 14-Oct 21

Scientific staff Karel Allard, EC (Legs 1, 2, 3) Jeff Anning, BIO, DFO (Legs 2, 3) Lenore Bajona, BIO, DFO (Leg 2) Jay Barthelotte, BIO, DFO (Leg 1) Rick Boyce, BIO, DFO (Legs 1, 2, 3) Feizhou Chen, Dalhousie Univ. (Legs 2, 3) Peter Foden, Univ. Liverpool, UK (Leg 1) Erica Head, BIO, DFO (Legs 2, 3) Edward Horne, BIO, DFO (Legs 1, 2, 3) Catherine Johnson, BIO, DFO (Leg 2) Randy King, OSD, BIO (Leg 2) Stephen Mack, Univ. Liverpool, UK (Leg 1) Miguel Angel Morales Maqueda, Univ. Liverpool, UK (Leg 1) Hilary Moors, Dalhousie Univ. (Leg 3) Tim Perry, ERD, BIO (Legs 1, 2, 3) Merle Pittman (Leg 2) Murray Scotney, BIO, DFO (Leg 1) David Slauenwhite, BIO, DFO (Leg 1) Jeffrey Spry, ERD, BIO (Legs 2, 3) George States, OSD, BIO (Leg 2) John Wynar, Univ. Southampton, UK (Leg 1)

#### **Objectives**

The main objectives of the mission were:

- to obtain synoptic fall observations of the hydrography and the distributions of nutrients, phytoplankton, zooplankton and bacteria along three sections on the Scotian Shelf and one in Cabot Strait, i.e. to carry out the fall Atlantic Zone Monitoring Programme (AZMP).
- to retrieve moorings along a section (SS-B) across the slope waters of the central Scotian Shelf, to deploy moorings along the extension of the Halifax Section and to take hydrographic profiles and collect water samples at mooring stations. This part of the programme is in collaboration with members of the UK RAPID-WAVE (West Atlantic Variability Experiment) programme.

Additional objectives were:

- to carry out hydrographic, chemical and biological sampling at stations in the Gully and Roseway Basin and at stations along a transect across the NE Channel
- to measure the underwater light field (1-2 times per day) and measure levels of CDOM (coloured dissolved organic material)

- to monitor temperature, salinity and *in vivo* phytoplankton fluorescence continuously in the near surface (using a flow-through system)
- to deploy an APEX profiling float in the slope waters (>2000 m) off Banquereau Bank
- to examine the vertical distribution of mesozooplankton at depths of up to 1000 m beyond the shelf-break
- to investigate the vertical distribution of macroplankton (e.g. krill) in NE Channel, the shelf basins, the Gully and Cabot Strait
- to sample using the MVP (Moving Vessel Profiler) between stations on the BBL , HL and NE Channel sections
- to record acoustic backscattering along the ship's track
- to deploy/recover moorings at HL2
- to identify and enumerate birds during transit between stations and lines
- to collect and preserve water samples for analysis of carbon dioxide levels and to measure dissolved oxygen and pH at AZMP stations
- to make VLOPC drops at stations of the main monitoring lines
- to retrieve 'whale listening' moorings in Shortland and Haldiman canyons
- to deploy drifters off Cape Breton and Newfoundland, north of the Cabot Strait line
- to collect stage V *Calanus finmarchicus* at their overwintering depths to measure lipid content

#### Summary of mission accomplishments and problems encountered

All of the stations of the main AZMP lines were sampled, so that the first major objective, the core AZMP sampling, was successfully completed. All but one of the moorings on the SSB line were successfully recovered and all of the moorings planned for the Halifax Line extension were successfully deployed, and the hydrographic and water sampling were carried out, so that the second major objective was also successfully completed. Additional stations were sampled as required by the additional objectives stated above and all objectives were achieved, although one station planned for Jordan Basin was not sampled, because of an incident that caused a delay early in the second leg of the trip (see below).

During the first leg of the cruise the mooring work in the slope waters of the Halifax Line was done in collaboration with the scientists from the UK "RAPID" programme. Accompanying CTD profiles were collected and water sampling was also carried out along with some biological net sampling. A report of this work is given in Appendix A.

Early during the second leg of the cruise, as the CTD was being brought in from a deployment at HL2, the package was pulled up through the block. The cable broke and the CTD fell to the bottom in 150 m of water. The position was marked, and the CTD was eventually retrieved some 2 months later by a commercial company using an unmanned submersible. This accident was caused by the fact that relatively few members of the crew had enough training or experience in driving the winch used to deploy and retrieve this piece of gear and at the time of the incident an inexperienced crew member was being trained on the job. The clearance is very limited getting the CTD in through the doors and on board, and it requires very precise coordination between

bringing in both the cable and the boom extension at the same time. It is our understanding that Coastguard does not recognize the degree of skill/experience required, so that crew members who do become adept at this may be switched to other ships, or to other duties, to the detriment of the scientific programme, not to mention causing a substantial expense in financial terms. Following the loss of the CTD the ship continued with other activities, while the technical operations team back at BIO put together a new CTD package. The ship returned to Dartmouth to pick this up, but the new package could not be fitted with an oxygen sensor, since there were none available. Thus, there were no continuous profiles of oxygen concentration during the second and third legs of the mission.

The second leg of the mission was to the western Scotian Shelf and Northeast Channel, and sampling was along the Browns Bank and PS line. There was also sampling along the shelf portion of the Halifax section, for which the stations in the slope waters had been sampled on the first leg. The PS (Peter Smith) Line was run in order to examine the flux of nutrients into and out of the Gulf of Maine via this route (no project report provided). As well as standard AZMP sampling, on these three lines the MVP (Moving Vessel Profiler), fitted with an LOPC (Laser Optical Plankton Counter), was towed between adjacent stations. At each station there were vertical LOPC drops using a second borrowed device, so that there could be a comparison between the number of particles counted by each sampling method. Also during this leg of the cruise, samples of stage V *C. finmarchicus* were collected for lipid analysis (see report by Catherine Johnson below).

The third leg of the mission was to the eastern Scotian Shelf, the Gully and Cabot Strait. The deployment of drifters north of the Cabot Strait line was carried out in support of a project lead by Peter Smith (no project report provided) and "whale-listening" moorings in Shortland and Haldiman canyons were recovered in support of a project of a graduate student from Dalhouise University (see report by Hilary Moors below). In addition to the AZMP sampling along the Cabot Strait and Louisbourg Lines, 4 stations were sampled in the central Gully and Gully mouth.

Throughout the cruise, except in the Marine Protected Are of the Gully, acoustic backscatter signals were collected at two frequencies to determine the vertical distribution and abundance of macrozooplankton (see report by Norman Cochrane below) and when the ship was under way, during the daylight hours, a survey for pelagic birds was carried out from the bridge (see report by Karel Allard below).

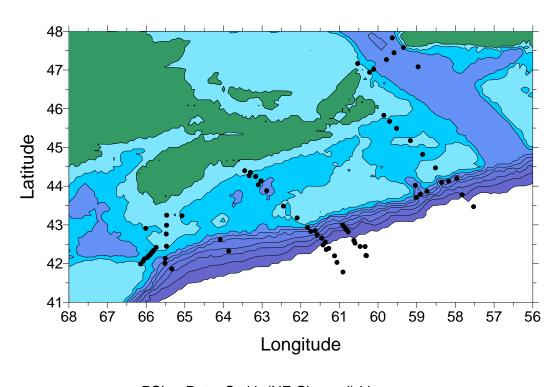
### Summary bridge log for the Hudson mission 2006-052

Date	Time	Event	Staion name	Lat (Deg)	Long (Deg)	Sounding	Activity
28-Sep-08	1906	1	HL2	44.27	-63.32	228	RING NET 1 - 1
28-Sep-08	1918	2	HL2	44.27	-63.33	162	RING NET 1 - 2
28-Sep-08	1937	3	HL2	44.26	-63.33	156	RING NET 1 - 3
28-Sep-08	1956	4	HL2	44.26	-63.34	150	CTD 1
29-Sep-08	1523	5	SSB-0	43.00	-60.92	795	MOORING BCX HOOKED
29-Sep-08	2000	6	SSB-2	42.82	-60.77	2788	MOORING BZ ABOARD
29-Sep-08	2022	7	SSB-2	42.82	-60.77	2656	CTD 2
30-Sep-08	0010	8	BUOY-3	42.59	-60.63	3190	CTD 3
30-Sep-08	0505	9	SSB-0	42.98	-60.90	1874	CTD 4
30-Sep-08	0731	10	SSB-1	42.92	-60.83	2221	CTD 5
30-Sep-08	1820	11	BUOY-B4	42.44	-60.34		RECOVERY BUOY
30-Sep-08	2111	12	SSB-5	42.21	-60.32		RECOVERY BUOY B-5
30-Sep-08	2307	13	POS-2	42.20	-60.30	4032	CTD 6
01-Oct-08	0501	14	B4	42.44	-60.47	3574	CTD 7
01-Oct-08	1120	15	SSB-3	42.60	-60.63	3200	RECOVERY MOORING B-3
01-Oct-08	1333	16	M1667	42.53	-60.60		RECOVERY MOORING M1667
01-Oct-08	1634	17	M1666	42.87	-60.82		RECOVERY MOORING M1666
01-Oct-08	2201	18	HL11	41.78	-60.91	4331	CTD 8
02-Oct-08	0418	19	HL10	42.03	-61.06	3985	CTD 9
02-Oct-08	1440	20	RS6	42.16	-61.07	3796	DEPLOYED MOORING RS6
02-Oct-08	1902	21	RS5	42.39	-61.28	3393	DEPLOYED MOORING RS5
02-Oct-08	2203	22	HL9	42.20	-61.14	3794	MULTINET 1
02-Oct-08	2328	23	HL9	42.20	-61.13	3794	CTD 10
03-Oct-08	0436	24	HL8	42.36	-61.34	3345	MULTINET 2
03-Oct-08	0600	25	HL8	42.36	-61.35	3318	CTD 11
03-Oct-08	1106	26	RS4	42.56	-61.37	2800	DEPLOYED MOORING RS4
03-Oct-08	1400	27	RS3	42.66	-61.46	2302	DEPLOYED MOORING RS3
03-Oct-08	1622	28	RS2	42.74	-61.58		RELEASE TESTING
03-Oct-08	1639	29	RS2	42.74	-61.58		RELEASE TESTING
03-Oct-08	1740	30	RS2	42.74	-61.58		DEPLOYED MOORING RS2
03-Oct-08	1953	31	RS1	42.85	-61.63	1126	DEPLOYED MOORING RS1
03-Oct-08	2120	32	HL6	42.83	-61.74	1186	MULTINET 3
04-Oct-08	0131	33	HL7	42.48	-61.43	2696	MULTINET 4
04-Oct-08	1551	34	SSB-1	42.93	-60.86		GRAB TO DRAG FOR MOORING
05-Oct-08	2005	35	OTN3	44.13	-63.02	172	RECOVERY MOORING OTN3
05-Oct-08	2159	36	OTN2	44.25	-63.17	162	RECOVERY MOORING OTN2
06-Oct-08	0141	37	HL2	44.27	-63.32	176	RING NET 2 - 1
06-Oct-08	0203	38	HL2	44.27	-63.32		RING NET 2 - 2
06-Oct-08	0219	39	HL2	44.26	-63.31	176	RING NET 2 - 3
06-Oct-08	0303	40	HL2	44.26	-63.31	147	CTD 12
06-Oct-08	1106	41	OTN1	44.35	-63.30	110	RECOVERY MOORING OTN1
06-Oct-08	1321	42	CARIOCA BUOY	44.03	-63.10	187	RECOVERY CARIOCA BUOY
07-Oct-08	1332	43	BEDFORD BASIN	44.70	-63.64	66	LOPC TEST
07-Oct-08	1345	44	BEDFORD BASIN	44.70	-63.65	67	MVP TEST TOW
07-Oct-08	1605	45	HL1	44.40	-63.45	82	RING NET 2-1
07-Oct-08	1624	46	HL1	44.40	-63.45	82	CTD 13
07-Oct-08	1722	47	HL1	44.40	-63.45		MVP TOW 1
07-Oct-08	1850	48	HL2	44.27	-63.32	149	RING NET 4 - 1, 4 - 2
07-Oct-08	1907	49	HL2	44.27	-63.32	145	RING NET 4 - 3
07-Oct-08	1931	50	HL2	44.27	-63.32	146	CTD 14 (CTD LOST)
07-Oct-08	2204	51	HL2	44.27	-63.31	139	LOPC 1
07-Oct-08	2242	52	HL2	44.25	-63.30	161	BIONESS 1
07-Oct-08	2355	53	HL2	44.28	-63.33	161	MVP TOW 2
08-Oct-08	0333	54	HL3	43.88	-62.88	264	LOPC 2
08-Oct-08	0402	55	HL3	43.88	-62.88	264	RING NET 5 - 1
08-Oct-08	0422	56	HL3	43.88	-62.88	264	RING NET 5 - 2
08-Oct-08	0512	57	HL3	43.89	-62.89	264	MVP TOW 3

08-Oct-08	0841	58	HL4	43.48	-62.45	88	RING NET 6 - 1
08-Oct-08	0857	59	HL4	43.48	-62.45	86	LOPC 3
08-Oct-08	1155	60	HL3	43.87	-62.87	264	BIONESS 2
08-Oct-08	1309	61	HL3	43.91	-62.91	263	BIONESS 3
08-Oct-08	2238	62	BBASIN	44.69	-63.62	68	CTD 15 (NEW CTD PACKAGE)
09-Oct-08	0140	63	HL2	44.27	-63.32	168	CTD 16
09-Oct-08	0431	64	HL3	43.88	-62.88	265	CTD 17
09-Oct-08	0726	65	HL4	43.48	-62.45	86	CTD 18
09-Oct-08	0801	66	HL4	43.48	-62.45	86	MVP TOW 4
09-Oct-08	1043	67	HL5	43.18	-62.10	102	RING NET 7 - 1
09-Oct-08	1058	68	HL5	43.18	-62.09	103	RING NET 7 - 2
09-Oct-08	1114	69	HL5	43.17	-62.09	98	CTD 19
09-Oct-08	1142	70	HL5	43.18	-62.09	97	LOPC 4
09-Oct-08	1212	71	HL5	43.19	-62.10	97	MVP TOW 5
09-Oct-08	1407	72	HL5A	42.93	-61.82	519	CTD 20
09-Oct-08	1510	73	HL5A	42.93	-61.82	412	LOPC 5
09-Oct-08	1600	74	HL5A	42.93	-61.82	412	RING NET 8 - 1
09-Oct-08	1631	75	HL5A	42.93	-61.82	412	RING NET 8 - 2
09-Oct-08	1641	76	HL5A	42.93	-61.82	412	RING NET 8 - 3
09-Oct-08	1724	77	HL5A	42.93	-61.83	516	MVP TOW 6
09-Oct-08	1846	78	HL6	42.83	-61.75	1089	RING NET 9 - 1
09-Oct-08	1942	79	HL6	42.08	-61.76	1080	CTD 21
09-Oct-08	2045	80	HL6	42.86	-61.77	1007	LOPC 6
09-Oct-08	2354	81	HL7	42.48	-61.43	2675	RING NET 10 - 1
10-Oct-08	0107	82	HL7	42.48	-61.43	2675	CTD 22
10-Oct-08	1245	83	RL6	42.32	-63.87	1896	CTD 23
10-Oct-08	1447	84	RL6	42.35	-63.85	1896	MULTINET 5
10-Oct-08	1650	85	RL6	42.38	-63.85	1896	LIGHT METER 1
10-Oct-08	1856	86	RL5	42.62	-64.08	931	MULTINET 6
10-Oct-08	1948	87	RL5	42.62	-64.08	939	MULTINET 7
10-Oct-08	2205	88	RL5	42.62	-64.08	947	CTD 24
11-Oct-08	0440	89	BBL7	41.87	-65.35	1829	CTD 25
11-Oct-08	0635	90	BBL7	41.88	-65.32	1829	MULTINET 8
11-Oct-08	0806	91	BBL7	41.89	-65.32	1829	RING NET 11 - 1
11-Oct-08	0934	92	BBL7	41.86	-65.34	1829	MVP TOW 7
11-Oct-08	1101	93	BBL6	42.00	-65.51	1016	RING NET 12 - 1
11-Oct-08	1220	94	BBL6	42.02	-65.51	930	CTD 26
11-Oct-08	1327	95	BBL6	42.02	-65.50	840	LOPC 7
11-Oct-08	1403	96	BBL6	42.01	-65.49	899	MULTINET 9
11-Oct-08	1543	97	BBL6	42.00	-65.52	899	MULTINET 10
11-Oct-08	1628	98	BBL6	42.00	-65.52	899	LIGHT METER 2
11-Oct-08	1657	99	BBL6	41.99	-65.51	899	MVP TOW 8
11-Oct-08	1801	100	BBL5	42.13	-65.50	185	CTD 27
11-Oct-08	1853	101	BBL5	42.13	-65.50	207	RING NET 13 - 1
11-Oct-08	1917	102	BBL5	42.13	-65.51	175	MVP TOW 9
11-Oct-08	2120	103	BBL4	42.45	-65.48	102	RING NET 14 - 1
11-Oct-08	2133	104	BBL4	42.45	-65.48	96	RING NET 14 - 2
11-Oct-08	2156	105	BBL4	42.45	-65.48	96	CTD 28
11-Oct-08	2230	106	BBL4	42.45	-65.48	103	LOPC 8
12-Oct-08	0111	107	PS2	42.34	-65.81	200	CTD 29
12-Oct-08	0110	108	PS3	42.30	-65.84	214	RING NET 15 - 1
12-Oct-08	0138	109	PS3	42.30	-65.84	213	CTD 30
12-Oct-08	0240	110	PS5	42.23	-65.90	238	CTD 31
12-Oct-08	0343	111	PS6	42.20	-65.94	220	RING NET 16 - 1
12-Oct-08	0416	112	PS6	42.20	-65.93	220	CTD 32
12-Oct-08	0519	113	PS7	42.16	-65.97	221	CTD 33
12-Oct-08	0651	114	PS9	42.06	-66.08	90	CTD 34
12-Oct-08	0749	115	PS10	41.99	-66.14	94	RING NET 17 - 1
12-Oct-08	0808	116	PS10	41.99	-66.15	92	CTD 35
12-Oct-08	0829	117	PS10	41.99	-66.16	92	
12-Oct-08 12-Oct-08	0852	118 119	PS10 PS8	41.99 42.12	-66.14 -66.04	92 203	MVP TOW 10 CTD 36
12-001-00	1004	119	ГОО	42.12	-00.04	203	0.000

12-Oct-08	1038	120	PS8	42.12	-66.05	209	LOPC 10
12-Oct-08	1102	120	PS8	42.12	-66.06	203	RING NET 18 - 1
12-Oct-08	1134	121	PS8	42.12	-66.05	203	MVP TOW 11
12-Oct-08	1300	122	PS4	42.27	-65.87	201	RING NET 19 - 1
12-Oct-08	1330	123	PS4	42.27	-65.87	227	CTD 37
12-Oct-08	1402	124	PS4	42.27	-65.86	227	LOPC 11
12-Oct-08	1417	125	PS4	42.27	-65.86	226	LIGHT METER 3
12-Oct-08	1456	120	PS4	42.26	-65.87	228	BIONESS 4
12-Oct-08	1614	127	PS4	42.27	-65.87	229	MVP TOW 12
12-Oct-08	1744	120	PS1	42.42	-65.74	100	CTD 38
12-Oct-08	1802	130	PS1	42.41	-65.74	100	LOPC 12
12-Oct-08	1821	131	PS1	42.41	-65.74	102	RING NET 20 - 1
12-Oct-08	1945	132	BBL4	42.45	-65.48	102	MVP TOW 13
12-Oct-08	2145	133	BBL3	42.76	-65.48	102	RING NET 21 - 1
12-Oct-08	2153	134	BBL3	42.76	-65.48	103	RING NET 21 - 2
12-Oct-08	2214	135	BBL3	42.77	-65.49	107	CTD 39
12-Oct-08	2246	136	BBL3	42.75	-65.35	107	MVP TOW 14
13-Oct-08	0018	137	BBL2	42.66	-65.47	113	RING NET 22 - 1
13-Oct-08	0036	138	BBL2	42.66	-65.47	113	CTD 40
13-Oct-08	0110	138	BBL2 BBL2	42.99	-65.47	115	LOPC 13
13-Oct-08	0110	139	BBL2 BBL2	42.99	-65.47	113	MVP TOW 15
13-Oct-08	0320	140	BBL2	43.25	-65.48	59	RING NET 23 - 1
13-Oct-08	0032	142	BBL1	43.25	-65.47	67	CTD 41
13-Oct-08	0032	142	BBLI	43.25	-66.01	156	CTD 42
13-Oct-08	0928	144	BCCJ	42.89	-66.03	150	BIONESS 5
13-Oct-08	1413	145	B005 RL1	43.24	-65.08	164	BIONESS 6
13-Oct-08	1537	146	RL1	43.22	-65.04	159	BIONESS 7
13-Oct-08	1605	147	RL1	43.25	-65.06	159	CTD 43
14-Oct-08	0925	148	HL2	44.26	-63.33	154	BIONESS 8
14-Oct-08	2207	149	M1705	44.35	-63.31	101	DEPLOY MOORING M1705
14-Oct-08	2310	150	M1706	44.25	-63.17	167	DEPLOT MOORING M1706
15-Oct-08	0003	151	M1707	44.13	-63.03	169	DEPLOT MOORING M1707
15-Oct-08	1859	152	CSL1	46.96	-60.22	74	CTD 44
15-Oct-08	1992	153	CSL1	46.95	-60.22	75	LOPC 14
15-Oct-08	1941	154	CSL1	46.94	-60.22	74	RING NET 24 - 1
15-Oct-08	2108	155	CSL3	47.10	-59.99	338	RING NET 25 - 1
15-Oct-08	2142	156	CSL3	47.10	-59.97	346	CTD 45
15-Oct-08	2225	157	CSL3	47.10	-59.95	359	LOPC 15
15-Oct-08	2254	158	CSL3	47.08	-58.97	349	BIONESS 9
16-Oct-08	0205	159	DRIFT SITE 1	47.17	-60.58	180	CTD 46
16-Oct-08	0243	160	DRIFT SITE 1	47.19	-60.58	176	DROP NORTH 1
16-Oct-08	0251	160B	DRIFT SITE 1	47.19	-60.58	176	DROP NORTH 2
16-Oct-08	0316	161	DRIFT SITE 1	47.16	-60.63	186	DROP WEST 1
16-Oct-08	0318	161B	DRIFT SITE 1	47.17	-60.63	186	DROP WEST 2
16-Oct-08	0348	162	DRIFT SITE 1	47.14	-60.57	175	DROP SOUTH 1
16-Oct-08	0351	162B	DRIFT SITE 1	47.14	-60.57	175	DROP SOUTH 2
16-Oct-08	0407	163	DRIFT SITE 1	47.17	-60.53	175	DROP EAST 1
16-Oct-08	0410	163B	DRIFT SITE 1	47.17	-60.53	175	DROP EAST 2
16-Oct-08	0854	164	DRIFT SITE 2	47.83	-59.64	329	CTD 47
16-Oct-08	0915	165	DRIFT SITE 2	47.83	-59.58	321	DROP CENTRE
16-Oct-08	0934	166	DRIFT SITE 2	47.83	-59.60	343	DROP WEST 1
16-Oct-08	0935	166B	DRIFT SITE 2	47.83	-59.60	348	DROP WEST 2
16-Oct-08	0955	167	DRIFT SITE 2	47.84	-59.59	309	DROP NORTH 1
16-Oct-08	0957	167B	DRIFT SITE 2	47.84	-59.59	307	DROP NORTH 2
16-Oct-08	1014	168	DRIFT SITE 2	47.83	-59.57	288	DROP EAST 1
16-Oct-08	1016	168B	DRIFT SITE 2	47.83	-59.57	288	DROP EAST 2
16-Oct-08	1029	169	DRIFT SITE 2	47.82	-59.58	341	DROP SOUTH 1
16-Oct-08	1030	169B	DRIFT SITE 2	47.82	-59.58	343	DROP SOUTH 2
16-Oct-08	1203	170	CSL6	47.58	-59.34	269	CTD 48
16-Oct-08	1236	171	CSL6	47.58	-59.36	289	LOPC 16
16-Oct-08	1307	172	CSL6	47.58	-59.37	308	RING NET 26 - 1
16-Oct-08	1428	173	CSL5	47.43	-59.56	480	CTD 49
							- ·

16-Oct-08	1508	174	CSL5	47.44	-59.58	480	LIGHT METER 4
16-Oct-08	1508	174	CSL5 CSL5	47.44	-59.58	480	LIGHT METER 4
16-Oct-08	1606	175	CSL5 CSL5	47.45	-59.59	478	RING NET 27 - 1
		170	CSL5 CSL4				
16-Oct-08 16-Oct-08	1815 1822	177		47.27 47.27	-59.78 -59.78	424 424	RING NET 28 - 1 RING NET 28 - 2
16-Oct-08	1857	178	CSL4	47.27	-59.78		CTD 50
	1935	179	CSL4 CSL4	47.27		466	LOPC 18
16-Oct-08	2025	180	CSL4 CSL4	47.27	-59.76 -59.77	467	BIONESS 10
16-Oct-08 16-Oct-08	2025	181	CSL4 CSL2	47.02	-59.77	464 180	RING NET 29 - 1
	2309	183		47.02			CTD 51
16-Oct-08 16-Oct-08		183	CSL2 CSL2	47.01	-60.11 -60.10	178	LOPC 19
17-Oct-08	2359 0628	184		47.00	-59.85	178 92	CTD 52
17-Oct-08	0628	186	LL1 LL1	45.83	-59.86	92 76	LOPC 20
17-Oct-08	0651	180		45.83	-59.85	86	RING NET 30 - 1
17-Oct-08	0828	188	LL2	45.66	-59.70	125	RING NET 31 - 1
17-Oct-08	0841	189	LL2	45.66	-59.70	130	RING NET 31 - 2
17-Oct-08	0902	190	LL2	45.66	-59.70	123	CTD 53
17-Oct-08 17-Oct-08	0925 1046	191 192	LL2	45.67 45.49	-59.70 -59.52	123 130	LOPC 21 LOPC 22
			LL3				
17-Oct-08 17-Oct-08	1106 1143	193 194	LL3	45.50 45.50	-59.53 -59.54	124 120	CTD 54 RING NET 32 - 1
	1143	194	LL3			120	
17-Oct-08 17-Oct-08			LL4 LL4	45.16 45.17	-59.18	-	RING NET 33 - 1 CTD 55
17-Oct-08 17-Oct-08	1438 1459	196 197	LL4 LL4	45.17 45.17	-59.17 -59.17	106 104	LOPC 23
17-Oct-08	1459	-		45.17	-59.17	-	LIGHT METER 5
	1510	198 199	LL4		-59.17 -58.85	104 219	CTD 56
17-Oct-08 17-Oct-08	1737	200	LL5 LL5	44.82 44.82	-58.84	219	LOPC 24
17-Oct-08	1835	200	LL5 LL5	44.82	-58.85	245	RING NET 34 - 1
17-Oct-08	2043	201	LL5 LL6	44.62	-58.51	62	RING NET 35 - 1
17-Oct-08	2043	202	LL6	44.40	-58.51	67	CTD 57
17-Oct-08	2038	203	LL6	44.47	-58.52	67	LOPC 25
18-Oct-08	0322	204	LL0 LL9	43.47	-57.53	3900	CTD 58
18-Oct-08	0522	205	LL9	43.47	-57.53	3900	MULTINET 11
18-Oct-08	0810	200	LL9	43.47	-57.53	3900	RING NET 36 - 1
18-Oct-08	0915	207	LL9	43.47	-57.53	3900	DEPLOYED APEX FLOAT #3272
18-Oct-08	1426	200	DALHOUSIE 1	44.20	-57.97	1553	RECOVERED 'HALDIMAND'
							MOORING
18-Oct-08	2030	210	DALHOUSIE 2	44.10	-58.36	1646	RECOVERED 'SHORTLAND' MOORING
18-Oct-08	2125	211	LL7	44.13	-58.18	692	MULTINET 12
18-Oct-08	2237	212	LL7	44.12	-58.19	625	RING NET 37 - 1
18-Oct-08	2322	213	LL7	44.11	-58.19	625	RING NET 37 - 2
19-Oct-08	0021	214	LL7	44.13	-58.18	663	CTD 59
19-Oct-08	0111	215	LL7	44.13	-58.19	663	LOPC 26
19-Oct-08	0348	216	LL8	43.78	-58.83	1924	LOPC 27
19-Oct-08	0422	217	LL8	43.78	-57.83	1708	CTD 60
19-Oct-08	0655	218	LL8	43.78	-57.83	1708	RING NET 38 - 1
19-Oct-08	0804	219	LL8	43.78	-57.83	1708	MULTINET 13
19-Oct-08	1211	220	SG23	43.87	-58.74	1091	CTD 61
19-Oct-08	1317	221	SG23	43.86	-58.75	980	MULTINET 14
19-Oct-08	1734	222	GULD3	44.02	-59.04	570	RING NET 39 - 1
19-Oct-08	1805	223	GULD3	44.02	-59.04	570	CTD 62
19-Oct-08	1857	224	GULD3	44.05	-59.04	938	BIONESS 11
19-Oct-08	2109	225	GULD4	43.81	-58.91	1850	MULTINET 15
19-Oct-08	2241	226	GULD4	43.79	-58.91	2334	CTD 63
20-Oct-08	0103	227	SG28	43.71	-59.01	778	RING NET 40 - 1
20-Oct-08	0151	228	SG28	43.71	-59.02	732	CTD 64
20-Oct-08	1621	229	HL2	44.27	-63.32	152	CTD 65
20-Oct-08	1703	230	HL2	44.27	-63.33	170	RING NET 41 - 1



#### STATIONS VISITED ON THE HUDSON 2008-037 MISSION

- PSL = Peter Smith (NE Channel) Line BC = Browns Channel \*BBL = Browns Bank Line RL = Roseway Line \*HL = Halifax Line SSL = Loder/Brit Slope water CTDs/Moorings GUL = Gully SC = Shortland Canyon HC = Haldiman Canyon \*LL = Louisbourg Line \*CSL = Cabot Strait Line D STNS = Drifter stations
- \* Main AZMP lines

#### **Routine AZMP sampling procedures**

1. <u>CTD profiles</u>: CTD profiles were collected at all stations. As well as recording temperature, depth and salinity, the CTD was also equipped with an *in situ* fluorometer to examine the vertical distribution of phytoplankton, an oxygen sensor (during leg 1 only), and with Niskin bottles. Water samples were collected at all or selected depths at all AZMP stations and stations in Roseway Basin, the Gully and in the slope waters off the Central Scotian Shelf along the SS-B line. These were used to determine: dissolved oxygen, extracted chlorophyll, nutrients, bacterial biomass and algal taxonomy. Winkler oxygen titrations and salinity determinations were carried out for the water samples collected at all depths below 250 m at stations of the SS-B line and at selected depths at other stations. pH measurements were made at all depths and samples were collected for the determination of dissolved CO2. POC, PON and HPLC pigment samples and samples for determination of absorption spectra were also taken at the surface. (Total number of profiles taken = 65)

2. <u>VLOPC drops</u>: VLOPC (Vertical Laser Optical Plankton Counter) profiles to the bottom or 300 m were taken to examine the vertical distribution of plankton "particles" on the HL, LL and CSL lines. (Total stations sampled = 27)

3. <u>Vertical net tows</u>: At the AZMP stations, a 200  $\mu$ m mesh ring net was towed vertically to collect mesozooplankton. Tows were to the bottom, or 1000 m. Vertical ring net tows using a 76  $\mu$ m mesh were taken on the Halifax Line. (Total number of vertical net tow stations = 41)

4. <u>BIONESS tows</u>: 1 in the Gully, 2 in Emerald Basin, 2 in Roseway Basin, 2 at HL2, 2 in Cabot Strait, 1 in the NE Channel and one in the chaneel to the north of Browns Bank. (Total stations sampled =11)

5. <u>MULTI-NET tows</u>: 6 off the western Scotian Shelf, 4 off the central Scotian Shelf, 2 in the Gully region, 3 off the eastern Scotian Shelf. (Total stations sampled = 15)

#### СТ EVEN STN ID\_TAG DEPTH CTD EVENT STN ID\_TAG DEPT D Т н HL2 PS5 SS-B2 PS5 SS-B2 PS5 SS-B2 PS5 SS-B2 PS6 PS6 SS-B2 SS-B2 PS6 PS6 SS-B2 SS-B2 PS6 PS6 SS-B2 SS-B2 PS6 SS-B2 PS7 SS-B2 PS7 SS-B3 PS7 PS7 SS-B3 SS-B3 PS7 PS7 SS-B3 PS7 SS-B3 PS7 SS-B3 PS7 SS-B3 SS-B3 PS7 SS-B3 PS7 PS7 SS-B3 SS-B3 PS7 SS-B3 PS9 SS-B3 PS9 SS-B3 PS9 SS-B3 PS9 PS9 SS-B3 SS-B3 PS9 SS-B3 PS9 PS9 SS-B3 SS-B0 PS9 SS-B0 **PS10** SS-B0 **PS10** SS-B0 **PS10 PS10** SS-B0 SS-B0 **PS10 PS10** SS-B0 SS-B0 **PS10** SS-B0 **PS10** SS-B0 **PS10**

#### Water sampling depths and ID numbers for CTD profiles

4	9	SS-B0	337058	30	36	119	PS8	337447	200
4	9	SS-B0	337059	19	36	119	PS8	337448	175
4	9	SS-B0	337060	8	36	119	PS8	337449	151
4	9	SS-B0	337061	3	36	119	PS8	337450	125
5	10	SS-B1	337062	2285	36	119	PS8	337451	100
5	10	SS-B1	337063	2000	36	119	PS8	337452	75
5	10	SS-B1	337064	1402	36	119	PS8	337453	60
5	10	SS-B1	337065	799	36	119	PS8	337454	50
5	10	SS-B1	337066	301	36	119	PS8	337455	40
5	10	SS-B1	337067	251	36	119	PS8	337456	30
5	10	SS-B1	337068	99	36	119	PS8	337457	20
5	10	SS-B1	337069	80	36	119	PS8	337458	10
5	10	SS-B1	337070	60	36	119	PS8	337459	2
5	10	SS-B1	337071	50	37	124	PS4	337460	200
5	10	SS-B1	337072	39	37	124	PS4	337461	125
5	10	SS-B1	337073	30	37	124	PS4	337462	151
5	10	SS-B1	337074	21	37	124	PS4	337463	124
5	10	SS-B1	337075	10	37	124	PS4	337464	101
5	10	SS-B1	337076	3	37	124	PS4	337465	75
6	13	SS-B5	337077	4182	37	124	PS4	337466	60
6	13	SS-B5	337078	3394	37	124	PS4	337467	50
6	13	SS-B5	337079	3000	37	124	PS4	337468	41
6	13	SS-B5	337080	2501	37	124	PS4	337469	30
6	13	SS-B5	337081	2008	37	124	PS4	337470	19
6	13	SS-B5	337082	1506	37	124	PS4	337471	10
6	13	SS-B5	337083	1001	37	124	PS4	337472	3
6	13	SS-B5	337084	250	38	124	PS1	337473	91
6	13	SS-B5	337085	100	38	124	PS1	337474	75
6	13	SS-B5	337086	80	38	124	PS1	337475	61
6	13 13	SS-B5	337087	39 20	38 38	124	PS1	337476	51
6		SS-B5	337088	20		124	PS1	337477	40
6	13 14	SS-B5	337089	-	38	124 124	PS1 PS1	337478	29
7	14	SS-B4	337090	3698 3599	38 38	124		337479	20 10
7	14	SS-B4 SS-B4	337091 337092	3450	38	124	PS1 PS1	337480 337481	3
7	14	SS-B4	337092	3299	39	135	BBL3	337481	99
7	14	SS-B4	337093	3151	39	135	BBL3	337482	80
7	14	SS-B4	337094	2601	39	135	BBL3	337483	61
7	14	SS-B4	337095	1999	39	135	BBL3	337485	50
7	14	SS-B4	337097	1401	39	135	BBL3	337486	39
7	14	SS-B4	337098	798	39	135	BBL3	337487	31
7	14	SS-B4	337099	298	39	135	BBL3	337488	20
7	14	SS-B4	337100	250	39	135	BBL3	337489	10
7	14	SS-B4	337101	101	39	135	BBL3	337490	3
7	14	SS-B4	337102	77	39	135	BBL3	337491	3
7	14	SS-B4	337103	55	40	138	BBL2	337492	106
7	14	SS-B4	337104	50	40	138	BBL2	337493	81
7	14	SS-B4	337105	40	40	138	BBL2	337494	61
7	14	SS-B4	337106	31	40	138	BBL2	337495	51
7	14	SS-B4	337107	21	40	138	BBL2	337496	40
7	14	SS-B4	337108	10	40	138	BBL2	337497	31
7	14	SS-B4	337109	3	40	138	BBL2	337498	21
8	18	HL11	337110	4483	40	138	BBL2	337499	10
8	18	HL11	337111	3606	40	138	BBL2	337500	3
8	18	HL11	337112	3401	40	138	BBL2	337501	3
8	18	HL11	337113	3001	41	142	BBL1	337502	56
8	18	HL11	337114	2503	41	142	BBL1	337503	51
8	18	HL11	337115	2003	41	142	BBL1	337504	41
8	18	HL11	337116	1494	41	142	BBL1	337505	31
8	18	HL11	337117	996	41	142	BBL1	337506	20
	10	111.4.4	227440	054	44	142	DDI 4	337507	10
8 8	18	HL11	337118	251 100	41 41	142	BBL1	337307	3

0     10     111     337120     140     42     143     BBCJ     337300     147       8     18     HL11     337122     30     42     143     BBCJ     337510     147       8     18     HL11     337122     30     42     143     BCJ     337517     61       9     19     HL10     337126     3860     42     143     BCJ     337516     30       9     19     HL10     337127     3600     42     143     BCJ     337516     30       9     19     HL10     337128     3449     42     143     BCJ     337517     20       9     19     HL10     33713     2601     43     147     RL1     337520     159       9     19     HL10     337135     300     43     147     RL1     337521     101       9     19     HL10     337135     300     43     147     RL1     3	8	18	HL11	337120	50	41	142	BBL1	337509	3
8     18     HL11     337122     30     42     143     BCCJ     337511     60       8     18     HL11     337123     10     42     143     BCCJ     337513     61       9     19     HL10     337124     4140     42     143     BCCJ     337514     51       9     19     HL10     337127     3600     42     143     BCCJ     337516     30       9     19     HL10     337129     3299     42     143     BCCJ     337519     31       9     19     HL10     337131     2601     43     147     RL1     337521     101       9     19     HL10     337133     1400     43     147     RL1     337524     40       9     19     HL10     337138     80     43     147     RL1     337524     40       9     19     HL10     337140     50     43     147     RL1	-	-								-
8     18     HL11     337122     10     42     143     BCCJ     337512     80       8     18     HL10     337125     4140     42     143     BCCJ     337514     51       9     19     HL10     337126     3860     42     143     BCCJ     337516     30       9     19     HL10     337127     3060     42     143     BCCJ     337516     30       9     19     HL10     337130     3149     42     143     BCCJ     337518     100       9     19     HL10     337132     1909     43     147     RL1     337520     159       9     19     HL10     337133     400     43     147     RL1     337524     49       9     19     HL10     337136     300     43     147     RL1     337526     100       9     19     HL10     337137     101     43     147     RL1	-	-			-		-			
8     18     HL11     337124     3     42     143     BCCJ     337513     61       9     19     HL10     337126     3850     42     143     BCCJ     337514     61       9     19     HL10     337127     3600     42     143     BCCJ     337517     20       9     19     HL10     337129     3299     42     143     BCCJ     337518     10       9     19     HL10     337131     2601     43     147     RL1     337521     101       9     19     HL10     337133     1400     43     147     RL1     337521     69       9     19     HL10     337136     250     43     147     RL1     337524     40       9     19     HL10     337138     80     43     147     RL1     337526     30       9     19     HL10     337146     50     43     147     RL1     3										
9     19     HL10     337125     4140     42     143     BCCJ     337514     61       9     19     HL10     337126     3460     42     143     BCCJ     337516     30       9     19     HL10     337128     3449     42     143     BCCJ     337517     20       9     19     HL10     337130     3149     42     143     BCCJ     337518     10       9     19     HL10     337131     2001     43     147     RL1     337520     159       9     19     HL10     337132     1999     43     147     RL1     337522     79       9     19     HL10     337136     800     43     147     RL1     337526     30       9     19     HL10     337137     101     43     147     RL1     337527     20       9     19     HL10     337142     30     44     152     CSL1										
9     19     HL10     337126     3850     42     143     BCCJ     337516     40       9     19     HL10     337128     3449     42     143     BCCJ     337517     20       9     19     HL10     337128     3249     42     143     BCCJ     337518     10       9     19     HL10     337131     2601     43     147     RL1     337521     159       9     19     HL10     337131     2601     43     147     RL1     337524     191       9     19     HL10     337135     300     43     147     RL1     337524     40       9     19     HL10     337138     800     43     147     RL1     337526     30       9     19     HL10     337140     50     43     147     RL1     337529     3       9     19     HL10     337141     30     44     152     CSL1 <td< td=""><td></td><td>-</td><td></td><td></td><td></td><td></td><td></td><td></td><td></td><td></td></td<>		-								
9     19     HL10     337127     3600     42     143     BCCJ     337516     30       9     19     HL10     337128     3449     42     143     BCCJ     337518     10       9     19     HL10     337130     3149     42     143     BCCJ     337518     10       9     19     HL10     337131     2001     43     147     RL1     337522     79       9     19     HL10     337134     800     43     147     RL1     337523     59       9     19     HL10     337135     300     43     147     RL1     337528     30       9     19     HL10     337137     101     43     147     RL1     337528     30       9     19     HL10     337140     50     43     147     RL1     337532     50       9     19     HL10     337142     30     44     152     CSL1     3										
9     19     HL 10     337128     3299     42     143     BCCJ     337518     10       9     19     HL 10     337131     2601     42     143     BCCJ     337518     10       9     19     HL 10     337131     2601     43     147     RL 1     337521     159       9     19     HL 10     337133     1400     43     147     RL 1     337521     101       9     19     HL 10     337135     300     43     147     RL 1     337524     49       9     19     HL 10     337136     250     43     147     RL 1     337524     40       9     19     HL 10     337138     80     43     147     RL 1     337526     33       9     19     HL 10     337143     30     44     152     CSL 1     337530     73       9     19     HL 10     337143     20     44     152     CSL 1 </td <td></td>										
9     19     HL10     337129     329     42     143     BCCJ     337518     3       9     19     HL10     337130     3149     42     143     BCCJ     337518     53       9     19     HL10     337131     2001     43     147     RL1     337520     159       9     19     HL10     337131     1000     43     147     RL1     337525     59       9     19     HL10     337135     300     43     147     RL1     337525     40       9     19     HL10     337137     101     43     147     RL1     337527     20       9     19     HL10     337139     59     43     147     RL1     337527     20       9     19     HL10     337142     20     44     152     CSL1     337530     73       9     19     HL10     337142     20     44     152     CSL1     337	-									
9     19     HL10     337130     3149     42     143     BCCJ     337519     3       9     19     HL10     337131     2601     43     147     RL1     337521     101       9     19     HL10     337133     1400     43     147     RL1     337524     101       9     19     HL10     337135     300     43     147     RL1     337524     49       9     19     HL10     337136     250     43     147     RL1     337526     40       9     19     HL10     337138     80     43     147     RL1     337526     30       9     19     HL10     337141     30     44     152     CSL1     337531     60       9     19     HL10     337142     30     44     152     CSL1     337534     31753       9     19     HL10     337143     344     152     CSL1     337535	9	19	HL10	337128	3449	42	143	BCCJ	337517	20
9     19     HL10     337131     2601     43     147     RL1     337520     159       9     19     HL10     337132     1999     43     147     RL1     337521     101       9     19     HL10     337133     1400     43     147     RL1     337524     49       9     19     HL10     337136     250     43     147     RL1     337525     40       9     19     HL10     337137     101     43     147     RL1     337526     30       9     19     HL10     337138     80     43     147     RL1     337528     30       9     19     HL10     337141     39     44     152     CSL1     337533     60       9     19     HL10     337142     20     44     152     CSL1     337533     40       9     19     HL10     337144     391     44     152     CSL1     33	9	19	HL10	337129	3299	42	143	BCCJ	337518	10
$ \begin{array}{c c c c c c c c c c c c c c c c c c c $	9	19	HL10	337130	3149	42	143	BCCJ	337519	3
9     19     HL10     337133     1400     43     147     RL1     337522     79       9     19     HL10     337134     800     43     147     RL1     337524     49       9     19     HL10     337136     250     43     147     RL1     337526     40       9     19     HL10     337136     250     43     147     RL1     337526     30       9     19     HL10     337138     80     43     147     RL1     337526     30       9     19     HL10     337140     50     43     147     RL1     337528     30       9     19     HL10     337143     20     44     152     CSL1     337531     60       9     19     HL10     337147     3944     152     CSL1     337534     31       10     23     HL9     337147     3944     152     CSL1     337537     2	9	19	HL10	337131	2601	43	147	RL1	337520	159
9     19     HL10     337133     1400     43     147     RL1     337523     59       9     19     HL10     337134     800     43     147     RL1     337523     59       9     19     HL10     337136     250     43     147     RL1     337524     49       9     19     HL10     337136     250     43     147     RL1     337526     30       9     19     HL10     337138     80     43     147     RL1     337527     20       9     19     HL10     337141     50     43     147     RL1     337528     3       9     19     HL10     337143     20     44     152     CSL1     337533     40       9     19     HL10     337145     3     44     152     CSL1     33753     21       10     23     HL9     337147     3914     44     152     CSL1     33753 <td>9</td> <td>19</td> <td>HL10</td> <td>337132</td> <td>1999</td> <td>43</td> <td>147</td> <td>RL1</td> <td>337521</td> <td>101</td>	9	19	HL10	337132	1999	43	147	RL1	337521	101
9     19     HL10     337134     800     43     147     RL1     337523     59       9     19     HL10     337135     300     43     147     RL1     337524     49       9     19     HL10     337136     250     43     147     RL1     337526     40       9     19     HL10     337137     101     43     147     RL1     337526     30       9     19     HL10     337143     80     43     147     RL1     337528     10       9     19     HL10     337141     39     44     152     CSL1     337530     73       9     19     HL10     337142     30     44     152     CSL1     337533     40       9     19     HL10     337144     10     44     152     CSL1     337536     11       10     23     HL9     337147     3999     44     152     CSL1     337537	9	19		337133	1400	43	147	RL1		79
9     19     HL10     337135     300     43     147     RL1     337524     49       9     19     HL10     337136     250     43     147     RL1     337525     40       9     19     HL10     337137     101     43     147     RL1     337527     20       9     19     HL10     337140     50     43     147     RL1     337528     10       9     19     HL10     337140     50     43     147     RL1     337528     10       9     19     HL10     337141     39     44     152     CSL1     33753     60       9     19     HL10     337142     30     44     152     CSL1     33753     40       23     HL9     337146     3915     44     152     CSL1     33753     21       10     23     HL9     337147     3599     44     152     CSL1     337535     21 </td <td>9</td> <td>19</td> <td>HL10</td> <td></td> <td>800</td> <td>43</td> <td>147</td> <td>RL1</td> <td></td> <td>59</td>	9	19	HL10		800	43	147	RL1		59
9     19     HL10     337136     250     43     147     RL1     337525     40       9     19     HL10     337137     101     43     147     RL1     337526     30       9     19     HL10     337138     80     43     147     RL1     337526     30       9     19     HL10     337140     50     43     147     RL1     337528     10       9     19     HL10     337140     50     43     147     RL1     337529     3       9     19     HL10     337142     30     44     152     CSL1     337531     60       9     19     HL10     337146     341     152     CSL1     337532     21       10     23     HL9     337147     3599     44     152     CSL1     337536     21       10     23     HL9     337151     2600     45     156     CSL3     337549     31	-	-								
9     19     HL10     337137     101     43     147     RL1     337526     30       9     19     HL10     337138     80     43     147     RL1     337527     20       9     19     HL10     337140     50     43     147     RL1     337523     3       9     19     HL10     337141     39     44     152     CSL1     337530     73       9     19     HL10     337142     30     44     152     CSL1     337532     50       9     19     HL10     337144     10     44     152     CSL1     337535     21       10     23     HL9     337146     3451     44     152     CSL1     337538     21       10     23     HL9     337148     3451     44     152     CSL1     337538     21       10     23     HL9     337151     2600     45     156     CSL3     3375										
9     19     HL10     337138     80     43     147     RL1     337527     20       9     19     HL10     337140     50     43     147     RL1     337528     10       9     19     HL10     337141     39     44     152     CSL1     337530     73       9     19     HL10     337143     20     44     152     CSL1     337533     40       9     19     HL10     337143     20     44     152     CSL1     337533     40       9     19     HL10     337144     10     44     152     CSL1     337535     21       10     23     HL9     337147     3599     44     152     CSL1     337536     11       10     23     HL9     337148     3451     1452     CSL1     337539     33       10     23     HL9     337151     2000     45     156     CSL3     337543 <t< td=""><td></td><td></td><td></td><td></td><td></td><td></td><td></td><td></td><td></td><td></td></t<>										
$\begin{array}{c c c c c c c c c c c c c c c c c c c $										
9     19     HL10     337140     50     43     147     RL1     337529     3       9     19     HL10     337141     39     44     152     CSL1     337531     60       9     19     HL10     337142     30     44     152     CSL1     337532     50       9     19     HL10     337143     20     44     152     CSL1     337532     40       9     19     HL10     337145     3     44     152     CSL1     337534     31       10     23     HL9     337146     3915     44     152     CSL1     337537     2       10     23     HL9     337149     3300     44     152     CSL1     337537     2       10     23     HL9     337151     2000     45     156     CSL3     337540     151       10     23     HL9     337153     1400     45     156     CSL3     337	-									
$\begin{array}{c c c c c c c c c c c c c c c c c c c $										
9     19     HL10     337142     30     44     152     CSL1     337531     60       9     19     HL10     337143     20     44     152     CSL1     337533     40       9     19     HL10     337145     3     44     152     CSL1     337533     40       10     23     HL9     337146     3915     44     152     CSL1     337536     11       10     23     HL9     337147     3599     44     152     CSL1     337536     11       10     23     HL9     337148     3451     44     152     CSL1     337537     2       10     23     HL9     337150     3148     45     156     CSL3     337540     151       10     23     HL9     337152     2000     45     156     CSL3     337542     80       10     23     HL9     337155     300     45     156     CSL3     <			-							
$\begin{array}{c c c c c c c c c c c c c c c c c c c $										
9     19     HL10     337144     10     44     152     CSL1     337533     40       9     19     HL9     337145     3     44     152     CSL1     337535     21       10     23     HL9     337146     3915     44     152     CSL1     337535     21       10     23     HL9     337147     3599     44     152     CSL1     337537     2       10     23     HL9     337149     3300     44     152     CSL1     337539     334       10     23     HL9     337150     3148     45     156     CSL3     337540     151       10     23     HL9     337152     2000     45     156     CSL3     337541     99       10     23     HL9     337152     2000     45     156     CSL3     337544     60       10     23     HL9     337156     249     45     156     CSL3	-	-								
9     19     HL10     337145     3     44     152     CSL1     337534     31       10     23     HL9     337146     3915     44     152     CSL1     337535     21       10     23     HL9     337147     3599     44     152     CSL1     337537     2       10     23     HL9     337148     3451     44     152     CSL1     337538     2       10     23     HL9     337150     3148     45     156     CSL3     337540     151       10     23     HL9     337151     2000     45     156     CSL3     337542     80       10     23     HL9     337156     300     45     156     CSL3     337544     60       10     23     HL9     337157     99     45     156     CSL3     337547     20       10     23     HL9     337160     52     45     156     CSL3 <t< td=""><td></td><td>-</td><td></td><td></td><td>20</td><td></td><td></td><td></td><td></td><td></td></t<>		-			20					
$\begin{array}{c ccccccccccccccccccccccccccccccccccc$	9	19	HL10	337144	10	44	152	CSL1	337533	40
$\begin{array}{c ccccccccccccccccccccccccccccccccccc$	9	19	HL10	337145	3	44	152	CSL1	337534	31
$\begin{array}{c ccccccccccccccccccccccccccccccccccc$	10	23	HL9	337146	3915	44	152	CSL1	337535	21
$\begin{array}{c ccccccccccccccccccccccccccccccccccc$	10	23	HL9	337147	3599	44	152	CSL1	337536	11
10     23     HL9     337149     3300     44     152     CSL1     337538     2       10     23     HL9     337150     3148     45     156     CSL3     337539     334       10     23     HL9     337151     2600     45     156     CSL3     337540     151       10     23     HL9     337152     2000     45     156     CSL3     337542     80       10     23     HL9     337155     300     45     156     CSL3     337544     50       10     23     HL9     337156     249     45     156     CSL3     337546     31       10     23     HL9     337158     78     45     156     CSL3     337549     3       10     23     HL9     337160     52     45     156     CSL3     337550     3       10     23     HL9     337161     42     45     156     CSL3 <t< td=""><td>10</td><td>23</td><td>HL9</td><td>337148</td><td>3451</td><td>44</td><td>152</td><td></td><td></td><td>2</td></t<>	10	23	HL9	337148	3451	44	152			2
10     23     HL9     337150     3148     45     156     CSL3     337539     334       10     23     HL9     337151     2600     45     156     CSL3     337540     151       10     23     HL9     337152     2000     45     156     CSL3     337542     80       10     23     HL9     337155     300     45     156     CSL3     337542     80       10     23     HL9     337156     249     45     156     CSL3     337546     31       10     23     HL9     337157     99     45     156     CSL3     337546     31       10     23     HL9     337169     61     45     156     CSL3     337547     20       10     23     HL9     337160     52     45     156     CSL3     337549     3       10     23     HL9     337163     21     47     164     DRIFTE										
$\begin{array}{c ccccccccccccccccccccccccccccccccccc$										
10     23     HL9     337152     2000     45     156     CSL3     337541     99       10     23     HL9     337153     1400     45     156     CSL3     337542     80       10     23     HL9     337154     800     45     156     CSL3     337544     50       10     23     HL9     337156     249     45     156     CSL3     337544     50       10     23     HL9     337157     99     45     156     CSL3     337546     31       10     23     HL9     337158     78     45     156     CSL3     337547     20       10     23     HL9     337161     42     45     156     CSL3     337549     3       10     23     HL9     337162     30     46     159     DRIFTE     999999     NO     BOTT       10     23     HL9     337163     21     47     164										
10     23     HL9     337153     1400     45     156     CSL3     337542     80       10     23     HL9     337154     800     45     156     CSL3     337543     61       10     23     HL9     337155     300     45     156     CSL3     337545     40       10     23     HL9     337157     99     45     156     CSL3     337546     31       10     23     HL9     337158     78     45     156     CSL3     337547     20       10     23     HL9     337160     52     45     156     CSL3     337549     3       10     23     HL9     337161     42     45     156     CSL3     337550     3       10     23     HL9     337162     30     46     159     DRIFTE     99999     NO       BOTT										
10     23     HL9     337154     800     45     156     CSL3     337543     61       10     23     HL9     337155     300     45     156     CSL3     337544     50       10     23     HL9     337157     99     45     156     CSL3     337546     31       10     23     HL9     337158     78     45     156     CSL3     337547     20       10     23     HL9     337159     61     45     156     CSL3     337548     10       10     23     HL9     337160     52     45     156     CSL3     337549     3       10     23     HL9     337161     42     45     156     CSL3     337549     3       10     23     HL9     337162     30     46     159     DRIFTE     999999     NO       BOTT     LES     1     7     164     DRIFTE     999999     NO     BOT										
10     23     HL9     337155     300     45     156     CSL3     337544     50       10     23     HL9     337156     249     45     156     CSL3     337545     40       10     23     HL9     337157     99     45     156     CSL3     337546     31       10     23     HL9     337158     78     45     156     CSL3     337548     10       10     23     HL9     337160     52     45     156     CSL3     337549     3       10     23     HL9     337161     42     45     156     CSL3     337550     3       10     23     HL9     337162     30     46     159     DRIFTE     999999     NO       80TT		-								
10     23     HL9     337156     249     45     156     CSL3     337545     40       10     23     HL9     337157     99     45     156     CSL3     337546     31       10     23     HL9     337158     78     45     156     CSL3     337547     20       10     23     HL9     337159     61     45     156     CSL3     337549     3       10     23     HL9     337160     52     45     156     CSL3     337550     3       10     23     HL9     337162     30     46     159     DRIFTE     999999     NO       BOTT         R 2     BOTT     LES       10     23     HL9     337163     21     47     164     DRIFTE     999999     NO       10     23     HL9     337165     3     48     170     CSL6     337552     263										
10     23     HL9     337157     99     45     156     CSL3     337546     31       10     23     HL9     337158     78     45     156     CSL3     337547     20       10     23     HL9     337159     61     45     156     CSL3     337548     10       10     23     HL9     337160     52     45     156     CSL3     337549     3       10     23     HL9     337161     42     45     156     CSL3     337550     3       10     23     HL9     337162     30     46     159     DRIFTE     999999     NO       BOTT          BOTT     LES       10     23     HL9     337163     21     47     164     DRIFTE     999999     NO       10     23     HL9     337165     3     48     170     CSL6     337553     201  <										
10     23     HL9     337158     78     45     156     CSL3     337547     20       10     23     HL9     337159     61     45     156     CSL3     337548     10       10     23     HL9     337160     52     45     156     CSL3     337549     3       10     23     HL9     337161     42     45     156     CSL3     337550     3       10     23     HL9     337162     30     46     159     DRIFTE     999999     NO       BOTT     LES     164     DRIFTE     999999     NO     BOTT     LES       10     23     HL9     337163     21     47     164     DRIFTE     999999     NO       10     23     HL9     337165     3     48     170     CSL6     337553     201       11     25     HL8     337167     3149     48     170     CSL6     337556     80 <td>-</td> <td></td> <td></td> <td></td> <td></td> <td></td> <td></td> <td></td> <td></td> <td></td>	-									
10     23     HL9     337159     61     45     156     CSL3     337548     10       10     23     HL9     337160     52     45     156     CSL3     337549     3       10     23     HL9     337161     42     45     156     CSL3     337549     3       10     23     HL9     337162     30     46     159     DRIFTE R 1     999999     NO BOTT LES       10     23     HL9     337163     21     47     164     DRIFTE R 2     999999     NO BOTT LES       10     23     HL9     337165     3     48     170     CSL6     337553     201       11     25     HL8     337166     3422     48     170     CSL6     337556     80       11     25     HL8     337167     3149     48     170     CSL6     337557     60       11     25     HL8     337170     1401     48     170					99		156			31
10     23     HL9     337160     52     45     156     CSL3     337549     3       10     23     HL9     337161     42     45     156     CSL3     337550     3       10     23     HL9     337162     30     46     159     DRIFTE     999999     NO       10     23     HL9     337163     21     47     164     DRIFTE     999999     NO       10     23     HL9     337163     21     47     164     DRIFTE     999999     NO       10     23     HL9     337165     3     48     170     CSL6     337552     263       10     23     HL9     337166     3422     48     170     CSL6     337554     148       11     25     HL8     337167     3149     48     170     CSL6     337555     99       11     25     HL8     337170     1401     48     170     CSL6	10	23	HL9	337158	78	45	156	CSL3	337547	20
10     23     HL9     337161     42     45     156     CSL3     337550     3       10     23     HL9     337162     30     46     159     DRIFTE R 1     999999     NO BOTT LES       10     23     HL9     337163     21     47     164     DRIFTE R 2     999999     NO BOTT LES       10     23     HL9     337163     21     47     164     DRIFTE R 2     999999     NO BOTT LES       10     23     HL9     337165     3     48     170     CSL6     337552     263       11     25     HL8     337166     3422     48     170     CSL6     337554     148       11     25     HL8     337167     3149     48     170     CSL6     337557     60       11     25     HL8     337170     1401     48     170     CSL6     337559     40       11     25     HL8     337171     800     48 <t< td=""><td>10</td><td>23</td><td>HL9</td><td>337159</td><td>61</td><td>45</td><td>156</td><td>CSL3</td><td>337548</td><td>10</td></t<>	10	23	HL9	337159	61	45	156	CSL3	337548	10
10     23     HL9     337162     30     46     159     DRIFTE R 1     99999     NO BOTT LES       10     23     HL9     337163     21     47     164     DRIFTE R 2     999999     NO BOTT LES       10     23     HL9     337164     9     48     170     CSL6     337552     263       10     23     HL9     337165     3     48     170     CSL6     337553     201       11     25     HL8     337166     3422     48     170     CSL6     337554     148       11     25     HL8     337169     2001     48     170     CSL6     337556     80       11     25     HL8     337169     2001     48     170     CSL6     337557     60       11     25     HL8     337170     1401     48     170     CSL6     337559     40       11     25     HL8     337171     800     48     170	10	23	HL9	337160	52	45	156	CSL3	337549	3
10     23     HL9     337162     30     46     159     DRIFTE R 1     99999     NO BOTT LES       10     23     HL9     337163     21     47     164     DRIFTE R 2     999999     NO BOTT LES       10     23     HL9     337164     9     48     170     CSL6     337552     263       10     23     HL9     337165     3     48     170     CSL6     337553     201       11     25     HL8     337166     3422     48     170     CSL6     337554     148       11     25     HL8     337169     2001     48     170     CSL6     337556     80       11     25     HL8     337169     2001     48     170     CSL6     337557     60       11     25     HL8     337170     1401     48     170     CSL6     337559     40       11     25     HL8     337171     800     48     170	10	23	HL9	337161	42	45	156	CSL3		3
Image: https://line     Image: https://line     Image: https://line     R 1     BOTT LES       10     23     HL9     337163     21     47     164     DRIFTE R 2     999999     NO BOTT LES       10     23     HL9     337164     9     48     170     CSL6     337552     263       10     23     HL9     337165     3     48     170     CSL6     337553     201       11     25     HL8     337166     3422     48     170     CSL6     337555     99       11     25     HL8     337167     3149     48     170     CSL6     337556     80       11     25     HL8     337169     2001     48     170     CSL6     337556     80       11     25     HL8     337170     1401     48     170     CSL6     337559     40       11     25     HL8     337171     800     48     170     CSL6     337560     29 <	10	23	HL9		30	46	159	DRIFTE		NO
Image: constraint of the system of						-				-
Image: Non-State information of the information										
Image: Constraint of the system     Image: Constend of the system     Image: Constend	10	23	HL9	337163	21	47	164	DRIFTE	999999	NO
10     23     HL9     337164     9     48     170     CSL6     337552     263       10     23     HL9     337165     3     48     170     CSL6     337553     201       11     25     HL8     337166     3422     48     170     CSL6     337554     148       11     25     HL8     337167     3149     48     170     CSL6     337556     80       11     25     HL8     337167     3149     48     170     CSL6     337556     80       11     25     HL8     337169     2001     48     170     CSL6     337556     80       11     25     HL8     337170     1401     48     170     CSL6     337559     40       11     25     HL8     337172     298     48     170     CSL6     337560     29       11     25     HL8     337173     249     48     170     CSL6								R 2		BOTT
10     23     HL9     337165     3     48     170     CSL6     33753     201       11     25     HL8     337166     3422     48     170     CSL6     337554     148       11     25     HL8     337167     3149     48     170     CSL6     337554     148       11     25     HL8     337167     3149     48     170     CSL6     337556     99       11     25     HL8     337168     2601     48     170     CSL6     337556     80       11     25     HL8     337169     2001     48     170     CSL6     337557     60       11     25     HL8     337170     1401     48     170     CSL6     337559     40       11     25     HL8     337172     298     48     170     CSL6     337560     29       11     25     HL8     337173     249     48     170     CSL6										LES
11     25     HL8     337166     3422     48     170     CSL6     337554     148       11     25     HL8     337167     3149     48     170     CSL6     337555     99       11     25     HL8     337167     3149     48     170     CSL6     337556     80       11     25     HL8     337168     2601     48     170     CSL6     337556     80       11     25     HL8     337169     2001     48     170     CSL6     337557     60       11     25     HL8     337170     1401     48     170     CSL6     337559     40       11     25     HL8     337172     298     48     170     CSL6     337560     29       11     25     HL8     337173     249     48     170     CSL6     337561     21       11     25     HL8     337175     80     48     170     CSL6	10	23	HL9	337164	9	48	170	CSL6	337552	263
11     25     HL8     337167     3149     48     170     CSL6     337555     99       11     25     HL8     337168     2601     48     170     CSL6     337556     80       11     25     HL8     337169     2001     48     170     CSL6     337557     60       11     25     HL8     337170     1401     48     170     CSL6     337558     49       11     25     HL8     337170     1401     48     170     CSL6     337559     40       11     25     HL8     337172     298     48     170     CSL6     337560     29       11     25     HL8     337173     249     48     170     CSL6     337561     21       11     25     HL8     337174     99     48     170     CSL6     337562     11       11     25     HL8     337175     80     48     170     CSL6	10	23	HL9	337165	3	48	170	CSL6	337553	201
11     25     HL8     337167     3149     48     170     CSL6     337555     99       11     25     HL8     337168     2601     48     170     CSL6     337556     80       11     25     HL8     337169     2001     48     170     CSL6     337557     60       11     25     HL8     337170     1401     48     170     CSL6     337558     49       11     25     HL8     337170     1401     48     170     CSL6     337559     40       11     25     HL8     337172     298     48     170     CSL6     337560     29       11     25     HL8     337173     249     48     170     CSL6     337561     21       11     25     HL8     337174     99     48     170     CSL6     337562     11       11     25     HL8     337175     80     48     170     CSL6	11	25	HL8	337166	3422	48	170	CSL6	337554	148
11     25     HL8     337168     2601     48     170     CSL6     337556     80       11     25     HL8     337169     2001     48     170     CSL6     337557     60       11     25     HL8     337170     1401     48     170     CSL6     337558     49       11     25     HL8     337170     1401     48     170     CSL6     337559     40       11     25     HL8     337172     298     48     170     CSL6     337560     29       11     25     HL8     337173     249     48     170     CSL6     337561     21       11     25     HL8     337173     249     48     170     CSL6     337562     11       11     25     HL8     337175     80     48     170     CSL6     337563     2       11     25     HL8     337176     60     48     170     CSL6     <	-	25			3149		170		337555	99
11     25     HL8     337169     2001     48     170     CSL6     337557     60       11     25     HL8     337170     1401     48     170     CSL6     337557     60       11     25     HL8     337170     1401     48     170     CSL6     337558     49       11     25     HL8     337171     800     48     170     CSL6     337559     40       11     25     HL8     337172     298     48     170     CSL6     337560     29       11     25     HL8     337173     249     48     170     CSL6     337561     21       11     25     HL8     337174     99     48     170     CSL6     337562     11       11     25     HL8     337175     80     48     170     CSL6     337563     2       11     25     HL8     337176     60     48     170     CSL6 <td< td=""><td></td><td></td><td></td><td></td><td></td><td></td><td></td><td></td><td></td><td></td></td<>										
11     25     HL8     337170     1401     48     170     CSL6     337558     49       11     25     HL8     337171     800     48     170     CSL6     337559     40       11     25     HL8     337172     298     48     170     CSL6     337560     29       11     25     HL8     337173     249     48     170     CSL6     337561     21       11     25     HL8     337173     249     48     170     CSL6     337561     21       11     25     HL8     337174     99     48     170     CSL6     337562     11       11     25     HL8     337175     80     48     170     CSL6     337563     2       11     25     HL8     337176     60     48     170     CSL6     337564     2       11     25     HL8     337177     49     49     173     CSL5     337	-									
11     25     HL8     337171     800     48     170     CSL6     337559     40       11     25     HL8     337172     298     48     170     CSL6     337560     29       11     25     HL8     337173     249     48     170     CSL6     337561     21       11     25     HL8     337174     99     48     170     CSL6     337562     11       11     25     HL8     337175     80     48     170     CSL6     337563     2       11     25     HL8     337176     60     48     170     CSL6     337564     2       11     25     HL8     337177     49     49     173     CSL5     337565     469										
11     25     HL8     337172     298     48     170     CSL6     337560     29       11     25     HL8     337173     249     48     170     CSL6     337561     21       11     25     HL8     337174     99     48     170     CSL6     337562     11       11     25     HL8     337175     80     48     170     CSL6     337563     2       11     25     HL8     337176     60     48     170     CSL6     337564     2       11     25     HL8     337177     49     49     173     CSL5     337565     469										
11     25     HL8     337173     249     48     170     CSL6     337561     21       11     25     HL8     337174     99     48     170     CSL6     337562     11       11     25     HL8     337175     80     48     170     CSL6     337563     2       11     25     HL8     337176     60     48     170     CSL6     337564     2       11     25     HL8     337177     49     49     173     CSL5     337565     469										
11     25     HL8     337174     99     48     170     CSL6     337562     11       11     25     HL8     337175     80     48     170     CSL6     337563     2       11     25     HL8     337176     60     48     170     CSL6     337564     2       11     25     HL8     337177     49     49     173     CSL5     337565     469										
11     25     HL8     337175     80     48     170     CSL6     337563     2       11     25     HL8     337176     60     48     170     CSL6     337564     2       11     25     HL8     337177     49     49     173     CSL5     337565     469										
11     25     HL8     337176     60     48     170     CSL6     337564     2       11     25     HL8     337177     49     49     173     CSL5     337565     469										
11     25     HL8     337177     49     49     173     CSL5     337565     469										
11   25   <b>HL8</b>   <b>337178</b>   40   49   173   <b>CSL5</b>   <b>337566</b>   300	-		HL8	337177					337565	469
	11	25	HL8	337178	40	49	173	CSL5	337566	300

11	25	HL8	337179	30	49	173	CSL5	337567	200
11	25	HL8	337180	21	49	173	CSL5	337568	150
11	25	HL8	337181	9	49	173	CSL5	337569	100
11	25	HL8	337182	3	49	173	CSL5	337570	81
12	40	HL2	337183	141	49	173	CSL5	337571	61
12	40	HL2	337184	100	49	173	CSL5	337572	51
12	40	HL2	337185	79	49	173	CSL5	337573	40
12	40	HL2	337186	60	49	173	CSL5	337574	30
12	40	HL2	337187	50	49	173	CSL5	337575	21
12	40	HL2	337188	39	49	173	CSL5	337576	11
12	40	HL2	337189	31	49	173	CSL5	337577	2
12	40	HL2	337190	20	49	173	CSL5	337578	2
12	40	HL2	337191	10	50	179	CSL4	337579	460
12	40	HL2	337192	3	50	179	CSL4	337580	300
13	46	HL1	337193	86	50	179	CSL4	337581	201
13	46	HL1	337194	59	50	179	CSL4	337582	150
13	46	HL1	337195	49	50	179	CSL4	337583	100
13	46	HL1	337196	40	50	179	CSL4	337584	79
13	46	HL1	337197	30	50	179	CSL4	337585	61
13	46	HL1	337198	20	50	179	CSL4	337586	50
13	46	HL1	337199	11	50	179	CSL4	337587	41
13	46	HL1	337200	3	50	179	CSL4	337588	30
13	46	HL1	337201	3	50	179	CSL4	337589	20
14	50	HL2	999999	Rosette	50	179	CSL4	337590	11
				Lost!	= 0				
15	62	BBasin	999999	No	50	179	CSL4	337591	2
16	62	HL2	337202	Bottles	50	170	CSL4	227502	2
16 16	63 63	HL2		133 101	50 51	179 183		337592	 165
16	63	HL2	337203 337204	80	51	183	CSL2 CSL2	337593 337594	151
16	63	HL2	337204	59	51	183	CSL2 CSL2	337595	100
16	63	HL2	337205	59	51	183	CSL2 CSL2	337596	80
16	63	HL2	337200	40	51	183	CSL2	337597	60
16	63	HL2	337208	30	51	183	CSL2	337598	50
16	63	HL2	337209	20	51	183	CSL2	337599	40
16	63	HL2	337210	10	51	183	CSL2	337600	30
16	63	HL2	337211	3	51	183	CSL2	337601	20
16	63	HL2	337212	3	51	183	CSL2	337602	10
17	64	HL3	337213	261	51	183	CSL2	337603	3
17	64	HL3	337214	202	52	185	LL1	337604	3
17	64	HL3	337215	101	52	185	LL1	337605	84
17	64	HL3	337216	81	52	185	LL1	337606	80
17	64	HL3	337217	60	52	185	LL1	337607	60
17	64	HL3	337218	50	52	185	LL1	337608	52
17	64	HL3	337219	40	52	185	LL1	337609	41
17	64	HL3	337220	30	52	185	LL1	337610	30
17	64	HL3	337221	20	52	185	LL1	337611	21
17	64	HL3	337222	11	52	185	LL1	337612	10
17	64	HL3	337223	3	52	185	LL1	337613	2
17	64	HL3	337224	3	52	185	LL1	337614	2
18	65	HL4	337225	73	53	190	LL2	337615	112
18	65	HL4	337226	61	53	190	LL2	337616	100
18	65	HL4	337227	50	53	190	LL2	337617	80
18	65	HL4	337228	41	53	190	LL2	337618	61
18	65	HL4	337229	30	53	190	LL2	337619	50
18	65	HL4	337230	20	53	190	LL2	337620	41
18	65	HL4	337231	11	53	190	LL2	337621	30
18	65	HL4	337232	3	53	190	LL2	337622	20
18	65	HL4	337233	3	53	190	LL2	337623	11
19	69	HL5	337234	94	53	190	LL2	337624	3
19	69	HL5	337235	80	53	190	LL2	337625	3
19	69	HL5	337236	60	54	193	LL3	337626	108
		•		•	-	•	•	•	

19	69	HL5	337237	50	54	193	LL3	337627	102
19	69	HL5	337238	40	54	193	LL3	337628	81
19	69	HL5	337239	29	54	193	LL3	337629	61
19	69	HL5	337240	19	54	193	LL3	337630	50
19	69	HL5	337241	10	54	193	LL3	337631	41
19	69	HL5	337242	3	54	193	LL3	337632	30
19	69	HL5	337243	3	54	193	LL3	337633	20
20	72	HL5A	337244	531	54	193	LL3	337634	11
20	72	HL5A	337245	250	54	193	LL3	337635	3
20	72	HL5A	337246	101	55	196	LL4	337636	99
20	72	HL5A	337247	81	55	196	LL4	337637	81
20	72	HL5A	337248	60	55	196	LL4	337638	60
20	72	HL5A	337249	50	55	196	LL4	337639	50
20	72	HL5A	337250	40	55	196	LL4	337640	40
20	72	HL5A	337251	30	55	196	LL4	337641	30
20	72	HL5A	337252	19	55	196	LL4	337642	21
20	72	HL5A	337253	10	55	196	LL4	337643	10
20	72	HL5A	337254	3	55	196	LL4	337644	3
20	72	HL5A	337255	3	55	196	LL4	337645	3
21	79	HL6	337256	1017	56	199	LL5	337646	228
21	79	HL6	337257	501	56	199	LL5	337647	201
21	79	HL6	337258	255	56	199	LL5	337648	150
21	79	HL6	337259	99	56	199	LL5	337649	101
21	79	HL6	337260	79	56	199	LL5	337650	80
21	79	HL6	337261	60	56	199	LL5	337651	61
21	79	HL6	337262	50	56	199	LL5	337652	50
21	79	HL6	337263	41	56	199	LL5	337653	39
21	79	HL6	337264	31	56	199	LL5	337654	31
21	79	HL6	337265	21	56	199	LL5	337655	20
21	79	HL6	337266	10	56	199	LL5	337656	10
21	79	HL6	337267	3	56	199	LL5	337657	2
21	79	HL6	337268	3	56	199	LL5	337658	2
22	82	HL7	337269	2773	57	203	LL6	337659	57
22	82 82	HL7	337270	2000	57	203	LL6	337660	50 42
22 22	82	HL7 HL7	337271	1500	57 57	203 203	LL6 LL6	337661	
22	82	HL7	337272 337273	1001 751	57	203		337662 337663	30 20
22	82		337273	499	57	203	LL6 LL6	337664	9
22	82	HL7	337274	250	57	203	LL6	337665	2
22	82	HL7	337276	102	57	203	LL6	337666	3
22	82	HL7	337277	80	58	205	LL9	337667	3777
22	82	HL7	337278	59	58	205	LL9	337668	3000
22	82	HL7	337279	50	58	205	LL9	337669	2000
22	82	HL7	337280	40	58	205	LL9	337670	1500
22	82	HL7	337281	30	58	205	LL9	337671	1000
22	82	HL7	337282	20	58	205	LL9	337672	501
22	82	HL7	337283	11	58	205	LL9	337673	252
22	82	HL7	337284	3	58	205	LL9	337674	100
23	83	RL6	337285	3	58	205	LL9	337675	80
23	83	RL6	337286	1879	58	205	LL9	337676	61
23	83	RL6	337287	1502	58	205	LL9	337677	50
23	83	RL6	337288	1000	58	205	LL9	337678	40
23	83	RL6	337289	501	58	205	LL9	337679	30
23	83	RL6	337290	256	58	205	LL9	337680	20
23	83	RL6	337291	99	58	205	LL9	337681	11
23	83	RL6	337292	80	58	205	LL9	337682	3
23	83	RL6	337293	60	59	214	LL7	337683	653
23	83	RL6	337294	50	59	214	LL7	337684	501
23	83	RL6	337295	40	59	214	LL7	337685	249
23	83	RL6	337296	30	59	214	LL7	337686	101
23	83	RL6	337297	20	59	214	LL7	337687	81
23	83	RL6	337298	10	59	214	LL7	337688	59

24	88	RL5	337299	3	59	214	LL7	337689	50
24	88	RL5	337300	940	59	214	LL7	337690	41
24	88	RL5	337301	500	59	214	LL7	337691	30
24	88	RL5	337302	251	59	214	LL7	337692	20
24	88	RL5	337303	100	59	214	LL7	337693	10
24	88	RL5	337304	79	59	214	LL7	337694	3
24	88	RL5	337305	61	59	214	LL7	337695	3
24	88	RL5	337306	50	60	217	LL8	337696	2894
24	88	RL5	337307	41	60	217	LL8	337697	2001
24	88	RL5	337308	31	60	217	LL8	337698	1501
24	88	RL5	337309	19	60	217	LL8	337699	1000
24	88	RL5	337310	10	60	217	LL8	337700	500
24	88	RL5	337311	3	60	217	LL8	337701	251
25	89	BBL7	337312	1849	60	217	LL8	337702	101
25	89	BBL7	337313	1502	60	217	LL8	337703	80
25	89	BBL7	337314	1000	60	217	LL8	337704	61
25	89	BBL7	337315	502	60	217	LL8	337705	51
25	89	BBL7	337316	250	60	217	LL8	337706	40
25	89	BBL7	337317	101	60	217	LL8	337707	31
25	89	BBL7	337318	80	60	217	LL8	337708	21
25	89	BBL7	337319	61	60	217	LL8	337709	11
25	89	BBL7	337320	49	60	217	LL8	337710	3
25	89	BBL7	337321	41	60	217	LL8	337711	3
25	89	BBL7	337322	31	61	220	SG23	337712	925
25	89	BBL7	337323	19	61	220	SG23	337713	501
25	89	BBL7	337324	10	61	220	SG23	337714	250
25	89	BBL7	337325	3	61	220	SG23	337715	101
25	89	BBL7	337326	3	61	220	SG23	337716	79
26	94	BBL6	337327	767	61	220	SG23	337717	60
26	94	BBL6	337328	748	61	220	SG23	337718	50
26	94	BBL6	337329	500	61	220	SG23	337719	39
26	94	BBL6	337330	251	61	220	SG23	337720	30
26	94	BBL6	337331	100	61	220	SG23	337721	21
26	94	BBL6	337332	80	61	220	SG23	337722	11
26	94	BBL6	337333	60	61	220	SG23	337723	3
26	94	BBL6	337334	50	62	223	GULD3	337724	446
26	94	BBL6	337335	40	62	223	GULD3	337725	251
26	94	BBL6	337336	29	62	223	GULD3	337726	150
26	94	BBL6	337337	20	62	223	GULD3	337727	100
26	94	BBL6	337338	9	62	223	GULD3	337728	80
26	94	BBL6	337339	3	62	223	GULD3	337729	59
26	94	BBL6	337340	3	62	223	GULD3	337730	50
27	100	BBL5	337341	191	62	223	GULD3	337731	41
27	100	BBL5	337342	191	62	223	GULD3	337732	30
27	100	BBL5	337343	150	62	223	GULD3	337733	20
27	100	BBL5	337344	101	62	223	GULD3	337734	10
27	100	BBL5	337345	80	62	223	GULD3	337735	3
27	100	BBL5	337346	60	63	226	GULD4	337736	2258
27	100	BBL5	337347	49	63	226	GULD4	337737	2260
27	100	BBL5	337348	40	63	226	GULD4	337738	1500
27	100	BBL5	337349	30	63	226	GULD4	337739	999
27	100	BBL5	337350	20	63	226	GULD4	337740	502
27	100	BBL5	337351	10	63	226	GULD4	337741	250
27	100	BBL5	337352	3	63	226	GULD4	337742	102
28	105	BBL4	337353	3	63	226	GULD4	337743	79
28	105	BBL4	337354	96	63	226	GULD4	337744	59
28	105	BBL4	337355	80	63	226	GULD4	337745	49
28	105	BBL4	337356	60	63	226	GULD4	337746	40
28	105	BBL4	337357	49	63	226	GULD4	337747	30
28	105	BBL4	337358	40	63	226	GULD4	337748	19
	405		007050	04	~~~	000		227740	
28 28	105 105	BBL4	337359 337360	31	63 63	226 226	GULD4 GULD4	337749	9 2

00	405			10		000			704
28	105	BBL4	337361	10	64	228	SG28	337751	721
28	105	BBL4	337362	2	64	228	SG28	337752	501
28	105	BBL4	337363	2	64	228	SG28	337753	250
29	107	PS2	337364	192	64	228	SG28	337754	99
29	107	PS2	337365	175	64	228	SG28	337755	80
29	107	PS2	337366	150	64	228	SG28	337756	60
29	107	PS2	337367	126	64	228	SG28	337757	50
29	107	PS2	337368	101	64	228	SG28	337758	41
29	107	PS2	337369	76	64	228	SG28	337759	29
29	107	PS2	337370	60	64	228	SG28	337760	20
29	107	PS2	337371	50	64	228	SG28	337761	9
29	107	PS2	337372	40	64	228	SG28	337762	3
29	107	PS2	337373	31	65	229	HL2	337763	151
29	107	PS2	337374	21	65	229	HL2	337764	100
29	107	PS2	337375	11	65	229	HL2	337765	80
29	107	PS2	337376	3	65	229	HL2	337766	61
30	109	PS3	337377	201	65	229	HL2	337767	50
30	109	PS3	337378	175	65	229	HL2	337768	39
30	109	PS3	337379	150	65	229	HL2	337769	32
30	109	PS3	337380	125	65	229	HL2	337770	20
30	109	PS3	337381	100	65	229	HL2	337771	10
30	109	PS3	337382	76	65	229	HL2	337772	3
30	109	PS3	337383	59			•		
30	109	PS3	337384	50					
30	109	PS3	337385	41					
30	109	PS3	337386	31					
30	109	PS3	337387	20					
30	109	PS3	337388	11					
30	109	PS3	337389	3					
		. 50	00.000	Ŭ					

#### Multi-frequency Acoustics HUDSON 2008-037

#### Norman Cochrane

#### **Objective:**

The objective was to acquire simultaneous acoustic backscatter at 12 & 200 kHz affording the potential of delineating the water column presence and concentration of macrozooplankton while using multiple wavelengths to distinguish macrozooplankton backscatter from that of fish.

#### **Equipment:**

Two DataSonics DFT-210 scientific echosounders were used in conjunction with HUDSON's rammounted EDO 323B transducer (12 kHz) and a FURUNO 200-B transducer (200 kHz) hull-deployed by way of the GP lab stand-pipe. A 12-bit custom digitizer logged echosounder data to PC hard drive together with ancillary time and navigation data. This equipment operated autonomously during at-sea portions of the cruise.

#### **Procedure:**

Multifrequency backscatter was logged at a rate of 1 ping/10s. For a portion of the cruise (Files 2 - 11 & 20 - 23) the sounders transmitted at the identical logging rate (1 ping/10s). For the remainder of the cruise (Files 12 - 19) the sounders were transmitted at 1 ping/2s to enable more continuous bathymetric

data input to the Moving Vessel Profiler (MVP), the resultant backscatter data stream being decimated by a factor of 5 for logging again at a 1 ping/10s rate. Acoustic pulse lengths were 2 ms at 12 kHz and 5 ms at 200 kHz. Demodulated echosounder output levels were digitized at 5 kHz/channel to maximum ranges of 818 ms 2-way travel time (about 610 m depth including transducer draft). The extended logged depth range was chosen to maximize information about mesopelagic fish distributions in the Gully and on the Continental Slope. An acoustic noise sample with echosounder transmitters turned-off was collected at the beginning of the cruise with the vessel alongside.

#### **Results:**

Several problems plagued the backscatter collection although a fair quantity of useful data was recovered. The acoustic data logging behaved erratically through the first 2/3 of the cruise, the hardware apparently intermittently dropping a high order data bit during randomly-occurring extended time periods. This same problem adversely affected bathymetric data recovery for the MVP. The intermittent source could not be definitively located, the problem disappearing while the vessel was inport only to recur later at-sea. The PDMA-32 digital interface board was finally replaced for File 20 and subsequent acquisitions. The problem did not recur. An additional problem arose when the acoustic releases and then, inadvertently, not turned back-on for considerable lengths of time afterwards. Finally, a back-up ping trigger battery failed during one of the switched-off periods causing the trigger unit to lose its custom internal programming and preventing the sounders from operating during the Gully MPA portion of the survey. Alternative power for the trigger unit must be arranged if similar equipment configurations and operational procedures are utilized in the future.

Recorded files 7 & 9 contained no acoustic data and were not retained. Acoustically blank sections at the beginning or ends of Files 4, 5, 6, 8 & 10 were also eliminated in the archived data. Short blank sections in the middle of Files 5 & 23 were retained. File 16 contains a time break starting at ping 901 ( $1^{st}$  file ping is #1).

FILE #	TIME (ADT)	LOCATION
1	16:15 Sep. 26 – 16:20 Sep. 26	44 40.90 N 63 36.83 W
		Noise sample alongside at BIO
2	21:58 Sep. 26 – 21:58 Sep. 27	At: 44 40.90 N 63 36.83 W
		Alongside at BIO
3	21:58 Sep. 27 – 21:57 Sep. 28	To: 43 56.28 N 62 49.31 W
		BIO south on Halifax Line to central Emerald Basin (HL3)
4	21:58 Sep. 28 – 15:49 Sep. 29	To: 42 49.51 N 60 46.50 W
		HL3 to deep water east of HL6
5	15:42 Sep. 30 – 21:55 Sep. 30	To: 42 12.58 N 60 18.29 W
		NE of HL8 (limited area)
6	21:56 Sep. 30 – 07:32 Oct. 01	To: 42 35.64 N 60 37.95 W
		NE of HL8 to east of HL7
7	No file	
8	01:34 Oct. 03 – 06:05 Oct. 03	To: 42 30.26 N 61 22.39 W
		Near HL7
9	No file	

10	06:14 Oct. 05 – 21:53 Oct. 05	To: 44 19.41 N 63 25.55 W
		West of HL5 – HL3 – HL1
11	21:55 Oct. 05 – 14:26 Oct. 06	To: 44 40.90 N 63 36.83 W
		Near HL2 – HL2A – BIO
12	20:09 Oct. 06 – 20:10 Oct. 07	To: 44 15.78 N 63 18.81 W
		BIO to HL2
13	20:10 Oct. 07 – 16:34 Oct. 08	To: 44 40.90 N 63 36.83 W
		HL2 south to HL4 then north to BIO
14	16:41 Oct. 08 – 16:41 Oct. 09	To: 42 50.35 N 61 45.68 W
		BIO south on Halifax Line to HL6
15	16:41 Oct. 09 – 16:41 Oct. 10	To: 42 37.10 N 64 05.04 W
		HL6 south to HL7 then west to Roseway Line (RL6) then north to RL5
16	16:41 Oct. 10 – 22:51 Oct. 11	To: 42 18.17 N 65 49.93 W
		RL5 – break – BBL7 north to BBL4 then west to Fundian Channel
17	22:51 Oct. 11 – 22:51 Oct. 12	To: 43 04.26 N 65 28.81 W
		Fundian Channel west to tip Georges Bank – BBL4 – north of BBL2
18	22:52 Oct. 12 – 22:52 Oct. 13	To: 43 52.90 N 64 15.82 W
		North of BBL2 - BBL1 - west then east to RL1 - Shelburne - east
19	22:52 Oct. 13 – 10:17 Oct. 14	To: 44 40.90 N 63 36.83 W
		North of LaHave Basin eastward to HL2 then north to BIO
20	11:45 Oct. 14 – 11:45 Oct. 15	To: 46 06.54 N 59 37.99 W
		BIO - near HL2 - Louisbourg Line (LL1) - eastward around CB
		Island
21	11:45 Oct. 15 – 11:45 Oct. 16	To: 47 26.20 N 59 34.15 W
		E of CB – CSL1 – CSL3 – NW – NE north of CS Line – CSL6 –
		CSL5
22	11:45 Oct. 16 – 11:45 Oct. 17	To: 45 10.13 N 59 10.23 W
		CSL5 west along Cabot Strait Line to CSL2 – LL1 then south to LL4
23	11:45 Oct. 17 – 10:29 Oct. 18	To: 44 11.68 N 57 57.84 W
		Louisbourg L. (LL4) - LL9 then to east of LL7 in Haldimand Canyon

File names: HA0837xx.dat

Data format: Header + 2 ch x 4090 pts/ch @ 5 kHz/ch (special)

#### Carbon dioxide biogeochemistry preliminary report for October 2008 cruise in Scotian Shelf

#### Fei Zhou

Oceanic acidification through the anthropogenic  $CO_2$  due to fossil fuel has become significant and has been a focus recently. The Scotian Shelf is controlled by the North Atlantic Current, the Labrador Current, and the outflow of the Gulf of St. Lawrence. Therefore, a long-term trend in  $CO_2$  in the Scotian Shelf may reflect the trend in a larger spatial scale. During this two-week cruise, we collected water samples from Scotian Shelf for inorganic carbon biogeochemistry research dissolved inorganic carbon (DIC), alkalinity (Alk), and pH measurement. Dissolved oxygen (DO) was measured for the sea surface and bottom. It was also measured at 250 m depth which is considered within the oxygen minimum zone in the subsurface waters. Water samples for <sup>18</sup>O isotope measurement in seawater were collected. Altogether, four transects were sampled. They are HL, BBL, CL, and LL. For HL transect, 8 stations were sampled for all 5 parameters. For BBL transect, 7 stations were sampled for 5 parameters. However, for stations BBL-4, 5, 6, and 7, some layers were skipped for <sup>18</sup>O sample collection. For CL transect, 6 stations were sampled. For LL transect, 7 stations were sampled for all 5 samples; Station LL-3# was only sampled for DO measurement. Besides, there were 3 other stations sampled for DO measurement. They are RL-1#, PS-1# and 4#, respectively.

For summary, there were 294 water samples collected for pH, DIC/Alk measurement. 281 water samples were collected for seawater <sup>18</sup>O measurement. 78 water samples were collected for DO measurement.

Overall, pH value in the inner shelf is much lower than outer shelf stations. When we compare different transects, for inner shelf stations, pH at LL-1# surface water is much higher than HL-1# and BBL-1#. The reason may be that it is more influenced by Gulf of St Lawrence water. For CS transect, surface water at station CS-6# has the lowest pH value. This is due to the significant influence of freshwater from Newfoundland Island and is also consistent with the much lower salinity.

#### Imaging of copepods for lipid analysis – Catherine Johnson

**Objective:** Collect and photograph individual *Calanus finmarchicus* fourth and fifth copepodid stages to estimate lipid content.

**Significance:** Estimates of copepod lipid content and length and associated surface temperatures and chlorophyll concentrations at the stations will be used to parameterize lipid accumulation relationships for use in an individual based model of *C. finmarchicus* population dynamics.

**Methods and Outcome:** Samples were collected with either vertical ring net, BIONESS, or HydroBIOS MultiNet at the stations listed below. Zooplankton were rinsed from the nets and diluted in cold seawater, then kept on ice until they were sorted for imaging. Individual copepods were sorted, transferred into depression slides, and photographed using a Wild M5 microscope equipped with a trinocular head and a Nikon Coolpix 995 digital camera. Estimates of copepod length and lipid content will be made using image analysis software.

Table XX. Number and location of imaged C. finmarchicus

				υ.			Local			
Stn	Event	Gear	Net	Lat	Lon	Date	Time	Depth	CVs	CIVs
HL2	52	BIONESS	2	44.246	63.297	7-Oct-08	19:35	158-100	19	0
HL3	61	BIONESS	2	43.912	62.908	8-Oct-08	10:10	260-200	26	0
HL3	61	BIONESS	4	43.912	62.908	8-Oct-08	10:10	50-0	31	0
HL5	68	ring		43.177	62.096	9-Oct-08	7:40	50-0	31	1
HL5A	75	ring		42.927	61.822	9-Oct-08	12:50	50-0	1	0
RL5	85	HydroBIOS	1	42.620	64.080	10-Oct-08	16:00	400-0	42	0
RL5	85	HydroBIOS	2	42.620	64.080	10-Oct-08	16:00	600-400	23	0
BL6	97	HydroBIOS	1	41.998	65.518	11-Oct-08	12:30	600-400	64	0
BL4	104	ring		42.451	65.424	11-Oct-08	18:30	50-0	49	1
PS4	127	BIONESS	6	42.257	65.868	12-Oct-08	11:15	225-100	32	0
PS4	127	BIONESS	8	42.257	65.868	12-Oct-08	11:15	30-0	30	1
BL3	133	ring		42.762	62.481	12-Oct-08	18:45	50-0	40	1

BC	144	BIONESS	6	42.899	65.998	13-Oct-08	6:30	150-100	33	0
BC	144	BIONESS	8	42.899	65.998	13-Oct-08	6:30	30-0	32	0
RL1	146	BIONESS	2	42.220	65.044	13-Oct-08	12:35	160-115	29	1
RL1	146	BIONESS	4	42.220	65.044	13-Oct-08	12:35	60-0	31	0

#### GENERAL RESULTS FROM 2008 FALL SCOTIAN SHELF SURVEY (FALL AZMP)

#### **Karel Allard**

See 2007 Pelagic Bird Survey summary by Carina Gjerdrum for information on project rationale and survey protocol.

A total of 1835 km of ocean track were surveyed from 28 September – 21 October. In total, I encountered a total of 2474 birds within the survey transect (Table 1).

The most abundant species observed during the trip were the Greater Shearwater (57.5%), Herring Gull (9.1%) and Northern Gannet (7.6%), respectively. During this survey Northern Fulmar accounted for 2.9% of total individual observations. Overall results were similar to those obtained in 2007. Cory's Shearwaters were mostly encountered at or beyond the continental shelf margin. Greater Shearwaters were also relatively abundant in these waters and also in the waters of the Cabot Strait. Dovekies were encountered late in the cruise in the Cabot Strait and in small numbers near the Scotian Gully. Stormpetrels were encountered mostly during the first two weeks of the survey and almost not at all during the final week. Large numbers of Pomarine Jaegers were observed in waters near the Scotian Gully. Both South Polar and Great Skuas were observed during the cruise. Although further analyses of the data are required to confirm the impression, large numbers of juvenile Herring Gulls appeared to be concentrated in this same area.

A number of other birds were observed opportunistically, outside of the survey transect. These include : American Pipit (2), American Redstart (1), Baltimore Oriole (7), Black-and-white Warbler (2), Blackburnian Warbler (2), Black-throated Green Warbler (1), Cedar Waxwing (5), Dark-eyed Junco (3), Downy Woodpecker (1), Hooded Warbler (3), Iceland Gull (1), Lesser Black-backed Gull (1), Magnolia Warbler (1), Manx Shearwater (1), Mourning Dove (2), Northern Flicker (1), Ovenbird (3), Peregrine Falcon (3), Philadelphia Vireo (1), Pine Siskin (70), Purple Finch (1), Razorbill (3), Redbreasted Nuthatch (1), Red-eyed Vireo (1), Sharp-shinned Hawk (1), Snow Bunting (1), Song Sparrow (2), White-crowned Sparrow (3), White-throated Sparrow (5), White-winged Crossbill (3), White-winged Scoter (27), Yellow-breasted Chat (2), Yellow-rumped Warbler (3).

#### ACKNOWLEDGEMENTS

I would like to thank personally DFO and the Canadian Coast Guard for making this survey possible. In particular, I would like to thank DFO scientists and staff and Coast Guard officers and personnel aboard for a truly rewarding and memorable experience.

ProcellariidaeNorthern Fulmar12371Cory's Shearwater1146Greater Shearwater13391422Sooty Shearwater01Audubon's Shearwater03HydrobatidaeLeach's Storm-petrel4153Wilson's Storm-petrel12112SulidaeNorthern Gannet54188AnatidaeCommon Eider40Long-tailed Duck16Surf Scoter40White-winged Scoter10Black Scoter012Unknown duck30ScolopacidaeRed Phalarope1Red-necked Phalarope05Unknown Jaeger42Great Skua02South-polar Skua01Unknown skua20Herring Gull11Black-legged Kittiwake24106Unknown skua20LaridaeDovekie22Great Skua01Unknown skua20Herring Gull11Black-legged Kittiwake24106Unknown auk32OtherPine Siskin10Unknown auk32OtherPine Siskin10Unknown auk32OtherPine Siskin10Unknown auk32OtherPine Siskin10Unknown auk <th>Family</th> <th>Species</th> <th>2007</th> <th>2008</th>	Family	Species	2007	2008
Cory's Shearwater1146Greater Shearwater13391422Sooty Shearwater111Audubon's Shearwater03HydrobatidaeLeach's Storm-petrel4153Unknown Storm-petrel12112SulidaeNorthern Gannet5418AnatidaeCommon Eider40Long-tailed Duck16Surf Scoter40White-winged Scoter10Black Scoter012Unknown duck30ScolopacidaeRed Phalarope1Red-necked Phalarope1710LaridaePomarine Jaeger3Unknown Jaeger42Great Skua02South-polar Skua01Unknown gull32225Great Black-backed Gull11AlcidaeDovekie2222Common Murre30AlcidaeDovekie2222Common Murre302Unknown gull311Black-legged Kittiwake2411Unknown auk320Herring Gull320Unknown gull3914AlcidaeDovekie2222Common Murre301Unknown auk320Unknown auk321Unknown auk32 <t< td=""><td>Procellariidae</td><td>Northorn Fulmar</td><td>100</td><td>71</td></t<>	Procellariidae	Northorn Fulmar	100	71
Greater Shearwater13391422Sooty Shearwater111Audubon's Shearwater0Unidentified shearwater0Wilson's Storm-petrel2Unknown Storm-petrel1212112SulidaeNorthern GannetAnatidaeCommon EiderLong-tailed Duck1Mite-winged Scoter1Unknown duck3ScolopacidaeRed PhalaropeMite-winged Scoter1Unknown duck3ScolopacidaeRed PhalaropeUnknown Jaeger1342Parasitic JaegerUnknown Skua2Great Skua0Unknown Skua2Unknown Skua2Great Skua0Unknown gull32Altantic Puffin24Altantic Puffin24Altantic Puffin24Unknown auk3OtherPie SiskinUnknown auk3OtherPie SiskinTotal number observed within transect18152474	FIUCEIIal IIUae			
Sooty Shearwater111Audubon's Shearwater01Unidentified shearwater03HydrobatidaeLeach's Storm-petrel4153Wilson's Storm-petrel12112SulidaeNorthern Gannet54188AnatidaeCommon Eider40Long-tailed Duck16Surf Scoter10Black Scoter012Unknown duck30ScolopacidaeRed Phalarope1Red-necked Phalarope1342Parasitic Jaeger03Unknown Jaeger42Great Skua02South-polar Skua01Unknown Skua20Herring Gull11Black-legged Kittiwake24106Unknown gull3914AlcidaeDovekie22Common Murre30Laughing Gull11Black-legged Kittiwake24106Unknown auk32225Great Black-backed Gull24106Unknown auk320Herring Gull11Black-legged Kittiwake24106Unknown auk320AlcidaeDovekie2222Common Loon410Double-crested Cormorant77Common Loon332OtherPine		5		
Audubon's Shearwater01Unidentified shearwater03HydrobatidaeLeach's Storm-petrel2Wilson's Storm-petrel12112SulidaeNorthern Gannet54188AnatidaeCommon Eider40Long-talled Duck16Surf Scoter40White-winged Scoter10Black Scoter012Unknown duck30ScolopacidaeRed Phalarope1AuridaePomarine Jaeger13LaridaePomarine Jaeger3Unknown Skua20LaridaeSouth-polar Skua0Unknown skua20Herring Gull322255Great Black-backed Gull2479Laughing Gull11Black-legged Kittiwake24106Unknown gull3914AlcidaeDovekie2222Common Murre32OtherPine Siskin10Double-crested Cormorant77Common Loon4410Double-crested Cormorant77Common Loon32Altantic Puffin3411Unknown auk32OtherPine Siskin10Double-crested Cormorant7Common Loon4Peregrine Falcon3OtherPine Siskin10Double-cr				
Unidentified shearwater03HydrobatidaeLeach's Storm-petrel4153Wilson's Storm-petrel12112SulidaeNorthern Gannet54188AnatidaeCommon Eider40Long-tailed Duck16Surf Scoter40White-winged Scoter10Black Scoter012Unknown duck30ScolopacidaeRed Phalarope1Red-necked Phalarope05Unknown Phalarope1710LaridaePomarine Jaeger1342Parasitic Jaeger03Unknown Skua20Great Skua01Unknown skua20Herring Gull11Black-legged Kittiwake24106Unknown gull3914AlcidaeDovekie2222Common Murre30Attantic Puffin2411Unknown auk32OtherPine Siskin10Double-crested Cormorant77Common Loon44Peregrine Falcon32Osprey11Yellow-breasted Chat1Total number observed within transect18152474				
HydrobatidaeLeach's Storm-petrel4153Wilson's Storm-petrel26Unknown Storm-petrel12SulidaeNorthern Gannet54AnatidaeCommon Eider4Long-tailed Duck1Surf Scoter1Øblack Scoter0Black Scoter0Unknown duck3ScolopacidaeRed Phalarope0Red-necked Phalarope0Unknown Phalarope17Unknown Jaeger4Parasitic Jaeger3Unknown Skua2Great Skua0Unknown skua2Great Black-backed Gull2Herring Gull3Black-legged Kittiwake24Unknown gull39AlcidaeDovekieDovekie22Common Murre3OtherPine SiskinDouble-crested Cormorant7Common Loon4Peregrine Falcon3Osprey1Yellow-breasted Chat1Total number observed within transect18152474				
Wilson's Storm-petrel26Unknown Storm-petrel12112SulidaeNorthern Gannet54188AnatidaeCommon Eider40Long-tailed Duck16Surf Scoter40White-winged Scoter10Black Scoter012Unknown duck30ScolopacidaeRed Phalarope0Red-necked Phalarope05Unknown Phalarope1710LaridaePomarine Jaeger1342Great Skua01Unknown Jaeger42Great Skua01Unknown Skua20Herring Gull32225Great Black-backed Gull2479Laughing Gull11Black-legged Kittiwake24106Unknown gull3914AlcidaeDovekie22Common Murre30AlcidaeDovekie3OtherPine Siskin10Double-crested Cormorant7Common Loon4Peregrine Falcon33Osprey11Yellow-breasted Chat1Total number observed within transect18152474104	Hydrobatidae			
Unknown Storm-petrel12112SulidaeNorthern Gannet54188AnatidaeCommon Elder400Long-tailed Duck16Surf Scoter400White-winged Scoter10Black Scoter012Unknown duck300ScolopacidaeRed Phalarope100Red-necked Phalarope05Unknown Phalarope1710LaridaePomarine Jaeger03Unknown Jaeger422Great Skua02South-polar Skua01Unknown skua200Herring Gull32225Great Black-backed Gull2479Laughing Gull11Black-legged Kittiwake24106Unknown gull3914AlcidaeDovekie2222Common Murre30AlcidaeDovekie30OtherPine Siskin10Double-crested Cormorant77Common Loon474Yellow-breasted Chat11Total number observed within transect18152474	Trydrobatidae	-		
SulidaeNorthern Gannet54188AnatidaeCommon Eider40Long-tailed Duck16Surf Scoter40White-winged Scoter10Black Scoter012Unknown duck30ScolopacidaeRed Phalarope05Unknown Phalarope1710LaridaePomarine Jaeger03Unknown Jaeger42Great Skua01Unknown Skua20Herring Gull11Black-legged Kittiwake24106Unknown gull3914AlcidaeDovekie2222Common Murre32OtherPine Siskin10OtherPine Siskin10Double-crested Cormorant77Common Loon44Peregrine Falcon33Osprey11Yellow-breasted Chat11Yellow-breasted Chat1815247410		-		
AnatidaeCommon Eider40Long-tailed Duck16Surf Scoter40White-winged Scoter10Black Scoter012Unknown duck30ScolopacidaeRed Phalarope10Red-necked Phalarope05Unknown Phalarope1710LaridaePomarine Jaeger1342Parasitic Jaeger03Unknown Jaeger42Great Skua01Unknown Skua20Herring Gull32225Great Black-backed Gull2479Laughing Gull11Black-legged Kittiwake24106Unknown gull3914AlcidaeDovekie2222Common Murre30Atlantic Puffin2411Unknown auk32OtherPine Siskin10Double-crested Cormorant7Common Loon4Peregrine Falcon3Osprey1Yellow-breasted Chat1Total number observed within transect18152474	Sulidae	-		
Long-tailed Duck16Surf Scoter40White-winged Scoter10Black Scoter012Unknown duck30ScolopacidaeRed Phalarope10Red-necked Phalarope05Unknown Phalarope1710LaridaePomarine Jaeger1342Parasitic Jaeger03Unknown Jaeger422Great Skua02South-polar Skua01Unknown Skua20Herring Gull32225Great Black-backed Gull2479Laughing Gull11Black-legged Kittiwake24106Unknown gull3914AlcidaeDovekie2222Common Murre30Atlantic Puffin2411Unknown auk322OtherPine Siskin10Double-crested Cormorant7Common Loon4Peregrine Falcon3Osprey1Yellow-breasted Chat1Yellow-breasted Chat1Total number observed within transect18152474				
Surf Scoter40White-winged Scoter10Black Scoter012Unknown duck30ScolopacidaeRed Phalarope10Red-necked Phalarope05Unknown Phalarope1710LaridaePomarine Jaeger1342Parasitic Jaeger03Unknown Jaeger42Great Skua02South-polar Skua01Unknown Skua20Herring Gull32225Great Black-backed Gull2479Laughing Gull11Black-legged Kittiwake24106Unknown tern02Unknown dult3914AlcidaeDovekie2222Common Murre30Atlantic Puffin2411Unknown auk32OtherPine Siskin10Double-crested Cormorant7Common Loon4Peregrine Falcon3Osprey11Yellow-breasted Chat1Total number observed within transect18152474	Anatidae			
White-winged Scoter10Black Scoter012Unknown duck30ScolopacidaeRed Phalarope10Red-necked Phalarope05Unknown Phalarope1710LaridaePomarine Jaeger1342Parasitic Jaeger03Unknown Jaeger42Great Skua02South-polar Skua01Unknown Skua20Herring Gull32225Great Black-backed Gull2479Laughing Gull11Black-legged Kittiwake24106Unknown tern02Unknown dure30Atlantic Puffin2411Unknown auk32OtherPine Siskin10Double-crested Cormorant7Common Loon4Peregrine Falcon33Osprey11Yellow-breasted Chat1Total number observed within transect18152474				
Black Scoter012Unknown duck30ScolopacidaeRed Phalarope10Red-necked Phalarope05Unknown Phalarope1710LaridaePomarine Jaeger03Parasitic Jaeger03Unknown Jaeger42Great Skua02South-polar Skua01Unknown Skua20Herring Gull32225Great Black-backed Gull2479Laughing Gull11Black-legged Kittiwake24106Unknown gull3914AlcidaeDovekie22OtherPine Siskin10Double-crested Cormorant7Common Loon4Peregrine Falcon3Osprey1Yellow-breasted Chat1Total number observed within transect18152474				
Unknown duck30ScolopacidaeRed Phalarope10Red-necked Phalarope05Unknown Phalarope1710LaridaePomarine Jaeger1342Parasitic Jaeger03Unknown Jaeger42Great Skua02South-polar Skua01Unknown Skua20Herring Gull32225Great Black-backed Gull2479Laughing Gull11Black-legged Kittiwake24106Unknown gull3914AlcidaeDovekie22Common Murre30Atlantic Puffin2411Unknown auk32OtherPine Siskin10Double-crested Cormorant7Common Loon4Peregrine Falcon3Osprey1Yellow-breasted Chat1Total number observed within transect18152474		-		
ScolopacidaeRed Phalarope10Red-necked Phalarope05Unknown Phalarope1710LaridaePomarine Jaeger1342Parasitic Jaeger03Unknown Jaeggr422Great Skua02South-polar Skua01Unknown Skua200Herring Gull322255Great Black-backed Gull2479Laughing Gull11Black-legged Kittiwake24106Unknown tern02Unknown gull3914AlcidaeDovekie2222Common Murre30OtherPine Siskin10Double-crested Cormorant77Common Loon44Peregrine Falcon33Osprey11Yellow-breasted Chat1Total number observed within transect18152474				
Red-necked Phalarope05Unknown Phalarope1710LaridaePomarine Jaeger1342Parasitic Jaeger03Unknown Jaeger42Great Skua02South-polar Skua01Unknown Skua20Great Black-backed Gull24Laughing Gull11Black-legged Kittiwake24106Unknown tern02Unknown gull3914AlcidaeDovekie2222Common Murre30Atlartic Puffin2411Unknown auk32OtherPine Siskin10Double-crested Cormorant7Common Loon4Peregrine Falcon3Osprey1Yellow-breasted Chat1	Scolonacidae			
LaridaeUnknown Phalarope1710LaridaePomarine Jaeger1342Parasitic Jaeger03Unknown Jaeger42Great Skua01Unknown Skua20Herring Gull32225Great Black-backed Gull2479Laughing Gull11Black-legged Kittiwake24106Unknown tern02Unknown gull3914AlcidaeDovekie2222Common Murre30Atlantic Puffin2411Unknown auk32OtherPine Siskin10Double-crested Cormorant7Common Loon4Peregrine Falcon3Osprey1Yellow-breasted Chat1	Scolopacidae	-		
LaridaePomarine Jaeger1342Parasitic Jaeger03Unknown Jaeger42Great Skua02South-polar Skua01Unknown Skua20Herring Gull32225Great Black-backed Gull2479Laughing Gull11Black-legged Kittiwake24106Unknown tern02Dovekie2222Common Murre30Atlantic Puffin2411Unknown auk32OtherPine Siskin10Double-crested Cormorant77Common Loon44Peregrine Falcon33Osprey11Yellow-breasted Chat1		•		
Parasitic Jaeger03Unknown Jaeger42Great Skua02South-polar Skua01Unknown Skua20Herring Gull32225Great Black-backed Gull2479Laughing Gull11Black-legged Kittiwake24106Unknown tern02Dovekie2222Common Murre30Atlantic Puffin2411Unknown auk32OtherPine Siskin10Double-crested Cormorant7Common Loon4Peregrine Falcon33Osprey1Yellow-breasted Chat1	Laridao	-		
Unknown Jaeger42Great Skua02South-polar Skua01Unknown Skua20Herring Gull32225Great Black-backed Gull2479Laughing Gull11Black-legged Kittiwake24106Unknown tern02Unknown gull3914AlcidaeDovekie2222Common Murre30Atlantic Puffin2411Unknown auk32OtherPine Siskin10Double-crested Cormorant7Common Loon4Peregrine Falcon3Osprey1Yellow-breasted Chat1Total number observed within transect18152474	Landae	6		
Great Skua02South-polar Skua01Unknown Skua20Herring Gull32225Great Black-backed Gull2479Laughing Gull11Black-legged Kittiwake24106Unknown tern02Unknown gull3914AlcidaeDovekie2222Common Murre30Atlantic Puffin2411Unknown auk32OtherPine Siskin10Double-crested Cormorant7Common Loon4Peregrine Falcon3Osprey1Yellow-breasted Chat1		-		
South-polar Skua01Unknown Skua20Herring Gull32225Great Black-backed Gull2479Laughing Gull11Black-legged Kittiwake24106Unknown tern02Unknown gull3914AlcidaeDovekie2222Common Murre30Atlantic Puffin2411Unknown auk32OtherPine Siskin10Double-crested Cormorant7Common Loon4Peregrine Falcon3Osprey1Yellow-breasted Chat1		0		
Unknown Skua20Herring Gull32225Great Black-backed Gull2479Laughing Gull11Black-legged Kittiwake24106Unknown tern02Unknown gull3914AlcidaeDovekie2222Common Murre30Atlantic Puffin2411Unknown auk322OtherPine Siskin10Double-crested Cormorant7Common Loon4Peregrine Falcon3Osprey1Yellow-breasted Chat1				
Herring Gull32225Great Black-backed Gull2479Laughing Gull11Black-legged Kittiwake24106Unknown tern02Unknown gull3914AlcidaeDovekie2222Common Murre30Atlantic Puffin2411Unknown auk32OtherPine Siskin10Double-crested Cormorant7Common Loon4Peregrine Falcon3Osprey1Yellow-breasted Chat1Total number observed within transect18152474		-		-
Great Black-backed Gull2479Laughing Gull11Black-legged Kittiwake24106Unknown tern02Unknown gull3914AlcidaeDovekie2222Common Murre30Atlantic Puffin2411Unknown auk32OtherPine Siskin10Double-crested Cormorant7Common Loon4Peregrine Falcon3Osprey1Yellow-breasted Chat1815Total number observed within transect18152474				
Laughing Gull11Black-legged Kittiwake24106Unknown tern02Unknown gull3914AlcidaeDovekie2222Common Murre30Atlantic Puffin2411Unknown auk32OtherPine Siskin10Double-crested Cormorant7Common Loon4Peregrine Falcon3Osprey1Yellow-breasted Chat1Total number observed within transect18152474		-		
Black-legged Kittiwake24106Unknown tern02Unknown gull3914AlcidaeDovekie22Common Murre30Atlantic Puffin2411Unknown auk32OtherPine Siskin10Double-crested Cormorant7Common Loon4Peregrine Falcon3Osprey1Yellow-breasted Chat1Total number observed within transect18152474				
Unknown tern02Unknown gull3914AlcidaeDovekie22Common Murre30Atlantic Puffin2411Unknown auk32OtherPine Siskin10Double-crested Cormorant7Common Loon4Peregrine Falcon3Osprey1Yellow-breasted Chat1Total number observed within transect18152474			-	
AlcidaeUnknown gull3914AlcidaeDovekie2222Common Murre30Atlantic Puffin2411Unknown auk32OtherPine Siskin10Double-crested Cormorant7Common Loon4Peregrine Falcon3Osprey1Yellow-breasted Chat1Total number observed within transect18152474				
AlcidaeDovekie2222Common Murre30Atlantic Puffin2411Unknown auk32OtherPine Siskin10Double-crested Cormorant7Common Loon4Peregrine Falcon3Osprey1Yellow-breasted Chat1Total number observed within transect18152474				
Common Murre30Atlantic Puffin2411Unknown auk32OtherPine Siskin10Double-crested Cormorant7Common Loon4Peregrine Falcon3Osprey1Yellow-breasted Chat1Total number observed within transect18152474	Alcidao	5		
Atlantic Puffin2411Unknown auk32OtherPine Siskin10Double-crested Cormorant7Common Loon4Peregrine Falcon3Osprey1Yellow-breasted Chat1Total number observed within transect1815	Alciude			
Unknown auk32OtherPine Siskin10Double-crested Cormorant7Common Loon4Peregrine Falcon3Osprey1Yellow-breasted Chat1Total number observed within transect18152474				
OtherPine Siskin10Double-crested Cormorant7Common Loon4Peregrine Falcon3Osprey1Yellow-breasted Chat1Total number observed within transect18152474				
Double-crested Cormorant7Common Loon4Peregrine Falcon3Osprey1Yellow-breasted Chat1Total number observed within transect18152474	Othor		5	
Common Loon4Peregrine Falcon3Osprey1Yellow-breasted Chat1Total number observed within transect18152474	Other			
Peregrine Falcon3Osprey1Yellow-breasted Chat1Total number observed within transect18152474				
Osprey Yellow-breasted Chat1Total number observed within transect18152474				
Yellow-breasted Chat1Total number observed within transect18152474		5		
				-
	Total number obser	ved within transect	1815	2474
			1295	1835

Table 1. Numbers of birds observed within the 300m-wide transect during fall 2007 and 2008 AZMP Scotian Shelf surveys.

# Vocal behavior and foraging ecology of northern bottlenose whales (*Hyperoodon ampullatus*) in the Gully, Nova Scotia

#### Hilary Moors, PhD Candidiate (supervised by Dr. Hal Whitehead)

#### Purpose of Attending Cruise

To collect two autonomous acoustic recording devices (pop-up hydrophones; PU) from the Shortland and Haldimand submarine canyons, and to conduct marine mammal observations throughout the trip (particularly when in the Gully MPA, Shortland and Haldimand submarine canyons.

#### Description of Activities

Two PU's were deployed in the Shortland, and Haldimand submarine canyons (see: "Deployment Coordinates", Table 1) along the 1400-1500 m contour June 19-23 2008. The purpose of the deployment was to record whale vocalizations, particularly Northern bottlenose whale (Hyperoodon ampullatus) echolocation clicks, and underwater noise within the canyons over the summer months. These recordings will be used to monitor bottlenose whale presence/absence over space and time, and to examine the effects of ship noise on presence/absence of the whales. Recoveries of these two systems occurred October 18 2008 onboard the CCGS Hudson (Table 1).

For each recovery attempt, the vessel traveled to the deployment coordinates. Once at the deployment coordinates, a transducer and hydrophone were lowered over the side of the vessel and below the water surface. Acoustic signals ("Global Hello" and "Individual Hello") were then played to the PU to establish communication with the PU and to confirm identity of the unit. After the PU responded acoustically to the signal and was individually identified, an individually distinct acoustic release signal ("Burn Command") was played to the unit and initiation of the release mechanism (a current through an exposed 'burn wire') was confirmed with a specific acoustic signal emitted by the PU. The PU's are equipped with a radio beacon that emits 148.15 mHz signal and strobe light that starts blinking upon initiation of the release mechanism. Once the release mechanism is started, the water surface and radio was monitored for signs of the PU.

The first PU retrieval (in Halimand Canyon) occurred without any problems. Communication was established with the PU within minutes of arriving at the station and the unit surfaced 42 minutes after the release mechanism was initiated (Table 2). There were some difficulties establishing clear communication with the PU during the retrieval with the second system (in Shortland Canyon). Loud noise produced by the ship in addition to wave noise made it difficult to hear PU responses. It was initially thought that the burn mechanism for the second PU was initiated at 13:22, however, after the PU did not surface within an hour (roughly, by 14:20), the transducer and hydrophone were placed in the water again to determine if the system was still on bottom. After sending acoustic signals it was confirmed that the system was still on bottom, however, the response was weak and the ship had drifted a mile away from the deployment location. The ship returned to the deployment coordinates and clear communication was established with the hydrophone at 16:20. The burn command was played until there were several clear responses from the PU, and the system surfaced 45 minutes after the clear responses to the burn command were received.

Both PU's surfaced within a few hundred meters of the vessel. The radio beacons and strobe lights were worked on both systems retrieved. Once the PU's were located at the surface, the vessel motored to the PU location and grappling hooks and a crane were used to hoist the system onto the foredeck. The duration of the entire recovery process once at the deployment location ranged from 57-250 minutes (Table 2).

Marine mammal observations were conducted during daylight hours when the vessel was in transit. A record of the observation effort and marine mammal sightings can be obtained from the excel file: WhaleWatchingDataSheetsOct2008.xls.

Table 1. The deployment and recovery coordinates, and the recovery date and time for the five pop-up hydrophone (Pop-Up ID) recovery attempts.

Pop-Up ID	Deployment Coordinates	Recovery Coordinates	Recovery Date/Time
Shortland Canyon	44°05.982' N, 58°21.309' W	44°05.863' N, 58°21.409' W	Oct 18 2008, 17:30
Haldimand Canyon	44°11.933' N, 57°57.890' W	44°11.790' N, 57°57.947' W	Oct 18 2008, 11:27

Table 2. Signal (Global Hello, Individual Hello and Burn Command) attempts and time of PU responses, the time at which the pop-ups were identified (spotted/heard) at the surface, the time that the pop-ups were retrieved and placed onboard the vessel, and whether or not the radio beacon and strobe light were working for each of the four successful pop-up hydrophone (Pop-Up ID) recovery attempts.

Pop-Up		al Hello response		ual Hello response		Command response	Time of	Time of	Radio	Strobe
Location/ ID	No. of Attem pts	Time of Response	No. of Attemp ts	Time of Response	No. of Attemp ts	Time of Response	ID at surface	retrieval	working?	working?
Shortland Canyon (PU 032) – 1 <sup>st</sup> attempt	2	13:21	2	13:21	2	5	Did not surface	-	-	-
Shortland Canyon (PU 032) – 2 <sup>nd</sup> attempt	10	16:20	5	16:26	15	16:36	17:21	17:30	YES	YES
Haldimand Canyon (PU 092)	10	10:30	1	10:31	2	10:32	11:14	11:27	YES	YES

## **APPENDIX** A

# CCGS HUDSON FALL CRUISE 2008 REPORT ON THE RECOVERY AND DEPLOYMENT OF RAPID-WAVE MOORINGS IN THE SCOTIAN SLOPE-RISE 28 SEPTEMBER-6 OCTOBER 2008

MIGUEL ÁNGEL MORALES MAQUEDA, PETER FODEN AND STEVE MACK PROUDMAN OCEANOGRAPHIC LABORATORY

> JOHN WYNAR National Oceanography Centre

INTRODUCTION	24
LINE B RECOVERY	25
BPRs	25
Drag line for B1 lander BPR	25
National Marine Facilities Division MircoCAT and RCM Moorings	27
Introduction	27
B5 Mooring	27
B3 Mooring	28
Calibration Casts and Acoustic Test	29
HALIFAX LINE DEPLOYMENTS	33

#### INTRODUCTION

This cruise is the fourth RAPID-WAVE cruise in the area of the Scotian Slope/Rise. WAVE, which stands for West Atlantic Variability Experiment, is a NERC funded project to study the variability of the Meridional Overturning Circulation in the Northwest Atlantic. The three previous cruises took place in 2004, 2006 and 2007. In August 2004, 6 lander Bottom Pressure Recorder (BPR) moorings and 5 MicroCAT moorings were deployed in a line across the shelf break south of St. John's, New Foundland. This line was designated Line A (see report of RRS Charles Darwin cruise CD160). A second line, called line B, was deployed east of Halifax, Nova Scotia. Lines A and B were almost identically instrumented. Additionally, John Loder, from the Bedford Institute of Oceanography (BIO) in Dartmouth, Nova Scotia, deployed two MicroCAT/RCM near bottom moorings in line B. Recovery of these two lines in July-August 2006 was full of difficulties, with losses of 8 MicroCAT moorings and 6 lander BPRs (see report of RRS Discovery cruise D308). As a result, line A was abandoned. In

line B, 4 lander BPRs and 2 MicroCAT/BPR moorings were redeployed. To try to prevent further mooring losses in the future, a joint project agreement was clinched with BIO in early 2007 to return to the Halifax line in 2007 and turn the MicroCAT/BPR moorings around, as we all as to check on some of the lander BPRs. To that effect, a cruise took place in September/October 2007. The cruise was a complete success (see report of CCGS Hudson Fall Cruise HUD07045).

The present cruise constituted the first leg of the CCGS Hudson BIO Fall Cruise 2008 (HUD08037) and had two main objectives:

- 1. Recover the old RAPID-WAVE line B in its entirety. All gear in this line was to be returned to the National Marine Facilities in Southampton, except for 9 SBE MicroCATs and 2 Casabel beacons that had been acquired with RAPID-WAVE funding.
- 2. Deploy a new array of 6 BPR/ADCP/CTD moorings along the BIO Halifax line, located southwest of the old line B.

#### LINE B RECOVERY

Operations started on 29-09-2008 and ended on 1-10-2008. The whole line was recovered except for a lander BPR on site B1. It is possible to communicate acoustically with this BPR, but, for unknown reasons, it does not release. We will try to recover it again Recoveries were as follows.

Site	LATITUDE (N)	Longitude (W)	DATE & TIME ON BOARD (Z)	DEPTH (m)	Instrument type
B0	42 59.90	60 54.58	29-09-2008, 15:14	1822 (unc.)	BPR/RL22
B1	42 55.662	60 51.631	Not recovered	2212 (unc.)	BPR/RL21
B2	42 49.115	60 46.426	29-09-2008, 20:00	2702 (unc.)	BPR/RL09
B3	42 35.7685	60 37.7509	01-10-2008, 11:45	3190 (unc.)	BPR/TRL01
B4	42 26.47	60 28.24	30-09-2008, 18:20	3653 (unc.)	BPR/RL14
B5	42 12.56	60 18.79	30-09-2008, 21:45	4102 (unc.)	BPR/TRL02

**BPRs** 

Drag line for B1 lander BPR.

We made three attempts at recovery the BPR lander in site B1. The first attempt took place on 29-09-2008 between 16:00 Z and 17:30 Z. The second and third failed attempts were carried out on 30-09-2008 between 10:00 Z and 11:00 Z and between 11:49 Z and 13:26 Z. On 04-10-2008 we returned to site B1 to drag for the BPR. A re-fix of the lander's position gave the coordinates: 42 55.6326 N, 60 51.7537 W. A schematic of the drag line used can be seen in the accompanying figure below. New attempts at releasing were made while waiting for dragging between 14:00 Z and 17:00 Z.

After three unfruitful trials, more than 2000 meters of wire, the one tonne weight and the acoustic release were all lost and the drag line operations terminated at around 22:00 Z.

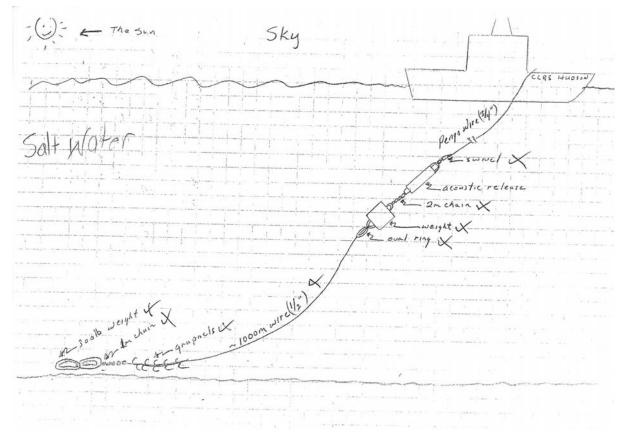


Figure 1: "Artistic" impression of drag line by Jay Barthelotte (BIO).

National Marine Facilities Division MicroCAT and RCM Moorings

By John Wynar

Introduction

This was to be a recovery only operation of moorings B3 and B5 and the final year that NMFD personnel would be involved. The vessel sailed from Halifax on the 28<sup>th</sup> September 2008 and arrived at the work area the following day. All times below are in GMT.

**B5** Mooring Recovery

The vessel was on the B5 site late on the afternoon of the  $30^{\text{th}}$  September. Interrogation of the acoustic release (AR861 s/n: 250) was made with TT301 deck unit, s/n: 56.

Acoustic release s/n:250Arm command ranges:4228m, 4196m, 4155m, 4087m - mooring ascending.

Release command sent:	20.10
Range obtained:	4237m
Ascent rate:	68m/min
On the surface:	20.57
Water depth:	4120m (uncorr.)
<b>Recovered:</b>	21.45

Recovery was carried out over the starboard bow using a crane and deck winch. The mooring was streaming out to port and the recovery line was clear. The line was grappled and recovery proceeded.

The data from the SBE37 microcats were downloaded and given a quality check. The instruments were found to have complete and satisfactory data sets. Listed below are the errors between the instrument time and real (taken from the GPS) time:

*SBE37#3710* Instrument time: 15.00.11 at 14.58.00 – 2 min, 11 sec fast.

*SBE37#3714* Instrument time: 15.23.01 at 15.21.00 – 2 min, 01 sec fast.

*SBE37#3681* Instrument time: 15.44.42 at 15.43.00 – 1 min, 42 sec fast.

*SBE37#3713* Instrument time: 16.03.46 at 16.02.00 – 1 min, 46 sec fast.

*SBE37#3682* Instrument time: 16.25.06 at 16.23.00 – 2 min, 06 sec fast

#### They were then re-programmed for a calibration cast on the ship's CTD.

#### **B3** Mooring Recovery

Recovery of the B3 mooring began on the morning of the 1<sup>st</sup> September with the interrogation of the acoustic release. This was initially hindered by interference from the ship's echo sounder which was transmitting on 12kHz. With the sounder turned off a request was made to the O.O.W. not to use the bow thruster at this time as this was creating noise and making it impossible to receive telemetry from the release. This done, the release was successfully ranged, armed and commanded to release.

Acoustic release s/n:	686
Arm command ranges:	<b>3371m</b> , <i>3236m</i> , <i>3280m</i> – <i>mooring ascending</i>
<b>Release command sent:</b>	10.37
Range obtained:	3365m
Ascent rate:	88m/min
On the surface:	11.02

Water depth:3190m (uncorr.)Recovered:11.58

Recovery proceeded as above, although tangling was more of a problem than previously. The topmost buoyancy pack (attached by a chain) had become entangled with itself incurring a delay while this was addressed. Later on a more serious entanglement occurred involving buoyancy and no fewer than 3 tensioned lines returning to the water. During recovery one of the microcats (#3675) suffered an impact on the side of the ship. Subsequent inspection and data checking after the calibration cast did not reveal any damage.

A recommendation might be to move away from chaining buoyancy spheres together and instead to fix them rigidly using flat stainless steel bar.

After downloading and quality checking their data, the microcats were prepared for the calibration cast as above. Timing errors are given below:

*SBE37#3709* Instrument time: 14.08.14 at 14.06.00 – 2 min, 14 sec fast.

*SBE37#3675* Instrument time: 14.32.00 at 14.30.00 – 2 min fast.

*SBE37#3680* Instrument time: 13.44.46 at 13.43.00 – 1 min, 46 sec fast.

*SBE37#3676* Instrument time: 13.42.00 at 13.40.00 – 2 min fast.

*RCM11#421* DSU (#14386) time: 13.26.49 at 13.41.00 – 14 min, 11sec slow.

No estimation of instrument timing error was possible because the unit's battery had been exhausted for some time. On examination of the data set after downloading it was found that the instrument had stopped recording on the 11<sup>th</sup> February 2008. This indicated a fault with the battery which was manufactured by "A1Marketing".

Calibration Casts and Acoustic Test

For the calibration cast all nine SBE37's were fitted to the ship's CTD frame and lowered to approximately 4470m. They were programmed identically a follows:

not logging: waiting to start at 01 Oct 2008 22:00:00 sample interval = 60 seconds samplenumber = 0, free = 233016 do not transmit real-time data do not output salinity with each sample do not output sound velocity with each sample store time with each sample number of samples to average = 4 reference pressure = 0.0 db serial sync mode disabled wait time after serial sync sampling = 30 seconds internal pump is installed

At each bottle stop the winch operator was instructed to hold the CTD for about 15 minutes. This was to allow the instruments time to record several values for later comparison to the CTD data set.

S/N	250	686
MODE	В	В
ARM	14A7	160D
RELEASE	1455	1655
RELEASE WITH PINGER	1456	1656
PINGER ON	1447	1647
PINGER OFF	1448	1648
DIAGNOSTIC	1449	1649
L	Table 1	1

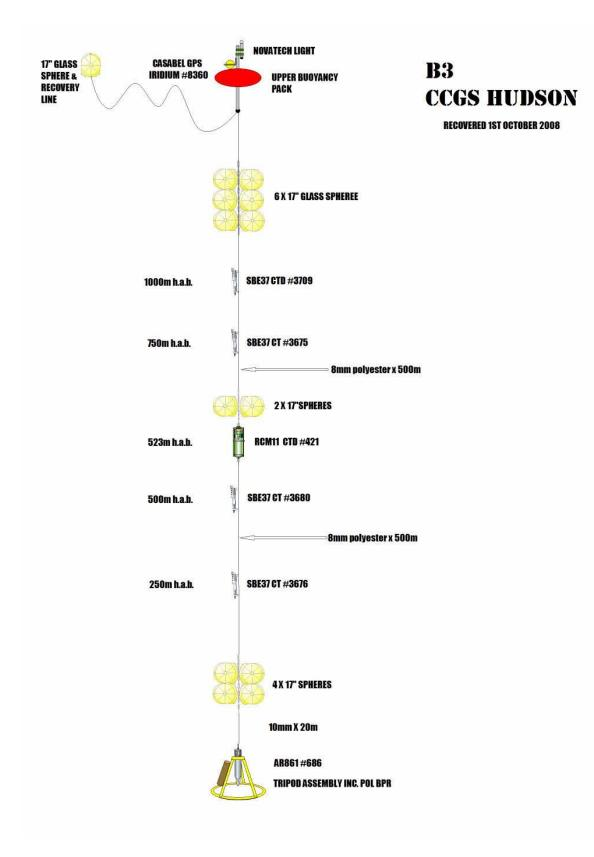
#### Acoustic Release Codes

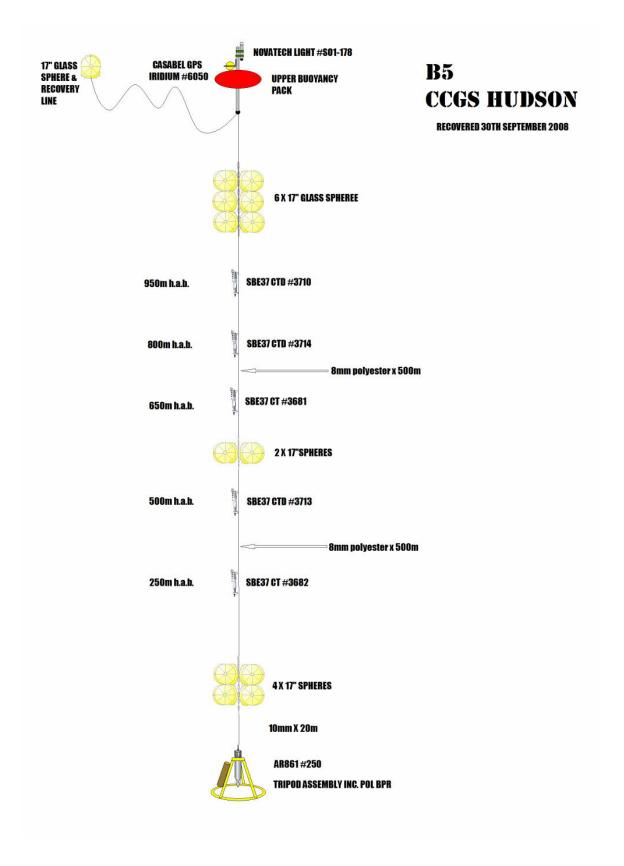
#### **RCM11 Channel Assignment**

CHANNEL	PARAMETER	RANGE	SERIAL No.
1	REFERENCE	N/A	868
2	CURRENT SPEED	0-300cm/s	477
3	HEADING	<b>0-360°</b>	N/A
4	TEMPERATURE	-3.01 to 5.92°C	1790
5	CONDUCTIVITY	0-74mS/cm	124
6	PRESSURE	0-60MPa	980
	Table 2		

Table 2

Note: The current meter had been set for a "burst mode"120 minute sampling interval.





### HALIFAX LINE DEPLOYMENTS

The deployment of the new RAPID-WATCH-WAVE line took place between 02-10-2008 and 03-10-2008. The determination of adequate deployment sites ahead of the cruise was greatly helped by use of new multi-beam bathymetric data of the area of Mohican Channel Scotian Slope kindly provided to John Loder by the Geological Survey of Canada. Our most sincere gratitude to D. C. Campbell, D. J. W. Piper, D. C. Mosher, and K. Jenner for making these data available to us.

SITE	LATITUDE (N)	LONGITUDE (W)	DATE & TIME AT BOTTOM	DEPTH (m)	Mooring type
RS1	42 50.9592	61 37.8552	03-10-2008, 20:08 Z	1116 (cor.)	Short
RS2	42 44.2637	61 34.6121	03-10-2008, 18:22 Z	1703 (cor.)	Short
RS3	42 39.4975	61 27.7026	03-10-2008, 14:32 Z	2286 (cor.)	Short
RS4	42 33.3551	61 22.1421	03-10-2008, 11:50 Z	2773 (cor.)	Short
RS5	42 23.5656	61 16.5677	02-10-2008, 19:51 Z	3407 (cor.)	Short
RS6	42 09.8114	61 04.2213	02-10-2008, 15:15 Z	3892 (cor.)	Long

The table below summarises the RAPID-WATCH deployments.

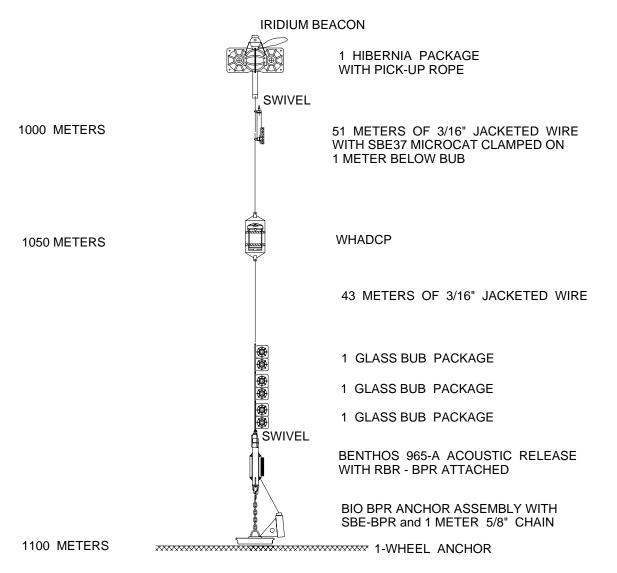
Notes. "RS" in the mooring site names stands for "RAPID-Scotian". Positions were calculated from M-Cal triangulations (see SEANAV's website http://www.seanav.com/). All times record the moment when the mooring anchor hit bottom (except for RS6, for which the bridge position for anchor on water is given). Depths are corrected using Carter tables.

The following table includes the serial number of all the instruments, beacons and releases deployed in the RS line. Mooring schematics can be also be found in the pages below.

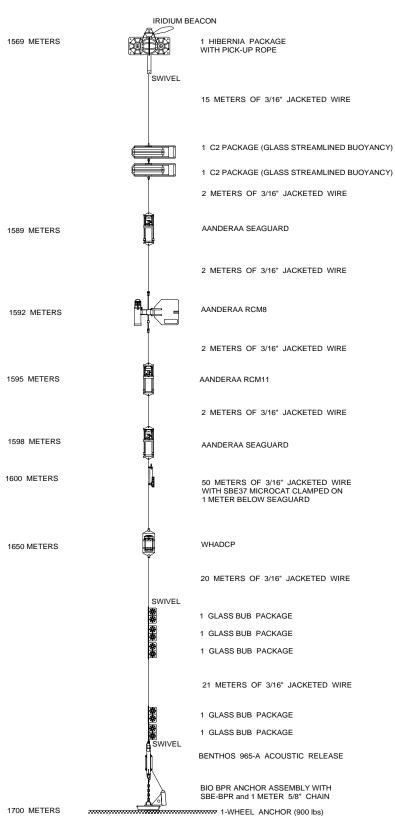
	RS1	RS2	RS3	RS4	RS5	RS6
Casabel Iridium beacon	12948990	12154420	12949990	2155420	2152420	2153420
Aanderaa Seaguard		33				
Aanderaa RCM8		No				1039
Aanderaa RCM11		595				
Aanderaa Seaguard		20				
SBE37 MicroCAT	6437	6434	6436	6468	1696	6433
SBE37 MicroCAT						6435
SBE37 MicroCAT						4617
SBE37 MicroCAT						6432
SBE37 MicroCAT						1785
SBE37 MicroCAT						6467
WHADCP	11432	10942	11433	11089	11431	10941
Benthos 965-A	809	807	40083	44302	40081	40080

acoustic release	9.5 kHx D/E	11.5 kHz D	9 kHz H/ E	13.5 kHz D	8.5 kHz E	
RBR BPR DR-1050	14581					14580
SBE53 BPR	50	49	48	47	46	45
POL RAPID LANDER						TRL04

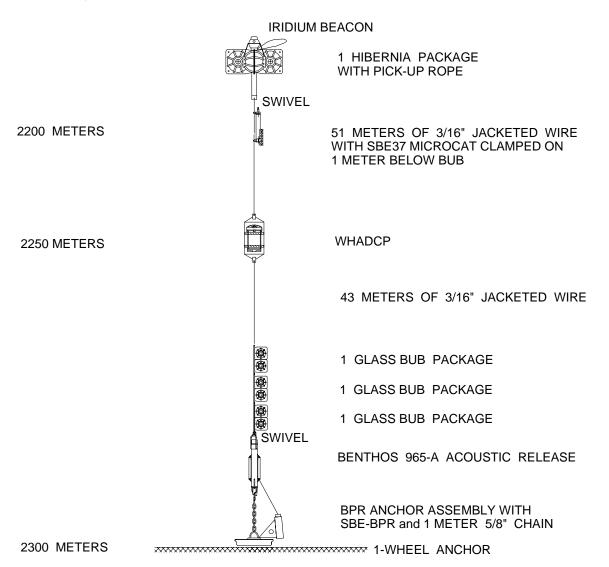
#### MOORING # 1696 RS1 LODER/POL SCOTIAN SLOPE OCT 2008



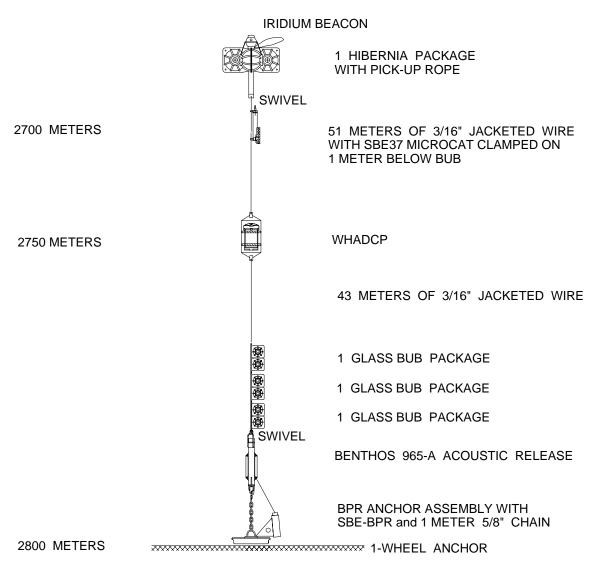
#### MOORING # 1697 RS2 LODER/POL SCOTIAN SLOPE OCT 2008



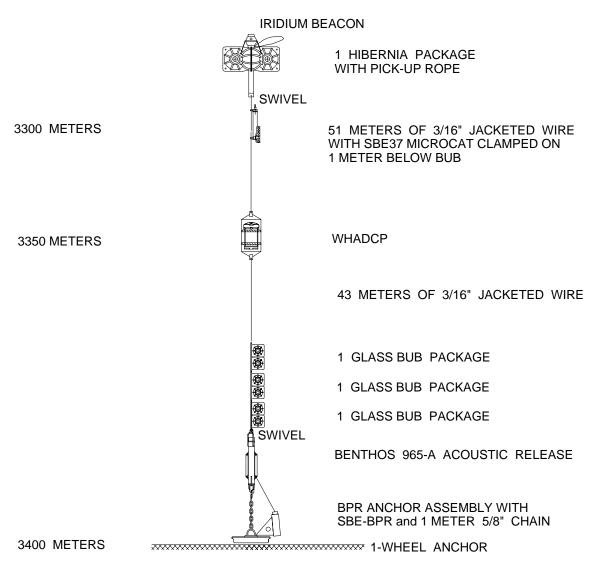
#### MOORING # 1698 RS3 LODER/POL SCOTIAN SLOPE OCT 2008



#### MOORING # 1699 RS4 LODER/POL SCOTIAN SLOPE OCT 2008



#### MOORING # 1700 RS5 LODER/POL SCOTIAN SLOPE OCT 2008



#### MOORING # 1701 RS6 LODER/POL SCOTIAN SLOPE OCT 2008

