

Figure 1. The Study Area and Cruise Track.

The 200m and 4000m is obaths are shown.

The following symbols are used:

 Δ - midnight ship positions for each day in the study area. The symbol closest to the Tail of the Bank is on Oct. 15/94.

- the North Atlantic Current Meter Mooring Array (ACM6) deployed in August/93.

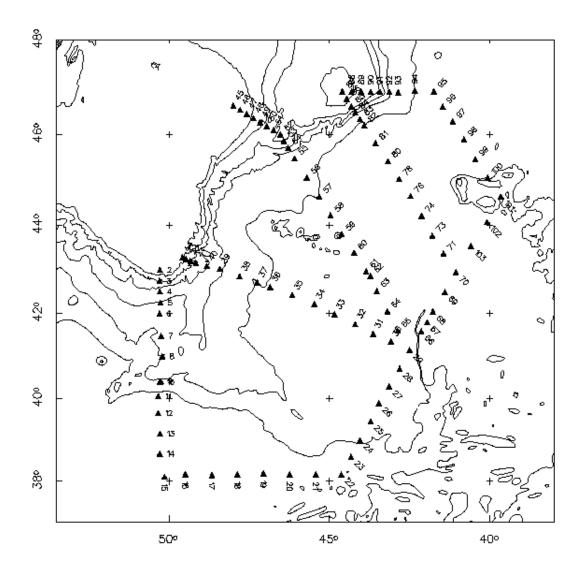


Figure 2. CTD Station Numbers and Positions.

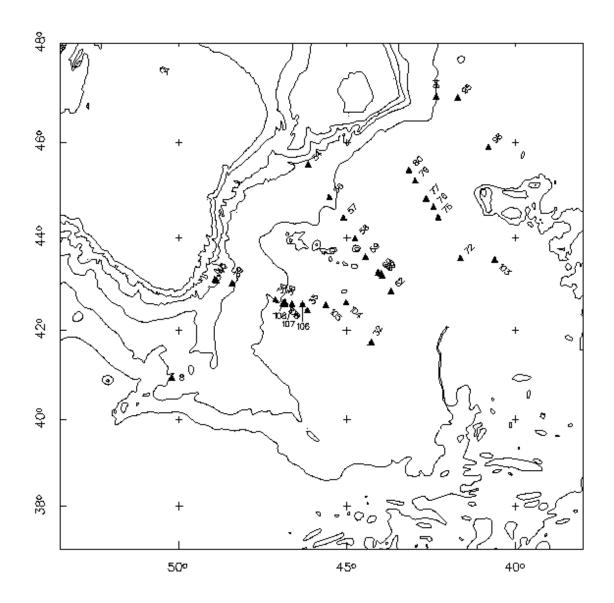


Figure 3. MVCTD Station Numbers and Positions.

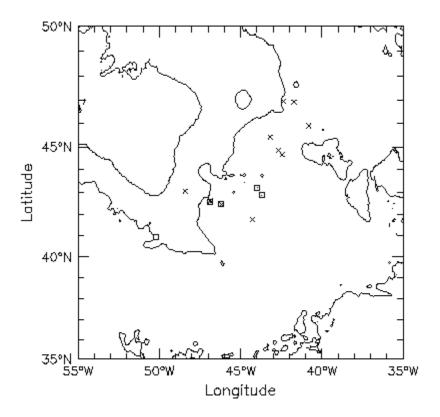


Figure 4. Float Deployments.

The study area is shown along with 200m and 4000m is obaths.

The following symbols are used:

- _ RAFOS float deployments.
- · electric field float deployments.