

RAPID cruise report for Cruise DY129

8 December 2020 - 26 January 2021 RRS *Discovery* Cruise DY129

> B. I. Moat 2021 Cruise report 72

> > noc.ac.uk

© National Oceanography Centre, 2021

Document Data Sheet

Moat, B. I.

Author

Title RRS <i>Discovery</i> Cruise DY129, 8 th Dece cruise report for Cruise 129	ember 2020 to 26 th January 2021, RAPID
Reference Southampton, UK: National Oceanogra Oceanography Centre Cruise Report, N	phy Centre, Southampton, 118 pp. (National lo. 72)
Abstract	·····,
moorings that span the Atlantic from the Ba	Y129 was to refurbish the RAPID 26°N array of ahamas to the Canary Islands. The cruise started r 2020 and ended on Tuesday 26 th January 2021
	tic wide array that observes the Atlantic Meridional ed heat and freshwater transports. The RAPID- gramme.
	sites: MAR3, MAR3L, NOG, MAR1, MAR0 and B4, WB4L, WBH2, WB2, WB2L, WB1, WBADCP lers fitted with bottom pressure recorders.
pressure, and a number of moorings were sensors. Chemical sensors used in the	nts to measure temperature, conductivity and also equipped with current meters and/or oxygen ABC fluxes project were recovered and not leployed adjacent to mooring WB2 was recovered.
	he cruise for purposes of providing pre- and post- trumentation (including oxygen and carbonate
including: surface meteorology, 5m depth s navigation. Water velocity profiles from 15	systematically logged, processed and calibrated, sea temperatures and salinities, water depth, and m to approximately 800 m depth were obtained r Current Profilers (one 75 kHz and one 150 kHz).
Abstract Atlantic Meridional Overturning Circulation, Atlantic	AMOC, RAPID, moorings, mooring array, North
Issuing Organisation	
National Oceanography Centre	
European Way	
Southampton	
SO14 3ZH, UK	
Tel: +44(0)23 80596116 Email: <u>nol@</u>	noc.soton.ac.uk

Publication Date

2021

A pdf of this report is available for download at: <u>http://eprints.soton.ac.uk</u>

(This page intentionally left blank)

List of Figures	8
List of Tables	9
1. Scientific and ship's personnel	10
2. Itinerary	11
3. Introduction	16
3.1 Results and Data Policy	16
3.2 Previous RAPID-MOC Cruises	16
4. Scientific computing systems	19
5. NMFSS Ship Systems Computing and Underway Instruments	19
5.1 Overview	19
5.2 Position and attitude	21
5.3 Meteorology and sea surface monitoring package	21
5.4 Hydro-acoustic systems	22
5.5 Other systems	22
6. Underway data and processing	22
6.1 Overview	22
6.2 Daily processing of underway data streams	22
6.3 Navigation	23
6.4 Bathymetry data	23
6.5 TSG salinity calibration	24
6.7 Vessel mounted Acoustic Doppler Current Profiler (ADCP)	25
7. CTD operations	26
7.1 CTD Operation	26
7.2 Salinity Measurement	27
8. CTD Data	27
8.1 Introduction	27
8.2 Water samples	28
8.3 Analysis of salinometer standard seawater samples	28
8.4 Accuracy of temperature measurements	29
8.5 Calibration of conductivity	31
8.6 Choice of sensors	33
9. Argo Float	34
9.1 Deployment	
9.2 Recovery	
10. Dissolved Oxygen analysis	

10.1 Sample collection	35
10.2 Blank analysis	35
10.3 Standard Analysis	36
10.4 Sample analyses	37
10.5 Precision and accuracy	37
10.6 Comparison of bottle measurements to CTD outputs	38
11. Discrete chemical sampling	
12. Contros HydroC CO ₂ sensors	40
12.1 Background	40
12.2 Recovery of sensors deployed on JC174	41
13. Satlantic SeapHOx sensors	41
13.1 Background	41
13.2 Recovery of sensors deployed on JC174	41
14. Remote Access Samplers (RAS)	42
14.1 Background	42
14.2 Recovery of RAS systems deployed as part of JC174	42
15. Underway carbon analysis	44
15.1 Introduction	44
15.2 SubCTech	44
15.3 Pro-Oceanus	46
15.4 CONTROS	47
15.5 Deep SeapHOx	48
15.6 Water sampling from underway supply for carbon parameters	49
15.7 Initial results	50
16. Data telemetry system	50
17. Moorings	53
17.1 Updates to moorings deployed: Temporary (for evaluation purposes).	53
17.2 Mooring issues	55
17.3 Instrument problems	56
17.3.1 ABC Fluxes instruments	56
17.3.2 RAPID instruments	56
17.3.3 Calibration casts	57
17.3.4 WBA Landers – deployment history (up till Dec 2020)	58
18. PIES recovery	78
Appendix A: Diagrams of deployed moorings	79

Appendix B: Log sheets of recovered moorings	
Appendix C: Logsheets of deployed moorings	

List of Figures

Figure 6.1 Comparison of navigation systems
Figure 6.2 TSG salinity and bottle salinity (top), salinity residual against time (lower) 24
Figure 6.3 Sea surface temperature (SST) calibration. 25
Figure 6.4 Settings for the VMADCPs
Figure 8.1 Depths of bottle stops for each CTD station. Bottles used for calibration of
conductivity are shown in blue. Excluded outliers are in red. Other bottle stops that were not
used are shown in magenta, these include stations 1, 2 and 10 and some stops where bottles did
not close properly
Figure 8.2 Inferred offset calculated as 2xK15 – salinometer average is shown a) as a function
of the standard number and b) as a function of the date on which the samples were analysed.
Red indicates a standard at the start of a new crate. Note a change of 5e ⁻⁵ corresponds with a
salinity difference of 0.001
Figure 8.3 Temperature difference SBE35 – CTD as a function of temperature gradient. Upper
panel is for samples with pressure between 150 and 1500db and the lower panel is for samples
with pressure between 3500db and 6000db 31
Figure 8.4 Comparison of CTD salinity with bottle salinity before calibration as a function of
pressure (left) and temperature (centre). Also shown (right) is the difference in salinity
calculated from the two sensor sets; on this plot stations 1 to 2 are highlighted with black
crosses
Figure 8.5 Comparison of salinity measurements at bottle stops after calibration. Red = bottle
minus sensor 1, blue = bottle minus sensor 2. Left panel, as a function of pressure, middle panel
as a function of temperature and right panel difference between the two sensors as a function
of pressure
Figure 9.1 Trajectory of recovered deep Argo float #25
Figure 10.1 Output of blank analyses during DY129. Unique colours indicate different days
of analysis. 'x' marks analyses that were classified as outliers and not used to calculate the
blank mean (lines)
Figure 10.2 Output of 5mL iodate standard analyses during DY129. Unique colours indicate
different days of analysis. 'x' marks analyses that were classified as outliers and not used to
calculate the standard mean (lines)
Figure 10.3 DY129 oxygen profile. Colour scale is CTD number
Figure 10.4 (a) Left, CTD 002 replicate analyses. (b) right, CTD10 replicate analyses 38
Figure 10.5 Absolute residual differences of replicate analyses during DY12938
Figure 10.6 Pre-sensor calibration comparison with bottle concentrations during DY129
Figure 15.1 SubCTech system installed next to sink in Deck Lab, and its standard calibration
gas cylinder in Hangar
Figure 15.2 Salt damage to SD card port, cable and main board
Figure 15.3 Left, location of Pro-Oceanus, CONTROS and SeaBird Deep SeapHOx sensors
in right-hand sink of CTD Annex. Top rigt, Pro-Oceanus directly connected to underway non-
toxic supply. Bottom right, CONTROS and SeaBird Deep SeapHOx in crate being overflowed
with on-toxic supply
Figure 15.4 Timing of collection of discrete samples for DIC, alkalinity, inorganic and organic
nutrients from the non-toxic supply. Blue colouring indicates time of day of bottle filling
49
Figure 15.5 Initial uncalibrated underway pCO ₂ outputs
Figure 17.1 (top) RBR Concerto3 positioned on the CTD frame. (bottom) Hand for scale (6

inches from heel to fingertip), showing clamp distance of about 6 inches, compared to the 8

List of Tables

Table 2.1 Cruise Itinerary (time in GMT)15
Table 3.1 Cruises conducted as part of the RAPID 26°N project 19
Table 5.1 Ship-fitted instruments 20
Table 5.2 Underway water logging events 21
Table 8.2 CTD station summary. An asterisk (*) next to the station number indicates that the
cast was used for MicroCAT calibration
Table 8.2 Mean (standard deviation) of temperature differences in milli-degrees for different
pressure ranges. For differences with the SBE35 two values are shown, the second figure is
the difference after an adjustment is made using the temperature gradient to account for the
different location of the sensor on the CTD frame
Table 8.3 Details of the conductivity calibrations. For each sensor set the parameters A, B, C
and D were determined by multiple linear regression. The mean salinity difference (x 10^3)
between bottle sample and sensor is shown pre-calibration (after calibration the difference is
identically zero). Also shown is the RMS difference post calibration (x 10^3) and the number
of samples used. Outliers further than 0.006 from the mean difference were excluded from the
calculation
Table 9.1 Argo Float deployment. * indicates a deep APEX float
Table 11.1 Location of CTD samples collected for chemical analysis during DY129. Key: A
- alkalinity, C - DIC, O - oxygen, N – inorganic and organic nutrients
Table 15.1 Instruments used to measure carbon from the non-toxic seawater supply 44
Table 16.1 Summary of telemetry data pods51
Table 17.1 WBA lander Deployment details 58
Table 17.2 Mooring recovery table. Imploded glass and slow ascent is indicated by '*' 62
Table 17.3 Mooring deployment table 62
Table 17.4 Calibration casts, instrument serial numbers and notes on calibration checks
69 77
Table 17.5 Mooring instrument record lengths77

1. Scientific and ship's personnel

Name Antonio Gatti James Huteson Graham Stringfellow Rachel Astell Gregor Arthur Christopher Kemp Daniel Evans Sean Rooney Tomas Brazier Emlyn Williams Valerija Forbes-Simpson Craig Lapsley Andrew Mclean Marshall Mackinnon Crag Gilfillan Chris Devitt Terry Burke Colin McMaster Mark Ashfield Charlotte Ray Carl Piper Denzil Williams Ben Moat Pete Brown Eleanor Frajka-Williams David Smeed Paul Provost Dave Childs Andrew Cotmore Christian Crowe	Position Master Chief Officer 2 nd Officer 3 rd Officer Chief Engineer 2 nd Engineer 3 rd Engineer ETO ERPO Purser CPOS CPOD POD POS SG1A SG1A SG1A SG1A Head chef Chef Steward Steward Chief Scientist Sc	Affiliation NOC NOC NOC NOC NOC/NMFSS NOC/NMFSS NOC/NMFSS NOC/NMFSS
	· · · · · · · · · · · · · · · · · · ·	
Christian Crowe	Technician (Moorings)	NOC/NMFSS
Colin Hutton William Platt	Technician (Moorings)	NOC/NMFSS
Thomas Roberts	Technician (Moorings)	NOC/NMFSS NOC/NMFSS
John Wynar	Technician (Moorings) Technician (Moorings)	NOC/NMFSS
Oliver Twigge	Trainee	NOC/NMFSS
Jade Garner	Trainee	NOC/NMFSS
Nickolas Harker		
mickolas marker	ITO	NOC/NMFSS

2. Itinerary

The RAPID 26N expedition aboard the RRS Discovery DY129 left Southampton, UK on Tuesday 8th December 2020 and ended on 25th January 2021 at Southampton, UK. The Eastern boundary array was completed during JC192 in March 2020.

Work on the mid-Atlantic array started on the 18th December 2020. All moorings and landers were recovered and not redeployed, ending the continuous record since 2004 at this location. Four Argo floats were deployed at MAR3, MAR1, MAR0 and WB6 with calibration CTD's for the floats' RBR sensors. A deep Argo float was deployed on Christmas day between MAR0 and WB6. After recovery of WB6 at 70° 31W the ship proceeded to Nassau to complete clearance for work in Bahamian waters.

Following departure from Nassau work on the Western boundary array was completed between 1st Jan 2021 and 8th Jan 2021. This included the recovery of the MYRTLE telemetry lander at WB2. Unfortunately, lander WB2L12 could not be recovered. Both releases appeared to release ok, but ranges indicated that they did not rise from the sea floor. An attempt was made to drag for a lander WBAL5 lost in 2014, but was not successful. Ship proceeded to Southampton on the 8th Jan 2021 and docked on the 26th Jan 2021.

A full itinerary is given in Table 2.1.

Date	Operation	Start time	End time	Durat. (hrs)	Latitude (°N)	Long. (°W)	Notes
Tue 8 Dec	Depart Southampton, UK	10:00					
Wed 16 Dec	Test CTD0	14:12	14:38	00:26	28°22.64	31°59.30	
	Transit MAR3						
Fri 18 Dec	Recover MAR3L11	17:14	18:42	01:28			
	Deploy ARGO 9137	18:51			23°51.44	41°05.93	
	CTD1	19:22	21:13	02:11	23°51.38	41°05.88	For Argo float 2000m
	CTD2	22:10	23:01	00:51	23°51.38	41°05.88	Water collection 900m
Sat 19 Dec	Recover MAR3L12	08:56	10:15	01:19			
	Recover MAR3	10:33	15:30	04:57			
	Recover NOG	16:34	18:37	02:03			
	Transit MAR1						
Mon 21 Dec	Recover MAR1L11	13:18	14:37	01:19			
	Recover MAR1L12	14:43	16:05	01:22			
	Deploy Argo 9136	16:05			24°10.96	49°44.03	
	CTD3	17:53	23:13	05:20	24°10.96	49°43.84	MicroCats
Tue 22 Dec	CTD4	00:04	03:34	03:30	24°10.95	49°43.86	MicroCats
	Recover PIES	05:37	07:57	02:20			Time from release
	Recover MAR1	10:27	15:19	04:52			
	CTD5	16:58	21:17	04:19	24°09.94	49°44.58	MicroCats
	Transit MAR0						
Wed 23 Dec	Recover MAR0	10:30	12:24	01:54			

	Deploy Argo 9187	13:23			25°08.65	52°01.79	
	CTD6	14:34	17:53	03:19	25°08.62	52°01.73	MicroCats (3500m)
	CTD7	18:31	23:05	04:34	25°08.64	52°01.74	MicroCats
	Transit Deep Apex						
Fri 25 Dec	Deploy Deep Apex	11:24			25°32.98	59°15.77	
Sun 27 Dec	Recover WB6	17:36	19:51	02:15			
	Deploy Argo 7625	20:00			26°29.57	70°30.99	
	CTD8	22:09	02:41	04:32	26°29.59	70°30.95	MicroCats
Tue 29 Dec	Arrive Nassau	16:00					
Thu 31 Dec	Sail Nassau	12:30					
Fri 1 Jan	CTD 913	02:02	05:33	03:31	26°26.77	75°45.23	Pre WB4
	Recover WB4	12:31	16:48	04:17			
	Deploy WB4L14	18:03	18:10	00:07	26° 28.47	75° 42.81	
	CTD10	18:42	19:52	01:10			Water collection 1500m
Sat 2 Jan	Deploy WB4	14:10	20:02	05:52	26° 27.04	75° 43.54	Current increased during deployment
	CTD11	20:37	00:53	04:16	26°29.93	75°42.26	Post WB4
Sun 3 Jan	Trilateration WB4	23:06	01:36	02:30			
	Transit WBH2						
	CTD12	06:41	10:09	03:28	26°29.17	76°38.39	Pre WBH2
	Recover WBH2	12:08	16:59	04:41			Slow ascent . 7 imploded glass
	Deploy WBH2	18:41	21:42	03:01	26° 28.79	76° 37.61	
	CTD 13	22:37	01:58	03:21	26°27.73	76°37.68	Post WBH2

Mon 4th Jan	Trilaterate WBH2	01:30	03:24	01:54			
	Transit WB2						
	Recover WB2L12	12:07					Good comms, and release ok but no movement
	Recover WB2	13:00	15:34	02:34			
	Transit WBADCP						
	Recover WBADCP	18:10	19:10	01:00			
	Transit WB2						
	Deploy WB2L14	20:32	20:39	00:07	26°30.21	76° 44.62	
	Wire test for dragging						
	CTD14	22:21	00:02	01:41	26°30.20	76°43.48	Cal dip for RBR instruments (1700m)
Tue 5th Jan	Recover Myrtle	10:12	13:50	03:38			rose at 35 m/min
	Deploy WB2	14:41	18:38	03:57	26° 31.00	76° 46.44	
	Transit WBAL						
	Trilaterate missing landers						No response from WBAL5 or WBAL6
	Transit WB2						
	Trilaterate WB2	22:22	22:13	00:51			
	CTD15	23:30	02:49	03:19	26°30.46	76°43.29	MicroCats 3500m
Wed 6 Jan	Transit WBAL						
	Dragging for lost WBAL landers						Dragging for WBAL5
	Deploy WBADCP	20:05	20:11	00:06	26° 31.80	76° 52.05	
	Deploy WBAL9	20:51	20:57	00:06	26° 32.29	76° 51.98	

	Trilaterate WBAL and WBADCP	21:16	22:08	00:52			
	Transfer WBH2						
	CTD 16	23:57	04:01	04:04	26°28.95	76°36.71	MicroCats 4700m
	Transit WB1						
Thu 7 Jan	Deploy WB1	14:09	16:12	02:03	26° 29.85	76° 48.93	
	Boat Transfer	18:30	18:45				
	Trilaterate WB1	19:57	20:39	00:42			
	CTD 17	21:01	22:44	01:43	26°30.01	76°47.98	Post WB1
	Transit WB4						
Fri 8 Jan	CTD18	05:00	09:07	04:07	26°26.99	75°40.79	MicroCats
	Transit Southampton, UK.						
Sun 10 Jan	CTD19	12:43	17:10	04:27	29°38.52	65°47.42	MicroCats
	Transit Deep Argo recovery						
Fri 15 Jan	Deep Argo float recovery	13:00	13:15	00:15	36°12.68	43°18.75	
	Transit Southampton, UK						
Tue 26 Jan	Arrive Southampton, UK.	10:00					

Table 2.1 Cruise Itinerary (time in GMT).

3. Introduction

This cruise report is for cruise DY129 conducted aboard RRS *Discovery* in winter 2020/2021. The primary purpose of the cruise was to service the UK contribution to the RAPID-MOC/MOCHA mooring array. The RAPID-MOC/MOCHA array was first deployed in 2004 to measure the Atlantic Meridional Overturning Circulation (AMOC) at 26°N and has been maintained by regular service cruises since then. The array and associated observations are funded by NERC, NSF and NOAA. The NERC contribution to the first four years of measurements was funded under the directed programme "RAPID Climate Change". Following an international review NERC continued funding to 2014 under the programme "RAPID-WATCH". The servicing and redeployment of the UK moorings on this cruise are conducted under the "RAPID-AMOC" programme, which is funded until 2020. NSF and NOAA have also continued funding and commitments so that the system can continue operating at the same level of activity.

RAPID-AMOC continues the measurements at 26°N and extends these to include biological and chemical measurements in order to determine the variability of the AMOC and its links to climate and the ocean carbon sink on interannual-to-decadal time scales. The ABC Fluxes project is also funded under RAPID-AMOC and is adding biogeochemical samplers and sensors to the array.

Further information on the RAPID-MOC/MOCHA array please see previous cruise reports (detailed in Table 3.1).

As on previous cruises we deployed four Argo floats supplied by the UK Met Office. A deep Argo float was also deployed in the western Atlantic basin. All Argo data is freely available online see <u>http://www.argo.net/</u> for further details.

3.1 Results and Data Policy

All data and data products from RAPID 26°N project are freely available. The NERC data policy may be found at http://www.bodc.ac.uk/projects/uk/rapid/data policy/. Access to data and data products can be obtained via <u>http://www.rapid.ac.uk/rapidmoc/</u> and http://www.rsmas.miami.edu/users/mocha/index.htm). Data may also be obtained directly from <u>http://www.bodc.ac.uk/</u>.

A full list of published papers is available on the programme website at <u>http://www.rapid.ac.uk/publications.php</u>.

3.2 Previous RAPID-MOC Cruises

Table 3.1 details the previous cruises completed as part of the RAPID-MOC project with information on the relevant cruise reports for reference, note this does not include all NOAA WBTS hydrography cruises.

Cruise	Vessel	Date	Objectives	Cruise Report
D277	RRS	Feb -	Initial Deployment of	Southampton Oceanography
	Discovery	Mar	Eastern Boundary and Mid-	Centre Cruise Report, No 53,
		2004	Atlantic Ridge moorings.	2005
D278	RRS	Mar	Initial Deployment of UK	Southampton Oceanography
	Discovery	2004	and US Western Boundary	Centre Cruise Report, No 53,
			Moorings.	2005
D279	RRS	Apr –	Transatlantic hydrography	Southampton Oceanography
	Discovery	May	(125 CTD stations).	Centre, Cruise Report, No 54,
		2004		2005
P319	RV	Dec	Emergency deployment of	Appendix in National
	Poseidon	2004	replacement EB2 following	Oceanography Centre
			loss.	Southampton Cruise Report,
				No. 2, 2006
CD170	RRS	Apr	Service and redeployment	National Oceanography
	Charles	2005	of Eastern Boundary and	Centre Southampton Cruise
	Darwin			Report, No. 2, 2006

н				
			Mid-Atlantic Ridge	
KN182-2	RV	May	moorings. Service and redeployment	National Oceanography
	Knorr	2005	of UK and US Western Boundary Moorings and Western Boundary Time	Centre Southampton Cruise Report, No. 2, 2006
			Series (WBTS) hydrography section.	
CD177	RRS	Nov	Service and redeployment	National Oceanography
	Charles Darwin	2005	of key Eastern Boundary moorings.	Centre Southampton Cruise Report, No. 5, 2006
WS05018	RV F.G. Walton	Nov 2005	Emergency recovery of drifting WB1 mooring.	No report published
RB0602	Smith RV	Mar	Service and redeployment	National Oceanography
100002	Ronald	2006	of UK Western Boundary	Centre Southampton Cruise
	H. Brown		moorings and WBTS hydrography section.	Report, No. 16, 2007
D304	RRS	May -	Service and redeployment	National Oceanography
	Discovery	Jun	of Eastern Boundary and	Centre Southampton Cruise
		2006	Mid-Atlantic Ridge moorings.	Report, No. 16, 2007
P343	RV Poseidon	Oct 2006	Service and redeployment	National Oceanography
	Poseidon	2000	of key Eastern Boundary moorings.	Centre Southampton Cruise Report No. 28, 2008.
P345	RV	Nov –	Emergency redeployment	National Oceanography
	Poseidon	Dec 2006	of EB1 and EB2 following problems on P343.	Centre Southampton Cruise Report No. 28, 2008.
SJ-14-06	RV Seward	Sep – Oct	Recovery and redeployment of WB2 and US Western	Appendix G in National Oceanography Centre,
	Johnson	2006	Boundary moorings, and WBTS hydrography	Southampton Cruise Report, No 29
DD0701	DV	м	section.	
RB0701	RV Ronald	Mar -	Service and redeployment of UK Western Boundary	National Oceanography Centre, Southampton Cruise
	H. Brown	Apr 2007	moorings and WBTS hydrography section.	Report, No 29
D324	RRS	Oct –	Service and redeployment	National Oceanography
	Discovery	Nov	of Eastern Boundary and	Centre,
		2007	Mid-Atlantic Ridge moorings.	Southampton Cruise Report, No 34
SJ0803	RV	Apr	Service and redeployment	National Oceanography
	Seward	2008	of the Western Boundary	Centre,
Daal	Johnson		moorings.	Southampton Cruise Report, No 37
D334	RRS	Oct- Nov	Service and redeployment	National Oceanography Centre, Southampton, Cruise
	Discovery	2008	of the Eastern Boundary and Mid-Atlantic Ridge moorings.	Report No. 38, 2009
RB0901	RV	Apr –	Service and redeployment	National Oceanography
	Ronald	May	of the UK and US Western	Centre, Southampton Cruise
	H. Brown	2009	Boundary moorings and the WBTS hydrography section.	Report, No 40, 2009
D344	RRS	Oct –	Service and redeployment	National Oceanography
	Discovery	Nov 2009	of the Eastern Boundary	Centre, Southampton, Cruise Report No. 51, 2010

			and Mid-Atlantic Ridge moorings.	
D345	RRS Discovery	Nov – Dec 2009	Recovery and redeployment of US Western Boundary moorings, and WBTS hydrography section.	RAPID/MOCHA Program Report (W. Johns, RSMAS).
D346	RRS Discovery	Jan – Feb 2010	Transatlantic hydrography (135 CTD stations).	National Oceanography Centre Cruise Report, No 16, 2012
OC459	RV Oceanus	Mar – Apr 2010	Service and redeployment of the Western Boundary moorings.	National Oceanography Centre Cruise Report, No 01, 2010
RB1009	RV Ronald	Nov – Dec	Recovery of WB4 and WB3L3. Redeployment of	Appendix in: National Oceanography Centre Cruise
D359	H. Brown RRS Discovery	2010 Dec 2010 – Jan 2011	WB4. Service and redeployment of the Eastern Boundary and Mid-Atlantic Ridge	Report, No -01, 2010 National Oceanography Centre Cruise Report, No. 09, 2011
KN200-4	RV Knorr	Apr – May 2011	moorings. Service and redeployment of Western Boundary Moorings and WBTS hydrography section.	National Oceanography Centre Cruise Report, No 07, 2011
JC064	RRS James Cook	Sep – Oct 2011	Service and redeployment of the Eastern Boundary and Mid-Atlantic Ridge moorings.	National Oceanography Cruise Report, No. 14, 2012
RB1201	RV Ronald H. Brown	Feb – Mar 2012	Service and redeployment of Western Boundary Moorings and WBTS hydrography section.	National Oceanography Centre, Cruise Report No. 19, 2012
EN517	RV Endeavor	Sep – Oct 2012	Service of US moorings in Western Boundary.	RV Endeavor Cruise EN-517 Cruise Report
D382	RRS Discovery	Oct – Nov 2012	Service and redeployment of full UK RAPID array.	National Oceanography Centre Cruise Report No. 21, 2012
AE1404	RV Atlantic Explorer	Mar 2014	Service of US moorings in Western Boundary.	RV Atlantic Explorer Cruise AE-1404 Cruise Report
JC103	RRS James Cook	Apr – Jun 2014	Service and redeployment of full UK RAPID array.	National Oceanography Centre Cruise Report No. 30, 2015
EN570	RV Endeavor	Oct 2015	Service of US moorings in Western Boundary.	RV Endeavor Cruise EN-570 Cruise Report
DY039	RRS Discovery	Oct – Dec 2015	Service and redeployment of full UK RAPID array.	National Oceanography Centre Cruise Report, 37
DY040	RRS Discovery	Dec - 2015 – Jan 2016	Transatlantic hydrography.	National Oceanography Centre Cruise Report, XX

RAPID CRUISE REPORT FOR	CRUISE DY129 DEC/JAN 2020/2021
-------------------------	--------------------------------

	RV	May,	Service of US moorings in	RV Endeavor Cruise EN-598
EN598	Endeavor	2017	Western Boundary.	Cruise Report
		Feb –		_
	RRS	Apr	Service and redeployment	National Oceanography
	James	2017	of full UK RAPID array.	Centre Cruise Report, 52
JC145	Cook	Oct-		
	RRS	Nov	Service and redeployment	National Oceanography
JC174	James	2018	of full UK RAPID array.	Centre Cruise Report, 59
	Cook			
	RRS	March	Service and redeployment	National Oceanography
JC192	James	2020	of eastern boundary of the	Centre Cruise Report, 71
	Cook		UK RAPID array.	
	RRS	Dec 8	Service and redeployment	
DY129	Discovery	2020 -	of MAR and Western	This report
		25 th Jan	boundary of the UK RAPID	
		2021	array.	

 Table 3.1 Cruises conducted as part of the RAPID 26°N project.

4. Scientific computing systems

David Smeed

The Linux workstations used for scientific processing of data were replaced prior to the cruise. The two new workstations, running Centos 7, taken to sea were:

- 'Koaekea' a Dell T5820, and,
- 'Akeake' a Dell T3420

All processing was done on 'Koaekea' and 'Akeake' was kept as a backup. A script 'keep_akeake_in_sync' was run every 6 hours (using cron) to keep the 'programs', 'cruise', 'rapid', and 'users' directories in sync. Both workstations were connected to one UPS which also powered one monitor that could be used if needed when turning the workstations on or off (it is not necessary to have a monitor and keyboard connected to each all of the time).

Mexec v3 software was used for most data processing, see data processing sections of the report for further details. Git was used to keep track of changes to the software.

Matlab v2011a was used. This and some other software packages must be loaded using 'module'. It was found that putting module commands in the .cshrc file caused issues with some Matlab programs and it is better to keep these in the .login file.

5. NMFSS Ship Systems Computing and Underway Instruments

Nick Harker

5.1 Overview

The information in this section has been taken from the NMF Scientific Ship Systems Cruise Report where full details can be found.

The ship-fitted instruments are listed in Table 5.1, the data were logged by the Techsas 5.11 data acquisition system. The system creates NetCDF and ASCII output data files. Data were additionally logged onto the legacy RVS Level-C format and raw NEMA strings from the instruments were time stamped and logged. Data gaps in continuous ocean monitoring data (underway, multibeam and ADCP) were due to entry into non international waters.

Manufacturer	Model	Function/data types	Logged?	Comments	
			(Y/N)		
Meinberg	M300	GPS network time server (NTP)	N	Not logged but feeds times to other systems	
Applanix	POS MV320 V5	Position/attitude	Y	Primary scientific GPS	
C-Nav	3050	DGNSS	Y	DGNSS (for Applanix)	
Kongsberg Seatex	Seapath 330	Position/attitude	Y	Secondary scientific GPS	
Fugro	Fugro 9205 DGNSS Seastar	DGNSS	Y	DGNSS (for Seapath330)	
iXSea	PHINSIII	Inertial Navigation System	Y		
Sonardyne	Fusion USBL	USBL	N		
Sperry Marine		Ship gyrocompasses x 3	Y		
Kongsberg Maritime	Simrad EA640	Single beam echo sounder (STDB Drop- Keel)	Y	10(active) & 12KHz (in passive mode) logged	
Kongsberg Maritime	Simrad EM122	Multibeam echo sounder (deep)	Y	MMO rules, not continuous mode	
Kongsberg Maritime	Simrad EM710	Multibeam echo sounder (shallow)	N		
Kongsberg Maritime	Simrad SBP120	Sub bottom profiler	Ν		
Kongsberg Maritime	Simrad EK60	Scientific echo sounder (fisheries)	N		
NMFSS	CLAM	CLAM system winch log	Y		
NMFSS	Surfmet	Meteorology suite	Y		
NMFSS	Surfmet	Surface hydrography suite	Y		
SKIPPER	DL850	Skipper log (ship's velocity)	Y		
OceanWaveS GmbH	WaMoS II	Wave Radar	Y (non calibrated)	Logged by Techsas and RAM	
Teledyne RD	Ocean Observer	VM-ADCP	Y	UHDAS BT in	
Instruments	75 kHz			shallow	
Teledyne RD Instruments	Ocean Observer 150 kHz	VM-ADCP	Y	UHDAS BT in shallow	
Microg Lacoste	Air-Sea System II	Gravity	N		
Meinberg	M300	GPS network time server (NTP)	N	Not logged but feeds times to other systems	

Table 5.1 Ship-fitted instruments.

There are several gaps in the data from the EA640 and EM122 due to isolation of the systems

during release and ranging of moorings.

5.2 Position and attitude

GPS and attitude measurement systems were run throughout the cruise.

The *Applanix POSMV* system is the vessel's primary GPS system, outputting the position of the ship's common reference point in the gravity meter room. The POSMV is available to be sent to all systems and is repeated around the vessel. The position fixes attitude and gyro data are logged to the Techsas system. True Heave is logged by the Kongsberg EM122 & EM710 systems.

The *Kongsberg Seapath 330*+ system is the vessel's secondary GPS system. This was the position and attitude source that was used by the EM122 & EM710 due to its superior real-time heave data. Position fixes and attitude data are logged to the Techsas system.

The *CNav 3050* GPS system is the vessel's differential correction service. It provides the Applanix POSMV and Seapath330+ system with RTCM DGPS corrections (greater than 1m accuracy). The position fixes data are logged to the Techsas system.

The *Fugro Seastar* system is the correction service for primary and secondary GPS and dynamic positioning. The position fixes data are logged to the Techsas system.

5.3 Meteorology and sea surface monitoring package

The NMF Surfmet system was run throughout the cruise, excepting times for cleaning, entering and leaving port and whilst alongside (Table 5.2).

The Surfmet system is comprised of:

- Hull water inlet temperature probe (SBE38 s/n 0416).
- Sampling board conductivity, temperature salinity sensor (SBE45 s/n 0233).
- Sampling board transmissometer (CST s/n 1131PR).
- Sampling board fluorometer (WS3S s/n 246)
- Met platform temperature and humidity probe (HMP155 s/n K0950056).
- Met platform port and starboard ambient light sensors (PAR s/n 48927 (port) s/n 28563 (starboard), TIR s/n 962276 (port) s/n 962301 (starboard)).
- Met platform atmospheric pressure sensor (PTB110 s/n N0930256 (installed 10/112020), N0930257 (installed 10/12/2020).
- Met platform anemometer (Windsonic s/n 10280018).

Date			Transmissivity (v)				
	Time	Time		High	Low		
06/Dec/2020	13:00	14:21	Yes	In Southampton			
08/Dec/2020	10:00			Departed Southa	ampton		
12/Dec/2020		12:15		Underway turned off upon exit of international waters			
14/Dec/2020	09:06			Underway turned on upon entry of international waters			
28/Dec/2020		12:15		Underway turned off upon exit of international waters			
30/Dec/2020	15:31	16:28	Yes				
31/Dec/2020	16:09			Underway turned on upon entry of Bahaman waters			
21/Jan/2021		12:11		Underway turned off upon exit of international waters			
25/Jan/2021	09:38	10:23	Yes				

Table 5.2 Underway water logging events.

5.4 Hydro-acoustic systems

The EA640 single-beam echo-sounder was run throughout the cruise apart from during release and ranging of moorings when it was turned off to avoid interference. Both the 10 kHz and 12 kHz were run in active mode triggered by K-Sync. Pulse parameters were altered during the cruise in response to changing depth. It was used with a constant sound velocity of 1500 ms⁻¹ throughout the water column to allow it to be corrected for sound velocity in post processing.

The EM122 multibeam echo sounder was run throughout the cruise apart from during release and ranging of moorings triggered by K-sync. The position and attitude data were supplied from the Seapath 330+ due to its superior real-time heave. Applanix PosMV position and attitude data is also logged to the .all files as the secondary source and True Heave *.ath file are logged to allow for inclusion during reprocessing. Sound velocity profiles were derived from a statistical model using SHOM & Ifremer's DORIS programme, derived from CTD data.

The surface Sound Velocity (SV) sensor (AML SmartSV) mounted on the drop keel was used throughout providing SV data to the EM122. The port drop keel remained flush with the hull for the duration of the cruise.

Both the 75 and 150 kHz were run consistently during the cruise.

5.5 Other systems

The single axis bridge Skipper Log and the dual axis Chernikeef science log were logged throughout the cruise.

6. Underway data and processing

Ben Moat and David Smeed

6.1 Overview

Below is an overview of the daily underway processing. The bold text refers to MatLab scripts in the Mexec Suite. A watch keeping log was filled out every 6 hours between 0800 and 2000 (ship time, noted down in UTC) checking a number of the underway systems were functioning as expected over the course of the day. Bottle samples from the underway system were taken every 4 hours.

6.2 Daily processing of underway data streams

Each day **techsas_linkscript** was run. This sorts all the Techsas files from the previous day. Following this **m_daily_proc** processes all the underway streams listed in mtnames. After applying preliminary quality control the day's data are appended to a file.

Once **m_daily_proc** has been run **mday_plots_all(***ddd***)** (where *ddd* refers to Julian day) was run. This creates plots for each of the streams of the underway data to check that the data are reasonable and highlight any issues. The following plots where created:

(1-4) The ship's path as seen by POSMVPOS, CNAV and SEAPOS. The main scientific stream that was being used was the POSMVPOS however each navigation stream was still checked on a daily basis so that if a backup was needed the other data streams showed a good match to the main stream (5) The main scientific heading from the GYRO S data stream

(6) The ships speed is plotted through the Chernikeef Log (CHF). The CHF has not been properly calibrated recently so doesn't give exact values of the ships speed. It does however give a good approximation and is useful for checking against other variables that may change if the ships speed changed such as heading, windspeed due to winds shadow etc. These changes line up well with changes in other data streams.

(7) The surfmet data shows wind speed, wind direction, humidity and air temperature.

(8) Shows true wind speed and true wind direction. Although mounted on the foremast the true wind speed and direction are influenced by influenced by the vessel's superstructure when the predominant wind direction is from astern. (Moat et al, 2008 and 2009).

(9-10) The underway water sampling split into **met_tsg** and **tsg** streams. These show transmission, fluorescence, conductivity, speed of sound through water and salinity (psu).

6.3 Navigation

The data acquisition system was started whilst docked at Southampton UK during the mobilization. This allowed for three days of data to be collected whilst the ship was stationary. Between the 5th Dec – 8th Dec each of the three main navigation streams (Posmvpos, Seapath, Furgo and CNAV) were compared with the aim of deciding the most accurate system. Maximum drift from the mean was in the Seapos system and was 4 m in both the x and y directions. The Posmvpos system had the lowest overall drift from the mean (\pm 1m).

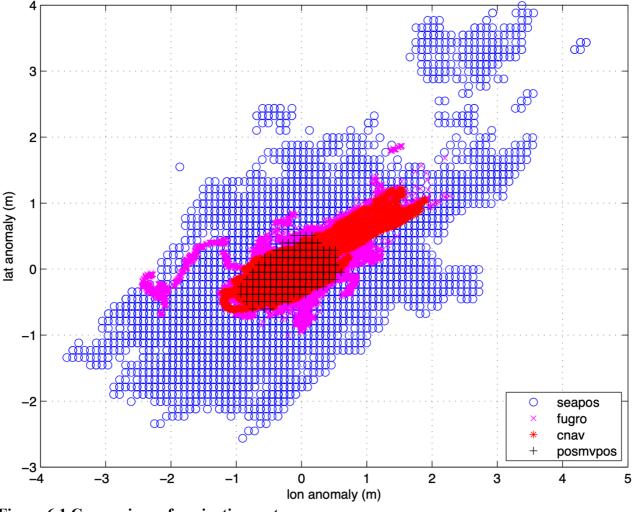


Figure 6.1 Comparison of navigation systems

6.4 Bathymetry data

Bathymetry data were collected throughout the cruise, apart from when the ship was in port. For the most part, data from the two streams, EA600 and EM120, agreed well. In areas of rapidly changing bathymetry the single beam showed a lot of noise when the azimuth thruster was in use, mainly during deployment and recovery of moorings and CTD casts.

Quality control was based on the comparison between the two streams and an understanding of what caused noise in each stream. Suspect data from each stream were removed using **msim_plot** and **mem120_plot**.

6.5 TSG salinity calibration

Water samples were taken every 4 hours (0800, 1200, 1600 and 2000 ship's time) every day between 12^{th} December 2020 (day 347) and 18^{th} January 2021 (day 18). A total of 121 bottle samples were taken. After being left in the temperature-controlled electronics workshop for a minimum of 24 hours the salinity from the bottles was measured using the same Autosal as the CTD samples and compiled in *sal_dy129_01.csv*. The times and dates of the samples were edited into this before using **mtsg_01** to load the bottle values. **mtsg_bottle_compare** was used to compare the salinity calculated from the bottles to the salinity from the TSG samples (Figure 6.2). Residuals are calculated and plotted against Julian day, TSG housing temperature and sea surface salinity. The calibration applied is shown as the black line in Figure 6.2 (lower panel).

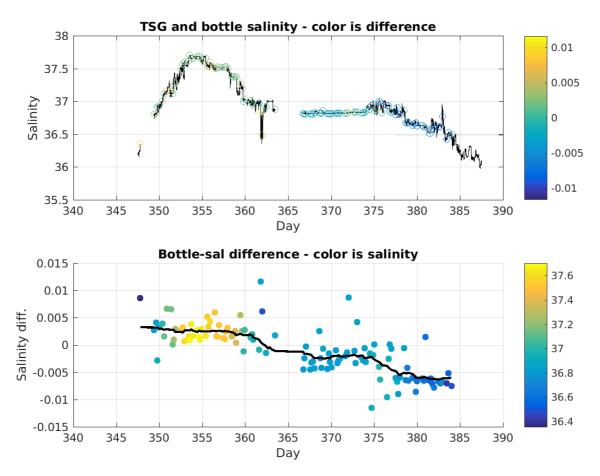


Figure 6.2 TSG salinity and bottle salinity (top), salinity residual against time (lower).

6.6 SST Calibration

The sea surface temperature (SST) was measured at a depth of 5m below the surface close to the non-toxic sea water inlet on the ship's hull. A comparison of the SST with the CTD temperature (Figure 6.3) at a depth of 5 dbar showed that the SST was overestimated by 0.06 ± 0.02 °C (SST temperature range of 22 to 26 °C). Only 1 non-toxic pump was used throughout, i.e. the non-toxic pumps were not set to swap every 12 hours.

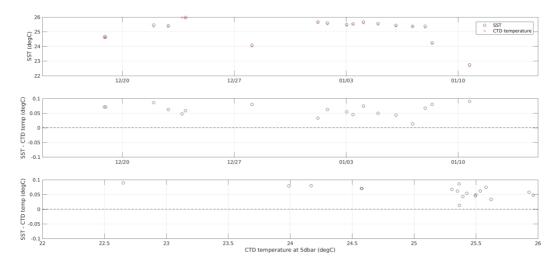


Figure 6.3 Sea surface temperature (SST) calibration.

6.7 Vessel mounted Acoustic Doppler Current Profiler (ADCP)

Data from the 75 kHz and 150 kHz vessel mounted ADCPs were acquired during the cruise. The frequencies determine the penetration through the water column and the measurement resolution. The higher frequency instrument, whilst providing a higher resolution (smaller depth bin size), the penetration through the water column is less than the lower frequency instrument. For comparison, the 150kHz penetrates up to 400m and the 75kHz instrument penetrates up to 800m (depending on sea state and water properties). There were though gaps when passing through EEZs of European nations at the start and end of the cruise and also on entry into Bahamian waters before clearance in Nassau. Both instruments operated in 'narrow band' mode. The 150khz (75khz) instrument had 40 (60) bins of 8m (16m) below the 4m (8m) blanking distance. Bottom tracking was used when the water depth was not too great. Full parameter setup is shown in Figure 6.4. Automatic acquisition and processing were performed by the University of Hawaii Data Acquisition system (UHDAS).



Figure 6.4 Settings for the VMADCPs.

The UHDAS system generates daily plots which are inspected in case of any data issues (http://currents01ukdy/adcp/). The 150khz generally had good returns down to a depth of 150m-200m; and the 75khz provided data down to c. 550m, however there was often a band between 300m and 450m with no data due to low signal return. A detailed analysis was not made, but, during mooring operation, when ships speed was low and direction was variable, some suspect features with large vertical shear were apparent in the data.

The data were copied to the workstation Koaekea and 5 minute averages were imported into the MEXEC NetCDF files. The procedure uses scripts in "~pstar/programs/mexec_exec" and is as follows:

- Mount the data server on the MEXEC workstation as "~pstar/mounts/uhdas_data"
- Create a file "~pstar/cruise/data/vmadcp/cruise_segments". The segment names should match the directory names on the data server (~pstar/mounts/uhdas_data). A single segment with name "DY129" was made for this cruise.
- Run shell script "uhdas_00". This uses rsync to copy the data to the workstation in the folder "~pstar/cruise/data/vmadcp/atsea". This step can be set to run automatically using cron.

Python is required for some of following steps. Use shell command "module load anaconda2" to enable Python programs to run (this may already be done in the .cshrc file).

- Run shell script "uhdas_01" this has one argument which is the directory name for the output (in this case "DY129"). This is the name from which MEXEC reads data and should set "cname" in the cruise options file to be the same.
- Then run uhdas_02, and uhdas_03
- If manual editing is needed: cd proc_editing; cd osXXnb; bash; dataviewer.py -e; (none was done during this cruise)
- Then run uhdas_04, and uhdas_05
- Then, after checking cruise options (see above), in Matlab, run MEXEC script "mvad_01".

References

Moat, B. I. and M. J. Yelland, 2008, Going with the flow: state of the art marine meteorological measurements on the new NERC research vessel, *Weather*, 63, 158-159.

Moat, B. I. and M. J. Yelland, 2009, The Air Flow distortion at anemometer sites on the RRS James Cook, Research and consultncy Report 11, National Oceanography Centre, Southampton, UK. 44pp.

7. CTD operations John Wynar and Billy Platt

7.1 CTD Operation

All casts were carried out using CTD1, which was re-terminated during DY120. The CTD cable was electrically tested both through the swivel and without the swivel. It had an insulation figure of > 999M Ω o/c and a s/c value of 75 Ω after the last cast. The Deep Tow wire was terminated at the beginning of the voyage as a back-up in case of the failure of CTD1. Values for insulation of > 999M Ω o/c and continuity 92 Ω s/c were obtained after terminating. The Active Heave Compensation (AHC) was used on all casts.

A SBE35 self-recording temperature sensor was fitted to the CTD and triggered (via a Y cable) when a water sampler was tripped. It was attached to a vertical stanchion on the CTD frame, the tip being 110cm higher and 120cm vertically away from the primary SBE 3P. It was set up to average 20 cycles per measurement.

7.2 Salinity Measurement

A Guildline Autosal 8400B salinometer, s/n: 68426, was used for salinity measurements. The salinometer was sited in the Salinometer lab. Initially, the bath temperature was set at 21°C, the ambient temperature being approximately 19°C. The salinometer was standardised at the beginning of the first set of samples, and checked with an additional standard analysed prior to setting the RS. Once standardized the Autosal was not adjusted for the duration of sampling. A standard was analysed after each crate of samples to monitor & record drift (second standard analysed after sample 24, third standard analysed after sample 48, etc). Standards were recorded in the spreadsheet as '0' and had a standard salinity value of 34.994. Standard deviation was set to 0.00002.

8. CTD Data

David Smeed

8.1 Introduction

A total of 19 CTD casts were completed during the cruise (Table 8.1). The majority of the casts were performed to calibrate the MicroCAT CTDs, but some were completed before and after recovery of moorings with oxygen sensors to enable in water calibration of oxygen. Two stations were used to gather water to be used as standards for CO2 analysis, on these stations (2 and 10) all bottles were closed at the same depth. During station 3 there were problems with winch spooling on the upcast and the CTD had to be lowered a short distance during the upcast, around depths 1700m and 1150m.

						Water		Number	Active
						depth	Profile	of	Heave
	Start	Start	End	Latitude	Longitude	(corr.	depth	bottle	compensation
Station	Date	Time	time	(N)	(W)	m)	(m)	stops	
1	18-Dec	19:22	21:13	23°51.38	41°05.88	5052	2003	12	yes
2	18-Dec	22:10	23:01	28°51.38	41°05.88	5052	903	12	yes
3*	21-Dec	17:53	23:13	24°10.96	49°43.84	5220	5207	12	yes
4*	22-Dec	00:04	03:34	27°10.95	49°43.86	5221	5204	12	yes
5*	22-Dec	16:58	21:17	24°09.94	49°44.58	5208	5196	12	yes
6*	23-Dec	14:34	17:53	25°08.62	52°01.73	5397	3504	12	yes
7*	23-Dec	18:31	23:05	25°08.64	52°01.74	5429	5417	12	yes
8*	27-Dec	22:09	02:41	26°29.59	70°30.95	5495	5470	12	yes
9	01-Jan	02:02	05:33	26°26.77	75°45.22	4705	4688	12	yes
10	01-Jan	18:42	19:52	26°28.33	75°43.66	4704	1501	12	yes
11	02-Jan	20:37	00:53	26°26.93	75°42.26	4690	4676	12	yes
12	03-Jan	06:41	10:09	26°29.17	76°38.39	4702	4691	12	yes
13	03-Jan	22:27	01:58	26°27.73	76°37.68	4767	4745	12	yes
14*	04-Jan	22:21	00:02	26°30.20	76°43.48	3856	1703	12	yes
15*	05-Jan	23:30	02:49	26°30.46	76°43.39	3866	3503	12	yes
16*	06-Jan	23:57	04:01	26°28.93	76°36.71	4786	4779	12	yes
17	07-Jan	21:01	22:44	26°30.01	76°47.98	1481	1472	12	yes
18*	08-Jan	05:00	09:07	26°26.99	75°40.79	4693	4680	12	yes
19*	10-Jan	12:43	17:10	29°38.52	65°47.42	5121	5109	12	yes

Table 8.1 CTD station summary. An asterisk (*) next to the station number indicates that the cast was used for MicroCAT calibration.

8.2 Water samples

There were 12 bottles on the frame and on most deep casts they were all used to obtain samples to calibrate oxygen and salinity. Bottle stops were each 5 minutes long when MicroCATs were being calibrated, otherwise they were for 2 minutes. The depths of the samples are illustrated in Figure 8.1. As noted above, the bottles on stations 2 and 10 were all closed at the same depth and these profiles were not used for MicroCAT calibration. It was therefore decided to exclude these bottles from the calibrations so as not to bias the calibration to a particular depth level. Differences were examined to check that they were within the expected ranges.

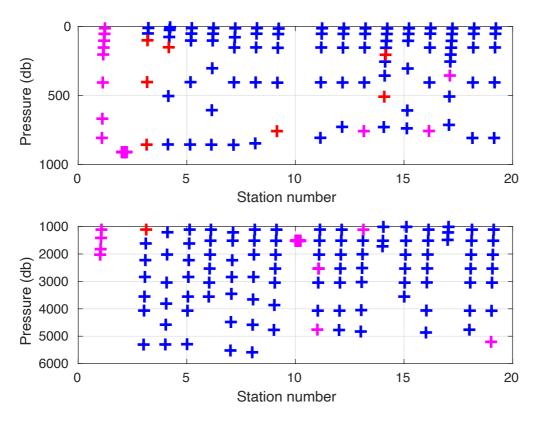


Figure 8.1 Depths of bottle stops for each CTD station. Bottles used for calibration of conductivity are shown in blue. Excluded outliers are in red. Other bottle stops that were not used are shown in magenta, these include stations 1, 2 and 10 and some stops where bottles did not close properly.

8.3 Analysis of salinometer standard seawater samples

A total of 27 standards were used to calibrate the bottle salinity measurements made by the salinometer. A standard was used before each crate of salinity samples, and at the completion of each salinometer session. All standard seawater samples were from batch P163 with 2*K15 = 1.99970 (Practical salinity 34.994). When the first standard was run it was found that an offset of -0.000011 was needed. From the offset and K15 value it can be deduced that the sample average was 1.999662. This deduced value was added as the first line of the sal_dy129_01.csv file and given sample number 999000. In this file following standard samples are indicated by sample numbers from 999001 to 999026.

The inferred offsets from the standard samples are shown as red and blue crosses in Figure 8.2, red denotes a sample at the start of a salinometer session. From these the offsets applied to the salinometer readings for samples from the CTD and underway were determined by linear interpolation using MEXEC routine 'msal_standardise_avg' (called by msal_01).

The temperature and humidity in the constant temperature lab, where the salinometer was setup, were monitored with an uncalibrated self-logging sensor. The temperature was found to be stable throughout the cruise at about 18.5°C.

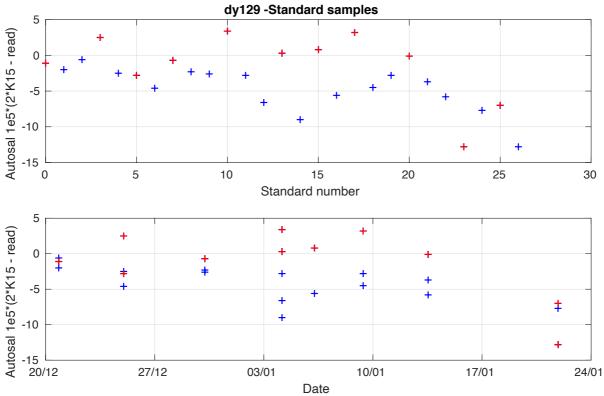


Figure 8.2 Inferred offset calculated as 2xK15 – salinometer average is shown a) as a function of the standard number and b) as a function of the date on which the samples were analysed. Red indicates a standard at the start of a new crate. Note a change of 5e⁻⁵ corresponds with a salinity difference of 0.001.

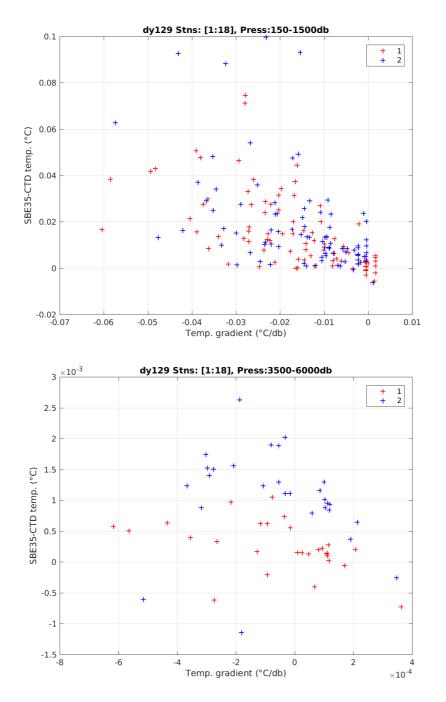
8.4 Accuracy of temperature measurements

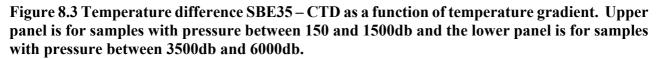
A SBE35 was mounted on the side of the CTD frame for stations 1 to 18. The sensor of the SBE35 was located above those of the CTDs and so the SBE35 temperature values were almost always greater (Figure 8.3). This difference was assessed using data from bottle stops between 150db and 1500db where the temperature gradient was between 0 and 0.05°C/db. A linear regression of temperature difference between the SBE35 and the CTD sensors versus temperature gradient (determined from the downcast) found a regression coefficient of 0.86db (±0.12db for 95% confidence interval) for sensor 1 and 0.99db (± 0.18 db) for sensor 2. This is roughly consistent with the vertical separation of the instruments, but it is likely that the 'effective separation' is affected by mixing induced by the CTD rosette, and this perhaps explains why different values were found for sensors 1 and 2. Adjusting the SBE35 values to take into account the separation reduces the magnitude of mean difference from 0..016°C (sensor 1) and 0.019°C (sensor 2) to about 0.001°C for both sensors. Means and standard deviations of differences, both with and without adjustment of SBE35 values, are shown in Table 8.2 for different pressure ranges. From these we conclude that the temperature gradient effect is small below 3750db where sensor 1 agrees well with the SBE35 but sensor 2 appears to be about 0.001°C too cold. Significant further analysis would be required to determine whether there is a detectable pressure or temperature dependence of the offsets.

It was concluded that sensor 1 gave the best results and agrees with the SBE35 to within 0.001° C. A correction of $+ 0.001^{\circ}$ C was added to the data from sensor 2.

Pressure range	150-1500db (85 (samples)		1500-2500db (40 samples)		2500-3750db (27 samples)		3750-6000db (27 samples)	
SBE35* -	15.8	0.8	0.2	-0.5	1.1	0.6	0.2	0.2
sensor 1	(16.4)	(12.4)	(1.5)	(1.6)	(1.5)	(1.5)	(0.4)	(0.4)
SBE35* -	18.5	1.3	1.5	0.5	2.2	1.7	1.1	1.0
sensor 2	(21.4)	(17.9)	(2.0)	(2.7)	(2.6)	(2.7)	(0.7)	(0.7)
sensor 1 –	2	.7	1	.3	1	.2	0	.9
sensor 2	(13	3.7)	(1	.4)	(1	.5)	(0	.6)

Table 8.2 Mean (standard deviation) of temperature differences in milli-degrees for different pressure ranges. For differences with the SBE35 two values are shown, the second figure is the difference after an adjustment is made using the temperature gradient to account for the different location of the sensor on the CTD frame.

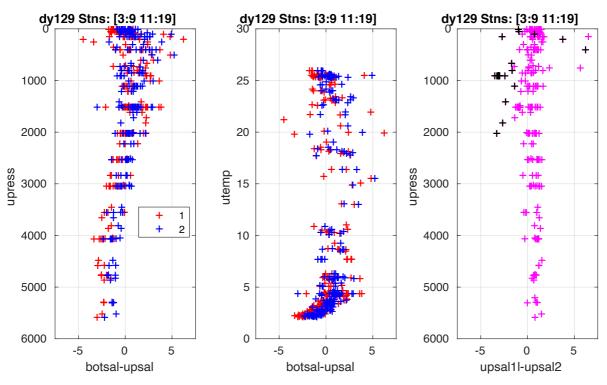




8.5 Calibration of conductivity

Before calibration of conductivity an adjustment of +0.001°C was made to the temperature on the secondary sensor pair.

With no calibration applied (Figure 8.4), for both sensor sets, the mean difference is close to zero but a clear pressure dependent offset is seen. The two sensor sets agreed well, except during the first three stations. Salinity difference were larger on stations 1 and 2 where there are also appeared to be some difference in temperature and these stations were excluded from the calibration.



RAPID CRUISE REPORT FOR CRUISE DY129 DEC/JAN 2020/2021

Figure 8.4 Comparison of CTD salinity with bottle salinity before calibration as a function of pressure (left) and temperature (centre). Also shown (right) is the difference in salinity calculated from the two sensor sets; on this plot stations 1 to 2 are highlighted with black crosses.

A calibration for each conductivity sensor was derived in the following form

 $Cond_cor = Cond_raw*(1 + A + B*Press/1000 + C*Temp)/1000$

The coefficients A, B and C were determined in parallel using least squares multiple linear regression (Matlab function 'regress') that minimised the sum of the squares of the residuals. The residual was defined as:

Res = (Cond sam / Cond raw) - 1 - (A + B*Press/1000 + C*Temp)/1000

The coefficients of the calibration are shown in Table 8.3. After calibration the standard deviation between of the difference between CTD and bottle salinity was about 0.001 for both sensors and the difference between the two sensors had a standard deviation less than 0.001. The difference between sensors 1 and 2 is on stations 1 and 2 (an perhaps a smaller difference on station 3) is still evident after the calibration (Figure 8.5).

Sensors	Α	B (dbar ⁻ 1)	C (°C ⁻¹)	Mean sal. diff (x10 ³) pre cal.	RMS sal diff (x10 ³) post cal.	No. of samps.	No. of Out- liers
Sens 1	0.06573	-0.02614	-0.00269	0.2	1.1	178	8
Sens 2	0.06508	-0.02136	-0.00184	-0.4	1.0	178	8

RAPID CRUISE REPORT FOR CRUISE DY129 DEC/JAN 2020/2021

Table 8.3 Details of the conductivity calibrations. For each sensor set the parameters A, B, C and D were determined by multiple linear regression. The mean salinity difference $(x \ 10^3)$ between bottle sample and sensor is shown pre-calibration (after calibration the difference is identically zero). Also shown is the RMS difference post calibration $(x \ 10^3)$ and the number of samples used. Outliers further than 0.006 from the mean difference were excluded from the calculation.

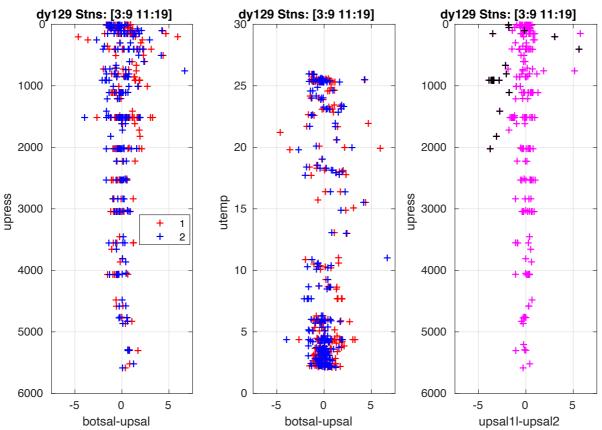


Figure 8.5 Comparison of salinity measurements at bottle stops after calibration. Red = bottle minus sensor 1, blue = bottle minus sensor 2. Left panel, as a function of pressure, middle panel as a function of temperature and right panel difference between the two sensors as a function of pressure.

8.6 Choice of sensors

For stations 4 to 19 sensor pair 1 is chosen as the primary sensor as its position on the CTD frame results in less noise on the up cast and the temperature had the best agreement with the SBE45, however, on stations 1 to 3 there was a difference in salinities calculated from the two sensor pairs and, whilst it is not possible to identify with certainty the source of this difference, the comparisons with bottle samples suggest that sensor pair 2 is more likely to give the better results.

9. Argo Float

Ben Moat and David Smeed

9.1 Deployment

Four 2000 dbar standard APEX floats were deployed during the cruise. These floats were installed with RBR sensors and CTD profiles were conducted at the deployment locations. One Deep APEX float with RBR sensors was deployed on Christmas day.

Float	date	Time	Latitude	Longitude	Water depth
number		GMT	(N)	(W)	(m)
9137	18 Dec 2020	18:51	23° 51.44	41° 05.93	5043
9136	21 Dec 2020	16:05	24° 10.96	49° 44.03	5170
9187	23 Dec 2020	13:23	25° 08.65	52° 01.79	5297
0007*	25 Dec 2020	11:24	25° 32.98	59° 15.77	6000
7625	27 Dec 2020	20:00	26° 29.57	70° 30.99	5500

 Table 9.1 Argo Float deployment. * indicates a deep APEX float.

9.2 Recovery

Deep Argo float s/n 25 was recovered on the 15th January 2021 at a position of 36° 12.68N, 43° 18.75 W. The float was deployed on JC174 in 2018 and developed a leak soon afterwards. It had been drifting on the surface since deployment.

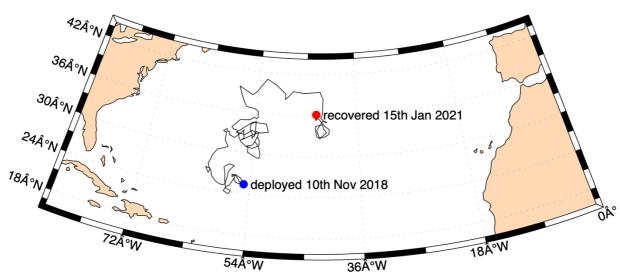


Figure 9.1 Trajectory of recovered deep Argo float #25.

10. Dissolved Oxygen analysis

Pete Brown, Eleanor Frajka Williams

Dissolved oxygen (DO) samples were collected during DY129 to calibrate both CTD DO sensors (primary and secondary), correct for drift, temperature and pressure influences, and to help in the calibration of oxygen sensors deployed on moorings. They were also used to help identify misfired or leaking Niskin bottles.

Samples were taken from every cast, with every Niskin bottle being sampled excluding known misfires and those observed obviously leaking on CTD recovery. Duplicates were taken from a minimum of 1 Niskin per cast. Discrete water samples collected were subsequently analysed by automatic Winkler titration using a Metrohm Ti-Touch titration system and amperometric endpoint detection.

10.1 Sample collection

Water sampling was carried out according to the guidelines by Langdon (2010) and Dickson (1994) with seawater being collected directly into pre-calibrated Pyrex iodine titration bottles (either 125 ml flasks with flared necks or 100mL standard reagent bottles). This is analogous to previous cruises (see RAPID cruise reports No. 30, 37, 52 for more details). The key steps were as below:

- Prior to sampling each station, the reagent dispensers were emptied and refilled 2-3 times to remove any bubbles that had formed in the chemical lines. This minimizes the risk of bubble injection into samples.
- Silicon Tygon tubing (S3 E-3603 8mm [5/16"] ID x 11.2mm [7/16"] OD) was attached to the Niskin spigot to transfer water to the flask. The tubing was kept submerged in sea water between stations to reduce the tendency of bubbles to form within it.
- Bottles and stoppers were rinsed three times with Niskin water prior to sample collection beginning.
- Bottles were filled slowly to minimize water turbulence, water flow decreased by pinching the tubing. When full, the bottles were overflowed by three flask volumes of water (approximately 15 seconds at full flow).
- The bottles were held at the neck to minimise transferal of heat to the water.
- Prior to addition of chemicals, the fixing temperature was measured with a digital thermometer (RS 206-3738 calibrated chromel alumel thermocouple thermometer S/N 63001993). This temperature is used to correct the bottle volume due to glass expansion/contraction, and to convert the oxygen concentration measured from umol/L to umol/kg.
- 1mL of manganese chloride was carefully added to the bottle, immediately followed by 1mL of alkaline iodide solution. Dispenser tips were lowered beneath the water surface to eliminate the loss of chemical through splashing, and the entrainment of bubbles into the sample.
- Stoppers were inserted slowly and at an angle to stop bubbles getting trapped beneath.
- Bottles were vigorously shaken for 15-30 seconds (twisted about 20 times) to facilitate the mixing and formation of the precipitate (manganese hydroxides). A second shake was performed after 30 min.
- Deionised water was added to the necks of the conical flasks to act as an additional gas-tight seal. This was maintained until analysis. All bottles were kept in the dark in their crates until analysis.
- Sample storage varied between 1-4 days. Analysis in batches of stations is more time, chemical and standard efficient, and improves accuracy compared to immediate analysis.
- Each stopper is unique to each flask. Regular checks were made to ensure each stopper/flask pair had the same number attached to them. Cracks and chips in both the bottles and stoppers were regularly checked for.

10.2 Blank analysis

Prior to the analysis sf seawater samples, the system blank was measured and calculated. This represents the signal produced by the addition of the chemical reagents. Bottles were $\frac{3}{4}$ filled with deionized water and a stirrer bead, and chemicals were added in reverse order with stirring in between (1mL sulphuric acid, 1mL alkaline iodide solution, 1mL manganous chloride). 1mL of iodate standard solution (1.667 mol/L, OSIL) was then added and titrated with thiosulphate solution up to an endpoint of current 0.1×10^{-6} A. The titration of a minimum of 3 further additions of 1mL iodate standard was carried out and the difference between these and the first analysis was calculated as a

single estimate of the blank. Three further blank estimates would then be carried out, or more if the estimated blank was not stable. Figure 10.1 shows the output of the blank outputs throughout DY129.

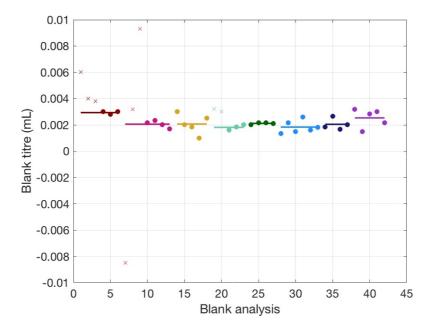


Figure 10.1 Output of blank analyses during DY129. Unique colours indicate different days of analysis. 'x' marks analyses that were classified as outliers and not used to calculate the blank mean (lines).

10.3 Standard Analysis

After blank analyses were complete, 5mL of iodate standard would be added to the analysis bottle and titrated with thiosulphate. This would be repeated a further three times as a minimum and used to estimate the concentration of the thiosulphate solution. The effect of any blanks would be removed (if chemicals had been added prior to the iodate standard) before titration concentration calculation. Figure 10.2 shows the output of the standard analyses throughout DY129.

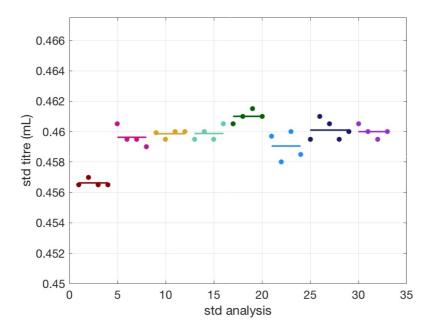


Figure 10.2 Output of 5mL iodate standard analyses during DY129. Unique colours indicate different days of analysis. 'x' marks analyses that were classified as outliers and not used to calculate the standard mean (lines).

10.4 Sample analyses

After blank and standard analyses batches of samples were run, typically 2-3 stations at a time. When ready to titrate, the Milli-Q water seal was poured away, the neck dried and the stopper of the flask carefully removed. A 1 ml aliquot of 5 M sulfuric acid was dispensed, immediately followed by a clean magnetic stirrer. The flask was placed on the stir plate and the electrode and burette were carefully inserted to place the tips in the lower-middle depth of the sample flask. The initial volume of sodium thiosulphate for each sample was 0.3 ml before continuing to be titrated at 0.0005 ml intervals using the amperometic end-point detection electrode (Culberson and Huang, 1987) to the end current of 0.1×10^{-6} A. The resultant volume of titrant was recorded both by manual logging and automatically on the Ti-Touch. Following this the value was converted to a DO concentration. Figure 10.3 shows a summary of the vertical distribution of oxygen concentrations measured on DY129.

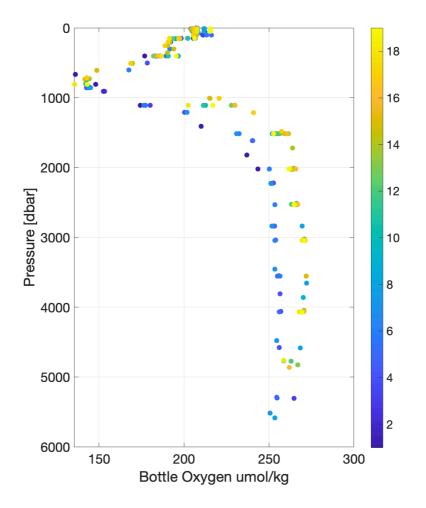


Figure 10.3 DY129 oxygen profile. Colour scale is CTD number.

10.5 Precision and accuracy

We collected 36 duplicate samples in total, 21 from the same Niskin. Of those from the same Niskin, a mean absolute difference of 0.295 umol/kg and standard deviation of 0.208 umol/kg was calculated. This indicates measurement precision within individual casts, as duplicates were always analysed in the same session. However, for CTDs 2 and 10, all 12 Niskins on the rosette were fired at the same depth. This enables investigation of the effect of different Niskin bottles and samplers on precision. For CTD 2 (Figure 10.4a) a standard deviation of 0.192 umol/kg from 8 analyses was calculated, whereas for CTD 10 (Figure 10.4b) a standard deviation of 0.159 umol/kg from 12 analyses was calculated. These compare well to the stated aim of a precision of 0.15 umol/kg (Langdon, 2010).

Combined with same-Niskin duplicates (Figure 10.5) gave an estimate of precision across CTD, niskin, analysis-day, sampler and operator. were sampled in duplicates by different samplers and analysed in different sessions by different operators. A mean absolute difference of 0.268 umol/kg and standard deviation of 0.177 umol/kg was calculated.

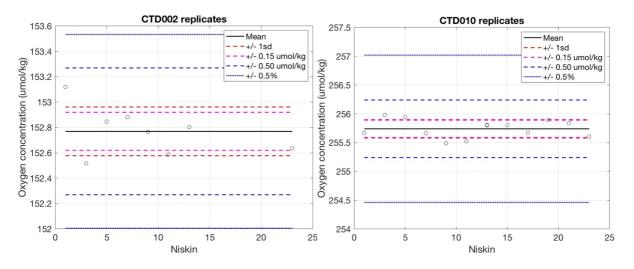


Figure 10.4 (a) Left, CTD 002 replicate analyses. (b) right, CTD10 replicate analyses.

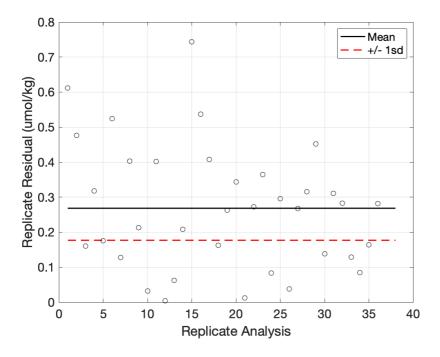


Figure 10.5 Absolute residual differences of replicate analyses during DY129.

10.6 Comparison of bottle measurements to CTD outputs

Bottle concentrations will be used to calibrate the two sensors attached to the CTD rosette. Figure 10.6 shows a comparison between the two before calibration. Post-cruise calibration will help correct the sensor profiles for influences due to temperature, pressure and drift.

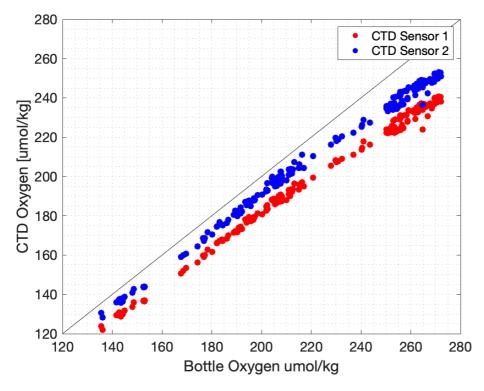


Figure 10.6 Pre-sensor calibration comparison with bottle concentrations during DY129.

References

Culberson, C.H. and Huang, S. (1987). Automated amperometric oxygen titration. Deep-Sea Res. Pt A 34(5-6), 875-880. doi:10.1016/0198-0149(87)90042-2

Dickson, A.G. (1994). Determination of dissolved oxygen in seawater by Winkler titration. Technical report, WOCE operations manual, WOCE report 68/91 Revision 1 November 1994.

Langdon, C. (2010). Determination of dissolved oxygen in seawater by Winkler titration using the amperometric technique. The GO-SHIP repeat hydrographic manual, IOCCP report 14, version 1.

11. Discrete chemical sampling

Pete Brown

Discrete bottle samples were collected on all CTD stations for the analysis onboard of oxygen, and also the later analysis of dissolved inorganic carbon (DIC), total alkalinity, and inorganic and organic nutrients and organic nitrogen in laboratories at home. Not all parameters were sampled for on all stations, and a number were only from one depth. Two stations (2 & 10) were solely for the benefit of collecting multiple bottle samples for carbon analysis from a single depth/water mass. This is to use as a secondary calibration standard, due to the global shortage of primary calibration reference materials caused by the COVID-19 pandemic. For one station (12), nutrient samples were collected in bulk from deep and shallow water surfaces with the aim of using them for organic nutrient analysis procedure testing at NOC.

A summary of the station locations and chemical parameters sampled for these is given in Table 11.1. In total, 19 CTDs were carried out, all being sampled for oxygen, 4 for DIC and alkalinity, and 5 for inorganic and organic nutrients.

The methods followed for sample collection were as described in the DY039 cruise report (Rayner et al, 2016). DIC and alkalinity were kept at lab temperature after being preserved using mercuric chloride solution, while nutrient samples were immediately frozen for storage.

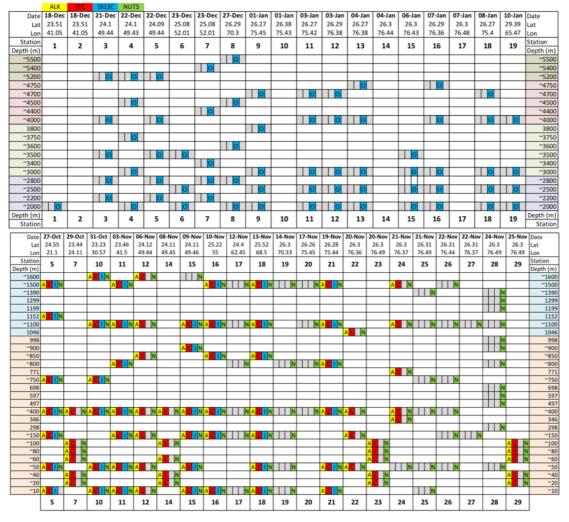


Table 11.1 Location of CTD samples collected for chemical analysis during DY129. Key: A - alkalinity, C - DIC, O - oxygen, N – inorganic and organic nutrients.

References

Rayner, D.; et al, . 2016 RRS Discovery Cruise DY039, 17 Oct - 01 Dec 2015, Southampton, UK to Nassau, Bahamas. RAPID moorings cruise report. Southampton, UK, National Oceanography Centre Southampton, 183pp. (National Oceanography Centre Cruise Report, 37)

12. Contros HydroC CO2 sensors

Pete Brown

12.1 Background

Contros HydroC pCO₂ sensors were deployed on JC174 at approximately 40-50 m depth on the moorings EB1, MAR1 and WB1. They were paired with Deep SeapHOx combined pH-oxygen-temperature-salinity-pressure sensors, and installed on a sensor frame attached to the bottom of a remote access sampler (RAS) with a further MicroCAT CTD installed for good measure. They were deployed with HydroB battery packs (84 x Lithium D cells) and set to sample once per day. As before, the sensors were configured with flow-through head and pumps (in this instance low-power Seabird Electronics 5M pumps) that directly move seawater across the anti-fouling copper-protected

membrane, speeding up the equilibration and response time. As the ABC Fluxes program was at an end, no further deployments were made.

12.2 Recovery of sensors deployed on JC174

EB1 (S/N CO2-0918-001): This was recovered in March 2020 on JC192. For full details see JC192 cruise report.

MAR1 (S/N CO2-1114-001):

The sensor was heavily fouled on retrieval. Due to the curtailment of the JC192 cruise, this sensor was collected 9 months later than previously planned for. Despite this, communication with the sensor was immediately possible when connected to the mains. The sensor collected a full 2-year long dataset, up to and including the day before recovery. Further investigation revealed it appeared to have stopped zeroing / flushing properly from the end of May 2019, with an immediate jump in CO2 output from that point. The sensor was installed in an underway fashion in a sink in the CTD annex to allow for comparison to two other pCO2 systems being run in a similar fashion. This would be to see if the offset was till present. During this process it was found that the pump was not functional, possibly related to the zero/flushing issues /change in performance of the system in May 2019. When separated from the sensor and powered independently the pump was operational. The cable too was able to transfer power; instead, it appears that no power was being provided by the sensor to the pump. Operation in underway mode is described in more detail in the underway pCO₂ section.

WB1 (S/N CO2-1114-003):

The mooring at WB1 became detached from its anchor in October 2019. Both beacons were communicative but prior to recovery there was a further a parting in the wire. Instruments beneath 95m were recovered on an initial recovery cruise. The topmost part was recovered on a second trip but unfortunately there was no RAS or biogeochemical sensors (CONTROS, SeaBird SeapHOx) attached to the buoyancy recovered.

13. Satlantic SeapHOx sensors

Pete Brown

13.1 Background

The SeaBird Deep SeapHOx sensor combines a Deep SeaFET pH sensor with a SeaBird SBE37 MicroCAT CTD and SBE63 oxygen optode (MicroCAT-ODO). Three of these sensors were deployed on JC174 in a bespoke frame beneath the Remote Access Sampler at ~40m depth on moorings EB1, MAR1 and WB1

13.2 Recovery of sensors deployed on JC174

EB1: SeaFET S/N 721-0004, MicroCAT-ODO S/N 12906, Deployed 29 Oct 2018

This was recovered in March 2020 on JC192. For full details see JC192 cruise report.

MAR1: SeaFET S/N 721-2002, MicroCAT-ODO S/N 12903 – Deployed 8 Nov 2018. Recovered 22 Dec 2020

The sensor was heavily fouled on retrieval. Due to the curtailment of the JC192 cruise, this sensor was collected 9 months later than previously planned for. Despite this, communication with the sensor was immediately possible when connected to the mains. The sensor collected a full 2-year

long dataset, up to and including the day before recovery. Further investigation revealed problems with the performance of its conductivity sensor part-way through deployment, with knock-on effects on the pH outputs. As a standalone MicroCAT-ODO was also deployed on the RAS frame and has a full, non-compromised dataset it will be possible to recalculate pH values from raw electrode voltages using the new salinity dataset. Subsequent to retrieval the SEAFET part of the sensor was paired with an operational MicroCAT-ODO and deployed in an underway mode. For more details see the underway pCO_2 section.

WB1: SeaFET S/N 721-2006, MicroCAT-ODO S/N 20312 - Deployed 25 Nov 2018

The mooring at WB1 became detached from its anchor in October 2019. Both beacons were communicative but prior to recovery there was a further a parting in the wire. Instruments beneath 95m were recovered on an initial recovery cruise. The topmost part was recovered on a second trip but unfortunately there was no RAS or biogeochemical sensors (CONTROS, SeaBird seapHOx) attached to the buoyancy recovered.

in September 2019.

14. Remote Access Samplers (RAS)

Pete Brown

14.1 Background

The McLane Research Laboratories Inc. (www.mclane.com) Remote Access Sampler (RAS) 3-48-500 is an instrument for the autonomous collection of seawater samples. It works by pumping water out of the bottom of an acrylic sample cylinder in which an evacuated sample bag is installed. A pressure gradient is created, and the removed volume is replaced by local seawater being pushed into the sample inlet, through a multi-position valve and into the bag. A movement of the valve back to its home position isolates the sample collected until recovery. Pre-injection of a sample preservative (1 mL of 20% saturated mercuric chloride solution; Dickson et al., 2007) allows the sample to be stored safely on the instrument indefinitely without compromising sample integrity. The sampler is capable of collecting 48 samples, from a frequency of 3 samples an hour to a deployment period of 18 months (aprox. 1 sample every 11 days).

Four McLane Research Laboratories Remote Access Samplers (RAS) were deployed during JC174 across the subtropical North Atlantic as part of the NERC-funded Atlantic BiogeoChemical (ABC) Fluxes program. These were located at ~40m depth on moorings EB1, MAR1 and WB1, and at ~1500m depth on WBH2. As the ABC Fluxes program was at an end, no further deployments were made

14.2 Recovery of RAS systems deployed as part of JC174

EB1 – Sampler S/N 14520-01 Deployed 29-10-2018

This was recovered in March 2020 on JC192. For full details see JC192 cruise report (Moat, 2020).

MAR1 – Sampler S/N 13278-02 installed in frame 14520-02 Deployed 08-11-2018 Recovered 22-12-2020

The final sampling event had been programmed for 14/05/2020, so recovery was more than 7 months after this. The system was in a fouled condition on recovery and had sustained some damage: while

all tubing on the topside of the instrument was intact and in position, tubing fittings to the bottom of the sample bottles had become detached in 24 of 49 locations, indicating single or multiple events of large energy of some sort. Tubing detachments were for samples 2, 3, 5, 7, 9, 10, 11, 13, 21, 22, 23, 25, 27, 30, 31, 32, 33, 35, 41, 43, 45, 46, 47, 48. The tubing attached to the pump outlet had also detached; depending on timing this raises the (albeit very low) likelihood of effluent freshwater being entrained in with sample seawater.

Data downloaded from the system suggested that it completed its sampling schedule, pumping 500 mL for each sample event. All pump and valve information appeared normal. Removal of sample bags revealed water had been collected in 42 of 48 locations. Low water volumes were found at positions:

- 31 (scheduled sampling date 23-Oct-19),
- 33 (16-Nov-19), and
- 36 (22-Dec-19).

Empty bags were found at positions:

- 22. (scheduled sampling date 07-Jul-19)
- 25. (12-Aug-19)
- 39. (27-Jan-20)
- 46. (20-Apr-20)
- 47. (02-May-20), and
- 48. (14-May-20)

All the bags were removed successfully and of those with water in all seemed to have maintained a vacuum (so no holes in/leaking bags).

It is postulated that the bottom tubing possibly became detached sometime in mid-April 2020, as the last three scheduled samples were not collected.

WB1 – Sampler S/N 13278-01 Deployed 25-11-2018 Not Recovered

The mooring at WB1 became detached from its anchor in October 2019. Both beacons were communicative but prior to recovery there was a further a parting in the wire. Instruments beneath 95m were recovered on an initial recovery cruise. The topmost part was recovered on a second trip but unfortunately there was no RAS attached to the buoyancy recovered.

WBH2 – Sampler S/N 14520-02 on frame 13278-02. Deployed 21-11-2018 Recovered 03-01-2021

The system was recovered without fouling, due to its deep deployment depth. There was some corrosion of the frame, but nothing that threatened structural integrity. One bolt connecting the bottom frame to the top frame was sheared. All topside tubing and that to the bottom of the sample cylinders was intact and still in position. The first four sample bags were full, the bag at position 5 was half full, but all remaining sample bags on the system were empty. It was noticed that the valve position was located at position 5. Communication could not be made with the electronics controller unit. Opening and removal of the controller housing revealed a small amount of water inside, along with salt deposits. A number of batteries had salt at their terminals and the checking of all battery voltages found that all were <0.4V. It appears that water ingress caused shorting of the batteries, although the water ingress appeared to be only minor as there was no apparent water damage to the electrical boards.

All samples collected will be returned to NOC for analysis for inorganic and organic nutrients, before being transported to the University of Exeter for inorganic carbon and alkalinity analysis.

References

Brown, P. J., and D. Rayner, 2015, Standard operating procedure for the pre-deployment setup of the McLane Remote Access Sampler (RAS)Rep., National Oceanography Centre, Southampton, UK.

Dickson, A.G., Sabine, C.L. and Christian, J.R. (Eds.) 2007, Guide to Best Practices for Ocean CO2 Measurements. PICES Special Publication 3, 191 pp.

Moat, B, 2020, RRS James Cook Cruise JC192, 9-28 March 2020 RAPID cruise report for Cruise JC192. Southampton, National Oceanography Centre, 109pp. (National Oceanography Centre Cruise Report, 71)

15. Underway carbon analysis

Pete Brown

15.1 Introduction

During the course of DY129 four systems (Table 15.1) were used to observe the carbon system of the non-toxic underway seawater supply. The system was turned on ~08:50 UTC 14th December 2020, turned off 12:17 UTC 28th December 2020 and turned on ~15:58 UTC 31st December 2020.

Manufactu	Model	Serial Number	Param	Location	Install
rer			eter		date
SubCTech	OceanPack	CO2-	pCO2	Deck Lab (Fig 1.)	9 th
	MK2 Flow-	DLZEGAMK2-19-			Dec
	Through	0-1803-01			2020
	Analyzer				
Pro-	CO2-Pro CV	40-774-75	pCO2	Sink in CTD annex.	14 th
Oceanus				Direct U/W feed through	Dec
				flow-through head (Fig	2020
				3.)	
CONTRO	HydroC	CO2-1114-001	pCO2	Plastic container in Sink	26 th
S				in CTD annex that U/W	Dec
				feed overflows (Fig 3)	2020
SeaBird	Deep SeapHOx2	0002002	pH / T	Plastic container in Sink	4 th Jan
		(SEAFET);	/ S / P	in CTD annex that U/W	2021
		03714116	/ O ₂	feed overflows (Fig 3)	
		(MicroCAT-ODO)			

15.2 SubCTech

- Firmware updated with new version to fix problems observed on previous cruise (DY116) that caused measurement schedule to not be followed correctly.
- Uninterruptible power supply installed in front of system in order to eliminate problems thought to occur with power spikes/drops on previous trip that caused system to reset.
- System connected to single standard gas (422ppm) located in rack in ship's hangar via stainless steel tubing.
- Non-toxic supply not turned on for first 6 days of trip as ship in territorial waters. Manufacturers advised turning on system despite this and running without water flow-through. This enabled check of system performance. When turned on, the flow rate of the water supply was set to within recommended range of 12 +/- 4 L/min
- Recurring 24-hour 'phases' schedule set: measure water for 2 hours, zero for 5 minutes, span gas 1 (422ppm) for 5 minutes, measure water for 21 hours 50 minutes

- Water supply to instrument switched off on afternoon of 16th December due to flooding of Deck Lab floor caused by leaking drainage system. Supply not switched on again until 22nd December, this was due to having to wait for water leak to dry sufficiently for repairs to be made / sealant curing.
- Issues with the recognising of USB sticks in order to download data. Last data download via this route 26th December.



Figure 15.1 SubCTech system installed next to sink in Deck Lab, and its standard calibration gas cylinder in Hangar.

- 28th December, after switching off of non-toxic supply due to entry into Bahamian territorial waters, error notification relating to datalogging became visible on system screen. Data storage availability showing as 0MB indicating full memory card and inability to save data. System had also lost memory of its 'Phases' schedule but was still measuring CO2 levels. Due to inability to recognise USB sticks to download data advice was sought from manufacturer.
 - System was subsequently switched off, and Micro SD card (located in SD card adaptor) removed from slot on top of system.
 - SD card adaptor showed some evidence of corrosion, possibly due to water ingress. Reading of memory card on separate computer found file system intact including calibration and configuration details, and 3.2 GB of available space. Reinsertion into SubCTech system did not result in memory card being read.
 - SD card adaptor was changed followed by use of different Micro SD card with identical file structure with both original and different SD card adaptors. No combination remedied the situation. A 3rd blank memory card was tried but with the same results.
 - Further advice was to remove the system cover to look for any clues as to the system behaviour inside. This revealed salt build-up on the main processing board, concentrated particularly under the location of the SD card slot and where the cable from the USB port joined the board. Removal of the ribbon cable connecting to the SD card port showed further evidence of water/salt. It is likely that during use of the adjoining sink for sensor cleaning (and from/to which the SubCTech drew/eluted its water) some seawater managed to drop into the top of the system through the SD card port. See Figure 15.2 for photos.




Figure 15.2 Salt damage to SD card port, cable and main board.

• As the system was still able to measure CO2 just not save it, a standalone PC laptop was connected to the SubCTech through Serial cable-RS232-USB in order to log the live 1Hz outputs. The original phase schedule was reprogrammed enabling measurement of zero and span 1 gas (422 ppm). Due to its memory issues though, only raw, uncalibrated data were output and saved, thus requiring substantial post-cruise calibration processing.

15.3 Pro-Oceanus

The CO2-Pro CV was installed in the CTD annexe in a sink that output directly over the side of the ship (Figure 2.). It's flow-through head enabled direct connection to the non-toxic supply and a steady flow to be set without use of a standalone pump. Flow rate was set at 2 +/-1 L/min, though if checks revealed gas/bubbles accumulating in the tubing then the flow was raised sufficiently to eliminate this, and any residual gas flushed through the tubing/sensor. The sensor was directly connected through serial-RS232-USB to a laptop secured alongside the sink to enable direct readout of outputs, and quick communication with the Pro-Oceanus and the other sensors to be set up in the sink. It was set-up to do a daily zero, and save data on a 1-minute frequency.

A number of initial teething problems of working with the sensor were found:

- The Oceanus View software provided with the sensor was found to not be reliable for communication. It was slow to respond to input and frequently crashed. Data download was also interminably slow (multiple hours for a day of data) so it was decided to simply capture live output and download the full complement of data at the end of the trip.
- On 16th December there were problems with the laptop power supply and battery leading to an inability to restart the laptop. This thus was switched out for a replacement.
- Upon reconnection to the new laptop the sensor was found to get stuck in a warming-up loop, despite its temperature being above the set 30degC operating temperature (at 33degC). Power cycling both the sensor and laptop did not managed to solve this issue. Communication with the manufacturer revealed that if the sensor started the warm-up cycle above or very close to the threshold then it would never be able recognise when it got there. This faulted was related due to the fact the sensor had been set up in the factory to work in much cooler water temperatures rather than 25degC+ subtropical temperatures. The sensor was thus turned off and allowed to cool for a number of hours before successfully retrying the initiation cycle.
- Due to ongoing problems with the response lag and crashes of the Oceanus View software, sensor communication was instead switched to using the McLane Term Terminal software. This worked perfectly, and enabled live logging without software glitches. Data was

downloaded daily. Live logging of sensor outputs does not allow any calibration to be applied, meaning data will require substantial post-cruise calibration post-processing.



Figure 15.3 Left, location of Pro-Oceanus, CONTROS and SeaBird Deep SeapHOx sensors in right-hand sink of CTD Annex. Top rigt, Pro-Oceanus directly connected to underway non-toxic supply. Bottom right, CONTROS and SeaBird Deep SeapHOx in crate being overflowed with on-toxic supply.

15.4 CONTROS

The successful recovery of the MAR1 mooring on 22nd December 2020 enabled the potential deployment of the returned biogeochemical sensors in an underway fashion for the remainder of the trip. Following removal of biofouling and download of stored data the sensor was installed in a plastic crate in the same sink as the Pro-Oceanus in the CTD Annex (Figure 15.3). Using a separate water feed to the Pro-Oceanus, the crate was filled and overflowed at a rate of approximately 12L/min. The sensor was switched on to measure continuously on 26th December; initial checks revealed that water was not being pumped through the flow-through head. Water passing across the semi-permeable membrane was thus restricted to that stimulated by the inlet of the underway supply. The sensor took approximately 3 days to equilibrate from ~430 ppm to the level of the other pCO2 sensors (~375 ppm), an inordinately long time. It was noticed that the sensor was not fulfilling its programmed zeroing schedule, also noticed for the latter half of the mooring deployment data. It was thought this could possibly be related to the issue with the pump. On Jan 6th after the vast majority of science mooring work was completed it was suggested to try replacing the pump with a similar one used on the CTD rosette. First, a separate cable between the CONTROS and the pump was tested but to no avail. Then, upon removal of the original pump it was tested with an independent power supply and found to still be operational. The power pins for the pump on the CONTROS sensor were subsequently tested using a multimeter and were found to not be supplying any current. Thus, the problem appears to be internal to the sensor rather than directly pump-related. The CONTROS sensor was reinstalled with its original pump and placed back into the crate to continue operating

continuously. The sensor will be returned to the manufacturers post-cruise to help in calibration of deployment data, and fixing of operational problems.

15.5 Deep SeapHOx

As for the CONTROS sensor, the successful recovery of the Deep SeapHOx sensor from the MAR1 mooring on 22nd December 2020 gave the potential for running it in an underway fashion for the remainder of the trip (located in CTD Annex sink, Figure 15.3).

- Following cleaning for biofouling and data download, data analysis of the mooring deployment data revealed that the conductivity sensor had failed during deployment, arbitrarily dropping by 2 psu after 7 months before dropping to a general output of ~0.5 psu after 9 months. So that the sensor could be included on a CTD caldip for calibration of the temperature and pressure sensors (and to see if simple cleaning/flushing brought the conductivity sensor back to life), the original MicroCAT-ODO (S/N 12903) was removed and replaced with sensor S/N 12906.
- After integration of the SEAFET and ODO together it was found that the pin output from the ODO was of an older configuration than the cable used by the SEAFET. As this cable was unique to the SeapHOx combination, the ODO was swapped out for another with the correct pin configuration, this time S/N 14116.
- As the SEAFET-ODO combination had originally been set in the factory it was necessary to reset/resynchronise the communication between the new sensor pair. This was attempted by using the UCI software, and the terminal communication dialog. The recommended 'resync' command failed, indicating that the ODO was not set up to communicate with a SEAFET.
- Using the Sea-Bird SeaSoft software, the ODO was connected directly to the laptop and communication initiated. The baud rate was changed to 9600 to enable SEAFET communication. This was a two-step process, the initial setting and command being sent to the sensor within SeaSoft, followed by disconnection, reconnection at the new baud rate and the sending of the command 'BaudRate=9600' again to confirm the change. Following this the below settings were also changed:
 - OutputFormat=2
 - OutputTemp=Y
 - SetTempUnits=0
 - OutputSal=Y
 - OutputOx=Y
 - SetOxUnits=1
 - OutputPress=Y
 - SetPressUnits=0
 - AdaptivePumpControl=N, OxNTau=7
 - OutputExecutedTag=n
 - o txrealtime=1
- The ODO was reconnected into the original dual cable and initiation with the UCI software started. The 'resync' command was this time successful, and oxygen, temperature and salinity calibration coefficients were successfully loaded by the SEAFET, and SeapHOx outputs started.
- The sensor was tested for autonomous sampling and problems were encountered with the deployment settings. Following those used for pre-mooring deployment did not lead to samples being collected beyond the initial sample. Repeated attempts were not successful until the 5th Jan 2021 when the sensor was set to sample at 5 minute intervals and 'deployed' according to the settings below: baud rate 19200; CTD Power=false; TempUnits=Celsius; PresUnits=dbar; CondUnits=S/m; OxyUnits=mg/L; Transmit Data Realtime=false; Sample interval=300; PumpTime=38s. This successfully collected data autonomously. Each data logging was stopped, data downloaded and the deployment restarted, with the lengthening of the sampling frequency to 30 minutes the only change being made.

- On 10-11th January no data was collected despite identical deployment settings being used. So as not to lose any more data, it was decided to keep the sensor connected at all times to the laptop at all times and collect data in real time.
- On 13th January the sampling frequency was increased to every 15 minutes.

15.6 Water sampling from underway supply for carbon parameters.

To help in the calibration of the underway pCO2 and pH systems, samples were collected from the non-toxic supply on a daily basis for the time that the non-toxic supply was operational. These were preserved for dissolved inorganic carbon and total alkalinity analysis by addition of 50uL of saturated mercuric chloride solution, and for inorganic/organic nutrients analysis by freezing. Figure 15.4 shows the timing of when calibration samples were taken.

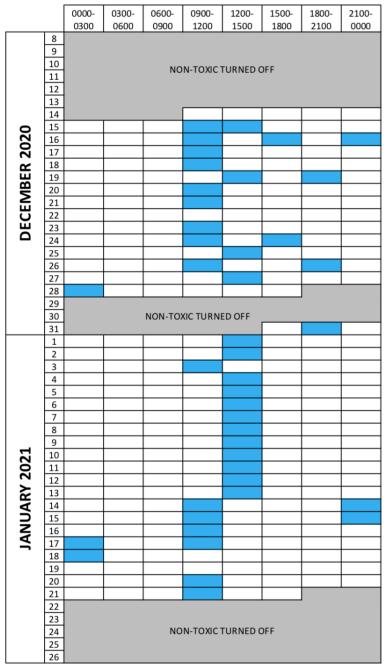


Figure 15.4 Timing of collection of discrete samples for DIC, alkalinity, inorganic and organic nutrients from the non-toxic supply. Blue colouring indicates time of day of bottle filling.

15.7 Initial results

Initial uncalibrated outputs from the four sensors packages are shown in Figure 15.5. While drift and zero effects need accounting for they all typically exhibit the same short-term features and co-variability, and despite being uncalibrated outputs all generally remain within a \pm 10ppm range. The pump issues highlighted with the CONTROS are apparent in its response, taking much longer to get to operating capacity and respond to short-term pCO₂ variability.

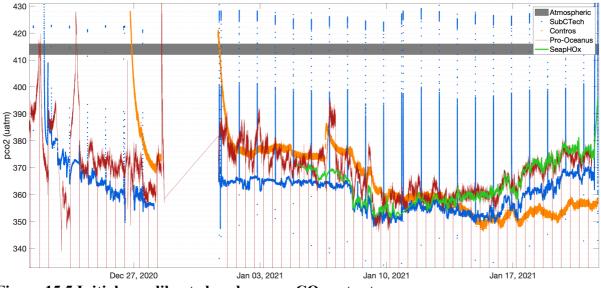


Figure 15.5 Initial uncalibrated underway pCO2 outputs.

16. Data telemetry system

Darren Rayner

On cruise JC174 a telemetry system was deployed on mooring WB2. The system comprised a bespoke syntactic float that housed the buoy controller, an additional battery pack, an inductive modem, an acoustic modem, and inductive swivels to maintain an electrical connection along the mooring. The buoy controller was designed to interrogate the moored instruments through the inductive modem and pass the received data to an acoustic modem along with diagnostic engineering data from the buoy controller. The data could then be retrieved from a surface acoustic modem either on a vessel, or as was intended here a MYRTLE-X lander on the ocean floor. MYRTLE-X retrieves the mooring data via acoustic modem and periodically releases pods to the surface, which transmit the data to shore via Iridium. Further details of the deployed system can be found in the JC174 cruise report (Smeed, 2019).

The MYRTLE-X lander was deployed on the 22/11/2018 at 18:49 by lowering it to the seabed on the ship's trawl warp, with an acoustic release used to disconnect the wire from the lander when in position. The lander controller was set to initiate the first acoustic download from the mooring at 00:40 on the 22/11/2018, and then repeat downloads every 24 hours. There were 8 (out of a possible 12) data pods fitted to the lander. The first was scheduled to release a few days after deployment when the ship could be on position to recover it. One was approximately 5 weeks later and another 5 were spaced at equal 11-week intervals. The final pod was secured to the frame so that it could not be released and we would therefore be able to recover it with the frame. However, when the lander was recovered pod 7 was also still attached to the lander meaning the release of this unit had failed. Details of the pod timings are given in Table 16.1.

Pod number	Planned surfacing date/time (GMT)	Comment
1	25/11/18 11:00	Recovered on deployment cruise
2	03/01/19 11:00	Surfaced as planned
3	21/03/19 11:00	Nothing heard from pod
4	06/06/19 11:00	Nothing heard from pod
5	22/08/19 11:00	Nothing heard from pod
6	07/11/19 11:00	Nothing heard from pod
7	23/01/20 11:00	Still attached to frame – didn't
		release
8	n/a	Secured to frame

Table 16.1 Summary of telemetry data pods.

The WB2 buoy controller was set to start at 01:20 on 22/11/2018 and the mooring was deployed at 19:04 on the 23/11/2018, with the final anchor position being 600m from the lander. Sampling was set to be hourly polling of the moored instruments through inductive communication, with the data then averaged into 12-hour periods. There were 24 Sea-Bird SBE37 IMP CTDs deployed on the mooring, with 8 Nortek Aquadopp current meters fitted with inductive modems.

Pod 1, that surfaced 3 days after deployment, did not send any messages, and when recovered we found there were no data on the pod memory card. There should have been a "pod on surface" message even if no data were present, but this can sometimes be missed if there are difficulties registering on the Iridium network and this message isn't repeated (whereas data messages can be). The lander was recovered with just one pod remaining, confirming that all the intended pod releases worked.

Pod 2 surfaced as planned and transmitted 8 emails before stopping. The first message was the "POD2 on surface" message and the subsequent emails were correctly numbered 1-8 so no emails were missed at the start. All data emails contained the maximum expected 256 Bytes, possibly indicating that the last message received was not the last block of data on the pod. The decoded data only had 2 buoy controller records from 30/11/18 00:20 and 30/11/18 12:20 when there should have been 2 from each day up till release. The corresponding MicroCAT data from these times was also present along with 13 out of 17 records from the 1/12/18 00:20, but no current meter data were sent.

We have since found that the Norteks were incorrectly set to output data in binary format rather than the intended ASCII, so the buoy controller was unable in interpret the inductive replies from these instruments. One MicroCAT was also set to the wrong output format and although ASCII, the data fields are not in the expected locations in the transmitted string.

The missed records may be indicative of difficulties with the acoustic transmission from mooring to lander, or the infrared transmission from the lander controller to the pod. A quick check of the pressure records from the shallowest MicroCAT at the time of successful transmissions suggests the mooring was leaning over and at the depth of the buoy controller (and assuming no shear in the current), the mooring would have been 300-350m horizontal distance from the anchor. The currents at this time were predominantly to the north, and with the lander deployed 600m south of the mooring the mooring was leaning away from the lander. Some simple trigonometry suggests the mooring acoustic modem would have had an approximate slant range of 1860m to the lander – well within the expected range of the modems.

The MicroCAT records recorded on the buoy controller memory card were nearly complete: 10 had full records; 3 instruments stopped early due to battery failures but all available data was received from them; 1 had the wrong format; and 3 appear to have had problems with the inductive communications and missed parts of the record. The latter 3 instruments were all on the upper section of wire above the telemetry buoy. This wire was only 270m long, so covered only a short section of the total mooring length. There were 4 MicroCATs on this section of wire and the amount of missing records increases with length along the wire. The first instrument (4070 @250m) had a complete record; the second (7361 @175m) was missing just over 3,000 records; the third was missing 14,000 records; and the shallowest (4062 @50m) was missing 15,000 records. This suggests the insulated path is compromised meaning the inductive communications were sometimes unable to sufficiently operate. This could either have been the jacket of the wire rope, or a problem with the terminations, the pass through of the buoy or the swivel mounted on the underside. There was no swivel on the topside of this buoy.

The MYRTLE.DAT files recovered from the lander controller only had one record from the buoy controller and one set of MicroCAT records. The date on these was from the 13th May 2019 but a bug has since been discovered that was causing the files on this memory card to overwrite each other rather than appending into one file. The lander controller clearly did receive more data than the one record as there were more present on the pod secured to the frame.

One of the lander controller electronics spheres had some drops of water present and a slight patch of corrosion evident on the MYRTLE lander controller PCB. This may have been sufficient to stop the operation of the lander controller, hence the last recorded record being dated 13th May 2019.

The converted data from pod 8 initially showed no valid records, but on inspection it was found that there were a handful of records (34) spread sporadically between the 30th November 2018 and the 1st of May 2019, but they all failed the CRC check during transmission to the pod and are therefore likely to have corruption of the data. Comparing this to pod 7 which did not suffer any problems with corruption (34 records all passed CRC check) shows that the two pods had the same number of buoy controller records and the sequence of data can be lined up by spotting the valid fields in each row. The same corruption can be seen in the SBE records which for pod 7 have the expected number of SBE records per timestamp from the buoy controller records (except when the inductive communications missed some instruments as discussed earlier).

Summary:

- 1 MicroCAT and all 8 Norteks had the wrong output format so could not be properly polled by the buoy controller (though the MicroCAT sent data only the sample time was in the correct field position so the binary encoded data values are incorrect).
- 3 MicroCATs at the top of the mooring have data gaps where inductive communications were unsuccessful.
- The remaining 13 MicroCATs had complete records transferred to the buoy controller memory (though 3 of these ended before the end of the deployment due to battery failure).
- The buoy controller had a complete record of housekeeping data, with no significant change in the internal humidity or battery voltage suggesting all was operating well.
- The acoustic modem memory buffer has yet to be checked, but this should have a duplicate set of data that the buoy controller has logged, but with samples averaged into 12-hour periods.
- The MYRTLE-X controller memory only had 1 record due to a bug meaning subsequent records were overwriting each other.
- The lander controller PCB shows some signs of water damage evident in a slight patch of corrosion on the board.
- There were 2 pods still attached to the frame (one of which was a release failure of currently unknown cause).

- Both of these pods had about the same amount of data, but this was only a tiny fraction of the expected amount (34 12-hour averages out of a possible 1458 if the telemetry system had worked for the full deployment), and one pod had data corruption affecting every record.
- 6 data pods were released from the frame: one released 2 days after deployment and recovered to the ship had no data on it; one released 39 days after deployment had 1.5 days of data and the other 4 were not heard from.
- It is not yet possible to say how much data were transferred by the acoustic modems and whether this was more than was written to the data pods on the lander. Once the MYRTLE electronics can be checked it may give more information.

References

Smeed, D. (2019), RAPID cruise JC174 20th October – 26th November 2018, RAPID cruise report for JC174, National Oceanography Centre cruise Report No. 59, National Oceanography Centre, UK. 185pp.

17. Moorings

Eleanor Frajka-Williams and Darren Rayner

Mooring operations were conducted on the aft deck using the NMF double barrel winch and reelers with mooring lines passing through a block suspended on the end of a stern crane. Acoustic releases had all been tested on JC192 and so were not re-tested on DY129.

Moored CTDs were checked before deployment (MicroCATs and one RBRconcerto-3) and after recovery (MicroCATs) to provide functionality checks and end-point reference calibrations.

Summaries of the deployment and recovery times are given in Table 17.2 and 17.3, with details of instruments lowered on CTD calibration dips given in Table 17.4. Table 17.5 summarises the instrument record lengths from initial inspection on the cruise (not fully QC'd data).

17.1 Updates to moorings deployed: Temporary (for evaluation purposes)

wb1_15_2020: Two instruments were added to WB1 -- a Nortek aquadopp and microCAT pair -just above the anchor at 1350m. This was to check whether the assumption used in vertically interpolating velocities to zero at the bottom is appropriate (Johns et al., 2008). To compensate for the extra weight of the Nortek (the MicroCAT is nearly negligible), an extra glass sphere was added to the pack at 1200m to make a pack of 3. This is anticipated to be a temporary change to the mooring, and after recovery can likely be returned to the previous design with the deepest instruments at 1200m.

wb2_16_2020: Several additional RBR instruments were added to WB2. RBR solo T (temperature loggers) depth-rated to 1700m were added between 450m and 1150m, providing a vertical resolution of 50m over this depth range, between the temperature loggers and MicroCATs. An RBR Concerto3 was added to WB2 at 1700m, paired with a Sea-bird MicroCAT. Both changes to wb2 are anticipated to be temporary and for evaluation purposes only.

The RBR temperature loggers will be used to evaluate whether the nominal vertical resolution of instrument placement on WB2 is sufficient to resolve the thermocline gradients at this location. To do this, the MicroCATs will be gridded following the standard practice to produce a vertical profile with 20m resolution. The gridded profile of temperature will then be compared against the measured variability in the temperature profile using the soloTs to see whether it adequately resolves the structure of the thermocline for transport calculations. Note that the RBR soloTs may have a bias

offset relative to the true temperatures (based on the caldip data) which will need to be corrected before the variability is evaluated. Twelve (12) loggers were dipped. One did not record the dip (100265) and two others were not deployed (100259, 100273).

Logger and position on rosette for caldip:

00	-	1
100279		adjacent to deep standard thermometer, near top of frame
100268		adjacent to deep standard thermometer, near top of frame
100273*		on horizontal bar in rosette, near secondary sensor
100259*		on horizontal bar in rosette, near secondary sensor
100275		on horizontal bar in rosette, near secondary sensor
100255		on frame for vane, near primary sensor
100266		on frame for vane, near primary sensor
100272		on frame for vane, near primary sensor
100277		on vertical upright by vane, near top of frame
100265*		on vertical upright near top of frame
100274		on vertical upright near top of frame
100269		on vertical upright near top of frame

The RBR Concerto3 was used to evaluate the suitability of RBR moored CTDs for RAPID-type transport applications. The Concerto3 has an inductive conductivity cell which (i) requires less power than the microCAT due to being unpumped and (ii) apparently is subject to offset errors/biases rather than drift errors. Due to the lower power requirement, it was set up to sample every minute, and can be used to evaluate sub-hourly variability at the WB2 location (though this is not anticipated to influence transport calculations). The instrument is, however, subject to contamination by objects passing within a 20 cm sphere from the inductive cell. For the cal-dip, it was installed with the inductive sensor facing up and away from the rosette, though 20cm clearance was not achieved. See Figure 17.1 (top). On the mooring, the instrument was installed using long-ish clamps. See Figure 17.1 (bottom) for the deployment configuration.



Figure 17.1 (top) RBR Concerto3 positioned on the CTD frame. (bottom) Hand for scale (6 inches from heel to fingertip), showing clamp distance of about 6 inches, compared to the 8 inches recommended by RBR. Deployment on the wire with the RBR inductive cell pointed down and positioned below the Sea-bird MicroCAT.

17.2 Mooring issues

All of the moorings at the Mid-Atlantic Ridge (MAR1, MAR3, MAR1L11, MAR1L12, MAR3L11, MAR3L12, NOG) were recovered.

- MAR1 had 2 implosions in the bottom pack of 9 glass. The ascent rate was 89 m/min.
- While MAR3 was being recovered, the wire parted between the top MicroCAT and 24" syntactic float. A second recovery line was attached and the rest of the mooring was recovered successfully.

At the western boundary, no landers were recovered for various reasons (below).

• WBADCP was recovered but the instrument was flooded.

- WBAL7 surfaced early, and was recovered to Miami by a University of Miami professor. The cause of early surfacing is not known, but both BPRs, beacon and acoustic releases were recovered.
- There was no WB4L to recover since the one from JC145 (2017) had used the new design and had been recovered on JC174 (2018) to check how well the design had worked.
- WB2L12 responded to acoustic commands but did not surface. Suspected implosions as this design (deployed on JC145) still used glass flotation (3 packs of 4 spheres + billings).
- WB4 had an implosion of 1 sphere in the bottom 10-pack of glass. The ascent rate was 83 m/min. No responses were heard from acoustic release s/n 0364.
- WB2H2 had 2 implosions on the 5-pack of glass at 3000m and 5 implosions on the 5-pack of glass at 4600m. The ascent rate was 20m/min. No e-mail was noted from beacon IMEI 300234061662220 (s/n C02-052).
- WB2 had some instances of shredding on the plastic jacked of the wire (around 200m). Figure 17.2.



Figure 17.2 Showing shredding of the plastic jacket on the wire at WB2 around 200m.

17.3 Instrument problems

17.3.1 ABC Fluxes instruments

For problems with the Contros Hydro-C pCO₂, SeaBird Deep SeapHOx and McLane RAS instruments please refer to the individual Sections (12, 13 and 14) on these instruments.

17.3.2 RAPID instruments

On MAR3, the S4 current meter, s/n 35612577, would not talk. RCM11 current meters on MAR3 (and generally) had incorrect temperature and salinity.

On NOG, the Norteks had pressure drift and incorrect pressure readings.

The PIES that was deployed at MAR1 on JC174 returned sensible travel times, but no pressure or temperature records.

On MAR1, the RCM11 current meter at 1500m (s/n 507) stopped early on 30 Jan 2020. The microcat s/n 6828 was recovered with a missing end cap (flooded).

On WB6 the salinity records were unusual. In particular, without correction of salinity values, it appears that there is a non-monotonic salinity profile between 4800 - 5500m.

On WB4, one Nortek stopped early (s/n 6743 at 2000m, stopped on 22 Dec 2020).

On WBH2, several MicroCAT ODOs (s/n 12832, 12907, 3628) potentially suffered from oxygen drift.

On WB2, an inductive mooring, three of the MicroCAT IMPs stopped early: s/n 4800, 4797 and 4799 (stopping 9 July 2020, 19 August 2020 and 2 August 2020, respectively). The longer deployment and extra battery power required for inductive communications could have contributed to the stoppage. Initially, data could not be downloaded and when batteries were reinstalled, the instruments had forgotten the date/time and settings. However, data were not overwritten and were able to be downloaded by using an end samplenum that was large enough to encompass the full record.

17.3.3 Calibration casts

As per the usual practice, MicroCATs were caldipped prior to deployment and after deployment. These were used to determine which MicroCATs to deploy on which moorings and at what depths. Criteria used were that conductivity offsets at the deepest stop (from the primary sensor on the CTD) were less than 0.02 mS/cm, temperature offsets were less than 0.005, and pressure offsets were less than 5 dbar at the deployment depth. Additionally, I discarded instruments that showed unusual pressure variability at bottle stops, and

Unusual conductivity behaviour. Several instruments were redipped on DY129 that had previously been dipped on JC192 in March 2020. Of these, most of the offsets relative to the calibration casts were stable, apart from s/n 11744 which was out-of-spec on JC192 (conductivity high by +0.08 mS/cm) but in spec on DY129.

Upon further investigation by Darren Rayner, it appears that MicroCAT s/n 11744 was previously paired with an ODO s/n 12963 on EB1_15_2018 at 250m. Comparing the conductivity between s/n 11744 and the ODO 12963 (Figure 17.3), there appears to be some anomalous drift towards elevated values around February – May 2019. The offset between the two then recovers towards 11744 being mildly elevated relative to 12963 through January 2020. At the end of the deployment, the two instruments appear to be reading the same values. This behaviour does not match expectations for conductivity cells: that they may have unusually low values when biological material gets stuck in the cell, or otherwise suffer from drift which is linear with time.

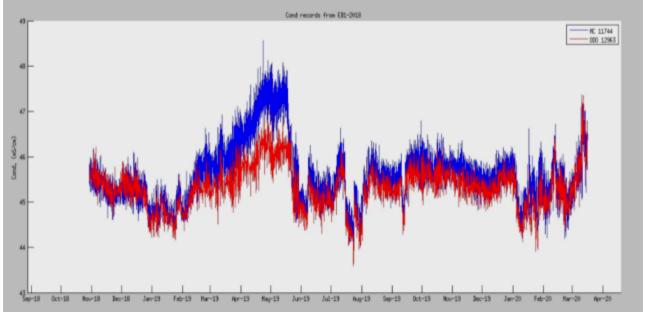


Figure 17.3 Conductivity record from two microcats: 11744 and ODO 12963. Note the period around Feb – mid-May 2019 when the MicroCAT (blue) is elevated relative to the ODO (red). This offset then reduces in mid-May 2019, and appears to decrease to negligible levels by the end of the deployment (April 2020).

17.3.4 WBA Landers – deployment history (up till Dec 2020)

Lander	Deployed	Cruise	Lat. (°N)	Lon. (°W)	Recovered	Cruise
WBAL1	03/04/10	OC459	26.5250	76.8761	29/02/12	RB1201
WBAL2	30/04/11	KN200-	26.5262	76.8759	21/11/12	D382
		4				
WBAL3	29/02/12	RB1201	26.5223	76.8760	03/05/14	JC103
WBAL4	22/11/12	D382	26.5247	76.8760	04/05/14	JC103
WBAL5	04/05/14	JC103	26.5364	76.8732	Not	Attempted
					recovered	on JC145
WBAL6	24/11/15	DY039	26.5268	76.8756	Buoyancy	n/a
					surfaced	
					25/01/16.	
					Lander still	
					in position	
					and not	
					recovered.	
WBAL7	28/03/17	JC145	26.5377	76.8666	Surfaced	n/a
					05/08/20	
					and	
					recovered to	
					Bahamas	
WBAL8	19/11/18	JC174	26.5243	76.8667	Still in	n/a
					water	

Deployment details

Table 17.1 WBA lander Deployment details.

Design changes

- The design of WBAL1 used 2 x 4-packs of glass with a Billings and pickup float. Subsequent designs have all increased the buoyancy to use 3 x 4-packs of glass.
- A stainless steel frame was used for landers from WBAL5 onwards.
- A 600kg anchor was used for WBAL1 WBAL4 and a 1200kg anchor was used from WBAL5 onwards (except WBAL6 which reverted back to 600kg).
- All buoyancy was separated using polyprop rope until WBAL7 where it was changed to using chain throughout (except the pickup line).
- At some point a layer of plastic was inserted between the lander frame and the anchor weight, but I do not have details of which landers had it and which didn't. This was in response to a suggestion that breakdown of the paint and corrosion of the frame was causing the lander to be "glued" down to the anchor.

Problems recorded

WBAL1 – nothing untoward noted apart from moderate fouling on the lander frame

WBAL2

- BPR records show jumps where lander appears to move downslope to slightly deeper water it was proposed that this was possibly due to an underweight anchor, hence the increase to 1200kg after this was seen in the recovered data.
- The frame had severe corrosion and the releases almost slipped out of the frame when pulling the lander from the water. It looks like this was accelerated by the mild steel frame being in contact with stainless steel bolts used in the clamps. Landers deployed on this cruise had a safety line added to secure the frame to the bracket at the top of the releases in case the clamps failed again. Plastic bushing has been used in landers deployed after this cruise.
- There was significant crevice corrosion on the acoustic releases in another lander recovered on the same cruise. This was seen where the brackets clamped tight against the pressure housing.

WBAL3

- The lander would not surface initially despite firing both releases. It was given up as lost and the cruise continued. The lander then surfaced 15 hours later and was recovered. It is thought that whatever was the frame down was freed when the tide changed and exerted different forces on the frame.
- Inspection of the bottom of the tripod frame showed strong corrosion of the anchor/frame base with the blistering paint and rust probably providing sufficient force to hold the frame to the anchor despite the releases having let go. Jamming of the releases or biofouling cannot be ruled out though.
- Corrosion almost caused the lander frame to slip off the releases as recovered to the ship (this lander was deployed on the cruise before WBAL2 was recovered, so the mitigation safety line had not been added).
- There was a large amount of corrosion staining around the join between the release pressure case and hook plate. The corrosion scrubs off the stainless releases, but significant crevice corrosion occurred on the face of the hook plate inside of the staining

WBAL4

• This was recovered 18 months early due to corrosion concerns having seen WBAL3 and previously WBAL2. Corrosion was less than on WBAL3, but it had been in the water for 6 months less time.

• The release link jammed in the jaws of one release meaning the other had to be fired too. This jamming of the link was only apparent once the mooring had surfaced and was recovered to the deck. A slight pull was enough to free the link as the release had operated correctly. This problem could have been worsened by the relatively small amount of buoyancy on the lander moorings meaning there is little tension on the release link, whereas the larger moorings have more upwards pull to free the link when the release is triggered. Beveled edges were introduced to the release links for all subsequent moorings and cruises.

WBAL5 – The lander did not leave the seabed despite both releases being fired with confirmation received by the deck unit. There have been no messages received from the beacons. This lander was deployed on the same cruise that WBAL4 was recovered, so it may not have had the bevelled-edge release links.

WBAL6 – The buoyancy from the lander surfaced two months after deployment. The frame was confirmed to still be at the deployment position on the subsequent cruise. Photos of the recovered rope end are inconclusive (see below, Figure 17.4)



Figure 17.4 Recovered rope end from WBAL6.

WBAL7 – the whole lander (buoyancy and frame) was recovered to Abaco by small boat. Photos appear to show one of the releases has been triggered (see photo below, Figure 17.5). The cause of the release was down to release s/n 822 moving ¹/₄ turn and releasing the lander from the ocean floor. The releases did not respond when tested on board the ship. And further testing will be conducted back at NOC. There were no messages from the Argos beacon but the lander was found adrift by a passing fishing boat near the Pelican Sea Reserve off Abaco.



Figure 17.5 Photo of WBAL7 lander frame as recovered by a University of Miami professor.

Different failure modes/problems

- 1. Corrosion of mild steel frames should now be mitigated by using super-duplex frames
- 2. Non-surfacing of lander cause unknown and could be through corrosion, fouling, release link jamming, loss of buoyancy (either through ropes breaking or buoyancy imploding) or something not thought of. All of these except fouling and the unknown have been addressed in subsequent deployments.
- 3. Disconnection of buoyancy from frame it is unclear how the rope failed, but this should now be mitigated by using chain instead
- 4. Unintended opening of the release hook I think the 3 possible causes here are 1. The unit mistakenly interpreted acoustic noise as the arm and release command; 2. The release was inadvertently triggered by the right commands sent by a third party using a compatible deck unit; 3. The hook was incorrectly set, but held for over 3 years; 4. The hook mechanism failed through corrosion –we need to see the releases to check this further.

Mooring	Deployment cruise	Deployment data	Recovery date	Recovery start time (UTC)	Recovery duration
nog	jc174	2018-11-04	2020-12-19	16:31	02:07
mar3	jc174	2018-11-04	2020-12-19	10:22	05:08
mar3L11	jc145	2017-03-15	2020-12-18	17:11	01:31
mar3L12	jc174	2018-11-04	2020-12-19	08:54	01:20
mar1	jc174	2018-11-08	2020-12-22	10:15	05:04
mar1L11	jc145	2017-03-18	2020-12-21	13:18	01:19
mar1L12	jc174	2018-11-06	2020-12-21	14:41	01:24
marP1	jc174	2018-11-07	2020-12-22	05:37	02:20
mar0	jc174	2018-11-09	2020-12-23	10:30	01:54
wb6	jc174	2018-11-14	2020-12-17	17:28	02:23
wb4	jc174	2018-11-18	2021-01-01	12:26	04:48
wb4112	jc145	2017-04-02		Recovered on JC174	
wbh2	jc174	2018-11-20	2021-01-03	12:00	04:59*
wb2	jc174	2018-11-23	2021-01-04	12:56	02:38
wb2112	jc145	2017-03-29	2021-01-04	Not recovered	
wb2m	jc174	2018-11-22	2021-01-05	10:12	03:38
wb1	jc174	2018-11-24		Recovered September 2019	
wbadcp	jc174	2018-11-19	2021-01-04	18:10	01:00
wbal7	jc145	2017-03-28		Recovered August 2020	

-		•				
	'ahla 1777 Mic	oring recover	vtahla Imnlar	led glass and slov	v accont is in	dicatod by ?*?
			y tabit. Impiot	icu giass anu siuv	v ascent is m	ultallu Dy .
			/ ⊥	0		•

Mooring	Latitude	Longitude	Depth (m)	Fallback (m)	Date	Time anchor drop	Deploy- ment duration
wb4	26° 27.04	75° 43.54	4692	614	2021-01-02	20:02	05:52
wb4l14	26° 28.47	75° 42.81	4690	427	2021-01-01	18:10	00:05
wbh2	26° 28.79	76° 37.61	4740	165	2021-01-03	21:42	03:01
wb2	26° 31.00	76° 46.44	3916	302	2021-01-05	18:39	03:57
wb2114	26°30.21	76° 44.62	3888	59	2021-01-04	20:39	00:07
wb1	26° 29.85	76° 48.93	1401	153	2021-01-07	16:12	02:03
wbadcp	26° 31.80	76° 52.05	566	56	2012-01-06	20:11	00:06
wbal9	26° 32.29	76° 51.98	602	15	2012-01-06	20:57	00:06

Table 17.3 Mooring deployment table.

CAST		MICROCAT	
NO.	Allocated	S/N	COMMENT (C in mS/cm, P in dbar, T in °C)
	WB2	3225	OK.
		3228	T off by +0.003. P off by +12.5 dbar at bottom
		3248	C high (0.025). P off by -13.0 dbar at bottom
	WB1	3270	OK. P off by -20.4 dbar at bottom. OK for P<850
		3271	Sample rate was 1 min. Redip
		3910	Sample rate was 1 min. Redip
		4549	C high (+0.05). Don't like how pressure looks at stops.
	WB4	4719	OK.
	WB4	5246	OK. P off by -18.4 dbar at bottom. OK for P<1000dbar
~	WB4	5762	OK. P off by +9.9 dbar at bottom OK at 1100 dbar
CAST 3	WB4	5763	OK. P off by +9.9 dbar at bottom
CA		5784	OK. P off by +9.5 dbar at bottom
		5789	OK. P off by 10.9 dbar at bottom
	WB1	6121	OK
		6127	OK. P OK at depth
	WB4	6323	OK
	WB4	6326	OK
	WB1	6335	OK. P off by -11.1 at bottom. OK for P<1500
		6805	OK. P off by +9.5 dbar at bottom
	WB4	6819	C high (0.022). Use if necessary. P off by -14.7 dbar at bottom.
	WB1	6822	OK
		6830	OK. P variable.
	WB4	7363	C borderline (0.021).
	WB4	11424	OK
	WB2	3282	OK. P off by -6.8 dbar at bottom. Ok for $P \le 2000$
	WB4	4464	OK. P off by -10.6 dbar at bottom. Don't like P behaviour shallow.
4	WB1	4471	OK. P off by +17.4 dbar at bottom
CAST 4	WBH2	4712	OK. P off by +9.9 dbar at bottom
	WB4	4713	C high (0.026). P off by +14.6 at bottom. Pair with ODO.
	WB2	4717	OK. P off by $+7.9$ dbar at bottom. OK for P<=3000
	WB1	4720	OK. P off by +9.8 dbar at bottom

WB4 5978 OK. P off by +7.9 dbar at bottom. Don't like P behaviour shallow. WB2 5981 OK. P off by -6.4 dbar at bottom. OK for P<=380 WB2 5982 OK WB2 5987 Redip. 7469 OK, but probably needed new battery pack. WB1 10543 OK WB1 10555 C low (-0.022), use if necessary. WB1 12833 OK WB1 12963 OK WB4 12965 OK WB4 12966 OK WB4 12966 OK WB4 12966 OK WB4 12968 Flooded WB1 12998 OK. P off by +9.4 dbar at bottom WB4 14147 OK. P off by +7.7 dbar at bottom WB4 14147 OK. P off by +8.3 dbar at bottom WBH2 3215 OK. P off by +8.3 dbar at bottom WBH2 3911 C high (+0.023) at bottom. P off by +10.9 dbar at bottom. P variability at 100 dbar stop. WB2 3913 OK. P off by -8.2	
WB2 5981 OK. P off by -6.4 dbar at bottom. OK for P<=380 WB2 5982 OK 5987 Redip. 7469 OK, but probably needed new battery pack. WB1 10543 OK WB1 10555 C low (-0.022), use if necessary. WB1 12833 OK WB1 12963 OK WB4 12965 OK WB4 12966 OK WB1 12998 OK. P off by +9.4 dbar at bottom WB1 12998 OK. P off by +7.7 dbar at bottom WB4 14147 OK. P off by +7.7 dbar at bottom WB42 20253 OK WB42 3215 OK. P off by +8.3 dbar at bottom WB42 3911 bottom. P variability at 100 dbar stop. WB2 3913 OK WB2 3913 OK	
WB2 5982 OK 5987 Redip. 7469 OK, but probably needed new battery pack. WB1 10543 OK WB1 10543 OK WB1 10555 C low (-0.022), use if necessary. WB1 12833 OK WB1 12963 OK WB1 12963 OK WB4 12965 OK WB4 12966 OK WB1 12968 Flooded WB1 12998 OK. P off by +9.4 dbar at bottom 14116 OK. WB4 WB4 14147 OK. P off by +7.7 dbar at bottom WB42 20253 OK WB42 3215 OK. P off by +8.3 dbar at bottom WB42 3215 OK. P off by +8.3 dbar at bottom WB42 3911 bottom. P variability at 100 dbar stop. WB2 3913 OK WB2 3913 OK	
WB2 5982 OK 5987 Redip. 7469 OK, but probably needed new battery pack. WB1 10543 OK WB1 10543 OK WB1 10555 C low (-0.022), use if necessary. WB1 12833 OK WB1 12963 OK WB1 12963 OK WB4 12965 OK WB4 12966 OK WB1 12968 Flooded WB1 12998 OK. P off by +9.4 dbar at bottom 14116 OK. WB4 WB4 14147 OK. P off by +7.7 dbar at bottom WB42 20253 OK WB42 3215 OK. P off by +8.3 dbar at bottom WB42 3215 OK. P off by +8.3 dbar at bottom WB42 3911 bottom. P variability at 100 dbar stop. WB2 3913 OK WB2 3913 OK	
5987 Redip. 7469 OK, but probably needed new battery pack. WB1 10543 OK WB1 10544 OK WB1 10555 C low (-0.022), use if necessary. WB1 12833 OK WB1 12963 OK WB4 12965 OK WB4 12966 OK WB1 12968 Flooded WB1 12998 OK. P off by +9.4 dbar at bottom WB1 12998 OK. P off by +9.4 dbar at bottom WB1 12998 OK. P off by +9.4 dbar at bottom WB1 12998 OK. P off by +9.4 dbar at bottom WB1 12998 OK. P off by +9.4 dbar at bottom WB2 20253 OK WB4 14147 OK. P off by +8.3 dbar at bottom WB12 3215 OK. P off by +8.3 dbar at bottom. WB2 3913 OK WB2 3913 OK	
7469 OK, but probably needed new battery pack. WB1 10543 OK WB1 10544 OK WB1 10555 C low (-0.022), use if necessary. WB1 12833 OK WB1 12963 OK WB4 12965 OK WB4 12966 OK WB4 12966 OK WB1 12998 OK. P off by +9.4 dbar at bottom WB1 12998 OK. P off by +9.4 dbar at bottom WB1 12998 OK. P off by +7.7 dbar at bottom WB4 14147 OK. P off by +7.7 dbar at bottom WB4 20253 OK WBH2 3215 OK. P off by +8.3 dbar at bottom WBH2 3215 OK. P off by +8.3 dbar at bottom. P off by +10.9 dbar at bottom. P variability at 100 dbar stop. WB2 3913 OK WB2 3913 OK	
WB1 10543 OK WB1 10544 OK WB1 10555 C low (-0.022), use if necessary. WB1 12833 OK WB1 12963 OK WB1 12963 OK WB4 12965 OK WB4 12966 OK WB1 12988 Flooded WB1 12998 OK. P off by +9.4 dbar at bottom 14116 OK. WB4 WB4 14147 OK. P off by +7.7 dbar at bottom WB4 20253 OK WB42 20253 OK WB42 3215 OK. P off by +8.3 dbar at bottom WB42 3215 OK. P off by +8.3 dbar at bottom WB2 3913 OK WB2 3913 OK	
WB1 10544 OK WB1 10555 C low (-0.022), use if necessary. WB1 12833 OK WB1 12963 OK WB4 12965 OK WB4 12966 OK WB4 12966 OK WB4 12968 Flooded WB1 12998 OK. P off by +9.4 dbar at bottom 14116 OK. WB4 14147 OK. P off by +7.7 dbar at bottom WB42 20253 OK WBH2 3215 OK. P off by +8.3 dbar at bottom WBH2 3215 OK. P off by +8.3 dbar at bottom. WB2 3913 OK WB2 3913 OK	
WB1 10555 C low (-0.022), use if necessary. WB1 12833 OK WB1 12963 OK WB4 12965 OK WB4 12966 OK WB1 12996 Flooded WB1 12998 OK. P off by +9.4 dbar at bottom WB1 12998 OK. P off by +9.4 dbar at bottom WB1 12998 OK. P off by +7.7 dbar at bottom WB4 14116 OK. WB4 14147 OK. P off by +7.7 dbar at bottom WB42 20253 OK WBH2 3215 OK. P off by +8.3 dbar at bottom C high (+0.023) at bottom. P off by +10.9 dbar at bottom. P variability at 100 dbar stop. 3911 WB2 3913 OK OK. P off by -8.2 dbar at bottom. Ok for P<=350	
WB1 12833 OK WB1 12963 OK WB4 12965 OK WB4 12966 OK 12968 Flooded WB1 12998 WB4 14116 OK. P off by +9.4 dbar at bottom WB4 14147 OK. P off by +7.7 dbar at bottom WB42 20253 OK P off by +8.3 dbar at bottom WB12 3215 OK. P off by +8.3 dbar at bottom. WB2 3911 WB2 3913 OK. P off by -8.2 dbar at bottom. Ok for P<=350	
WB4 12965 OK WB4 12966 OK 12968 Flooded WB1 12998 OK. P off by +9.4 dbar at bottom 14116 OK. WB4 14147 OK. P off by +7.7 dbar at bottom WB4 14147 OK. P off by +7.7 dbar at bottom WB42 20253 OK WBH2 3215 OK. P off by +8.3 dbar at bottom C high (+0.023) at bottom. P off by +10.9 dbar at bottom. P variability at 100 dbar stop. WB2 WB2 3913 OK OK. P off by -8.2 dbar at bottom. Ok for P<=350	
WB4 12966 OK 12968 Flooded WB1 12998 OK. P off by +9.4 dbar at bottom 14116 OK. WB4 14147 OK. P off by +7.7 dbar at bottom WB4 14147 OK. P off by +7.7 dbar at bottom WB42 20253 OK WBH2 3215 OK. P off by +8.3 dbar at bottom WBH2 3215 OK. P off by +8.3 dbar at bottom WBH2 3911 Ottom. P variability at 100 dbar stop. WB2 3913 OK OK. P off by -8.2 dbar at bottom. Ok for P<=350	
12968 Flooded WB1 12998 OK. P off by +9.4 dbar at bottom 14116 OK. WB4 14147 OK. P off by +7.7 dbar at bottom WB42 20253 OK WBH2 3215 OK. P off by +8.3 dbar at bottom WBH2 3215 OK. P off by +8.3 dbar at bottom WBH2 3215 OK. P off by +8.3 dbar at bottom WBH2 3215 OK. P off by +8.3 dbar at bottom. WB2 3911 C high (+0.023) at bottom. P off by +10.9 dbar at bottom. P variability at 100 dbar stop. WB2 3913 OK OK. P off by -8.2 dbar at bottom. Ok for P<=350	
WB1 12998 OK. P off by +9.4 dbar at bottom 14116 OK. WB4 14147 OK. P off by +7.7 dbar at bottom WB42 20253 OK WBH2 3215 OK. P off by +8.3 dbar at bottom WBH2 3215 OK. P off by +8.3 dbar at bottom WBH2 3215 OK. P off by +8.3 dbar at bottom WBH2 3911 C high (+0.023) at bottom. P off by +10.9 dbar at bottom. P variability at 100 dbar stop. WB2 3913 OK OK. P off by -8.2 dbar at bottom. Ok for P<=350	
14116 OK. WB4 14147 OK. P off by +7.7 dbar at bottom WBH2 20253 OK WBH2 3215 OK. P off by +8.3 dbar at bottom WBH2 3215 OK. P off by +8.3 dbar at bottom WBH2 3215 OK. P off by +8.3 dbar at bottom WBH2 3911 OK high (+0.023) at bottom. P off by +10.9 dbar at bottom. P variability at 100 dbar stop. WB2 3913 OK OK. P off by -8.2 dbar at bottom. Ok for P<=350	
WB414147OK. P off by +7.7 dbar at bottomWBH220253OKWBH23215OK. P off by +8.3 dbar at bottomWBH23215OK. P off by +8.3 dbar at bottom. P off by +10.9 dbar at bottom. P variability at 100 dbar stop.WB23913OKWB23913OK.OK. P off by -8.2 dbar at bottom. Ok for P<=350	
WBH2 20253 OK WBH2 3215 OK. P off by +8.3 dbar at bottom WBH2 3215 OK. P off by +8.3 dbar at bottom C high (+0.023) at bottom. P off by +10.9 dbar at bottom. P variability at 100 dbar stop. WB2 3913 OK. P off by -8.2 dbar at bottom. Ok for P<=350	
WBH2 3215 OK. P off by +8.3 dbar at bottom C high (+0.023) at bottom. P off by +10.9 dbar at bottom. P variability at 100 dbar stop. WB2 3913 OK WB2 0K. P off by -8.2 dbar at bottom. Ok for P<=350	
WB2Chigh (+0.023) at bottom. P off by +10.9 dbar at bottom. P variability at 100 dbar stop.WB23913OKOK. P off by -8.2 dbar at bottom. Ok for P<=350	
3911 bottom. P variability at 100 dbar stop. WB2 3913 OK OK. P off by -8.2 dbar at bottom. Ok for P<=350	
WB2 3913 OK OK. P off by -8.2 dbar at bottom. Ok for P<=350	
OK. P off by -8.2 dbar at bottom. Ok for P<=350	
)
WB2 5255 WB2 5243 OK	
WB25245CLWBH25767OK. P off by +6.3 dbar at bottom	
WB125776OK. P variability at shallow stops (100 dbar).	
WB2 57782 OK. P off by +7.0 at bottom. OK for P<=3500	
WB2 5983 OK	
WB2 5983 OK 6117 C high temporarily (0.13). Redip.	
WBH2 6120 OK. P off by -9.5 dbar at bottom	
WB2 6126 OK. P off by -6.8 dbar at bottom. OK for P <=350	0
WB2 6798 OK	
WB4 6800 OK	
WB4 6801 OK. P off by 7.9 dbar at bottom	
WBH2 6804 C is borderline (+0.02). P variability at 100 dbar s	op.
WB2 6808 OK. P off by -5.4 dbar at bottom	
WB2 6814 OK. P variability at shallow stops (100 dbar)	

	WBH2	6824	OK			
	WB4	6826	OK. P off by +8.5 dbar at bottom			
			OK. P off by -8.3 dbar at bottom. A lot of P			
		6836	variability at shallow stops (100 dbar).			
	WBH2	20254	OK			
	WBH2	20255	C low (-0.025) at bottom. Pair with 37.			
	WB1	3220	OK. P off by -6.5 dbar at bottom			
CAST 6 (3500 m)		3221	C low (-0.08).			
350		3239	C high (+0.034)			
L 6 (4066	C low (-0.05).			
AST	WB1	4068	OK			
Ŭ	WB1	4071	OK			
		4072	C high (+0.027)			
	WB4	3214	OK. P off by +10.7 dbar at bottom			
		3219	P off by +39.9 dbar at bottom.			
		3233	C low (-0.05). P off by $+11.2$ dbar at bottom.			
	WBH2	3251	P off by +6.5 dbar at bottom. P variable at 150 m stop.			
		3254	C high (+0.04). P variable at 150m stop.			
		2257	C high (0.07). P off by $+11.5$ at bottom. P variable a 150m stop			
		3257	150m stop.			
		3264	C high (+0.07). P off by -12.4 dbar at bottom.			
	WB4	3265	P off by +7.1 dbar at bottom. P variable at 150m stop.			
		3483	C high $(+0.03)$. P off by -15.2 dbar at bottom.			
5			C high $(+0.07)$. P off by -13.1 dbar at bottom			
CAST 7		3904	C low (-0.04).			
CA		3912	C low (-0.05)			
		3916	Flooded.			
	WB2	3928	OK. P off by +6.6 dbar at bottom			
	WB2	3934	OK			
		4180	C high (0.05), P off +8.7 dbar at bottom.			
	WB2	4305	OK			
		4307	P off by +15.1 dbar at bottom			
		1507				
		5484	Stopped and re-started (low batt?). P variable at 150m bottle stop.			
	WB2	5768	OK.			
	WB4	5773	P off by +7.4 dbar at bottom			
	WBH2	5779	C high (+0.022), use if necessary.			
	WBH2	6840	P off by +5.7 dbar at bottom			
CAST 8		3207	C low (-0.055). P off by $+11.7$ dbar at bottom.			
× ×		3209	OK			

		3268	P of by +9.0 dbar at bottom
		3280	P off by +9.3 dbar at bottom
		4306	OK
		5987	OK. P off by +9.2 dbar at bottom
		6117	C variable.
		6123	C high (0.024).
		6128	OK
		6137	ОК
		6322	C low (-0.023)
		6325	ОК
		6333	ОК
	WB4	12834	ОК
	WB4	12835	ОК
		12901	C broken +4.39
		12902	OK.
		12908	C high (0.067)
	WB4	12910	OK
		12911	C high (+0.030)
		13000	C high (+0.089)
		3213	P off by +20.3 dbar at bottom
		3216	P off by +19.6 dbar at bottom
		3230	C high (+0.022). P off by +5.2 dbar at bottom.
		3244	C high (+0.031). P off by +20.9 dbar at bottom.
		3249	C high (+0.066). P off by -11.4 dbar at bottom.
		3252	P off by +9.4 dbar at bottom. P variable at stops < 1000m.
_		3271	Sample rate was set to 10 sec, but instrument did 1 min till at the surface. Redip with fresh batts.
T 1.		3277	ОК
CAST 11		3910	Data file missing. Redip.
0		3933	OK
		5484	C high (+0.059). P off by +10.3 dbar at bottom. P variable at stops < 400 m.
		5780	C high (+0.028).
		5785	T low (-0.0029). P off by +8.6 dbar at bottom.
		6815	P off by -7.0 dbar at bottom. P variable at stops < 1000 m.
		6820	P off by +5.5 dbar at bottom.
		6825	OK
		10519	ОК

	1		
		10547	OK
		12903	C way off (-32.7). P off by +5.5 dbar at bottom.
		14114	OK
		14115	C high (+0.027).
		14148	C high (+0.043). P off by +5.2 dbar at bottom.
	WB2	100255	T high (0.005)
	WB2	100269	T high (0.005)
	WB2	100266	T high (0.005)
	WB2	100268	T high (0.003)
		100259	T low (-0.001)
14	WB2	100272	T high (0.003)
CAST 14		100273	OK
C_{I}	WB2	100274	T high (0.001)
	WB2	100275	T high (0.005)
	WB2	100277	T high (0.005)
	WB2	100279	T high (0.004)
	WB2	100265	No cast was recorded
	WB2	203219	Need software to compare.
15		4060	C is high (+0.094). Pressure is off by +6.2 dbar at bottom.
CAST 15		4062	C is high (+0.035). Pressure is off by $+10.6$ dbar at bottom.
		4070	C is high (+0.062).
		3255	P is off by +7.0 dbar at bottom.
		3900	P is off by -5.4 dbar at bottom.
		4178	OK
		4461	OK
		4475	P is off by +5.1 dbar at bottom. OK at deployment depth.
9		4710	C is high (+0.023). P is off by +9.3 dbar at bottom / 8.0 dbar at deployment depth.
CAST 16		4797	P is off by -9.2 dbar at bottom. OK at deployment depth.
C C		4799	OK
		4800	P is off by -7.8 dbar at bottom. OK at deployment depth.
		5989	OK
		5991	ОК
		5992	ОК
		5993	P is off by -7.8 dbar at bottom. OK at deployment depth.

	6802	ОК
	7361	C is high (+0.031).
	7362	ОК
	7470	ОК
	10517	ОК
	10520	ОК
	10545	Not setup or dipped.
	10546	Not setup or dipped.
	12832	Not setup or dipped.
	12907	Not setup or dipped.
	12999	Not setup or dipped.
	3271	P off by +8.1 dbar at bottom.
	3893	C high (+0.077). P variable at stops < 400 m.
	3910	C high (+0.10). P off by -9.6 dbar at bottom.
	3916	Not dipped. Was flooded on first caldip.
	4472	C high ($+0.051$). P off by $+12.3$ dbar at bottom.
	5238	Instrument not found onboard.
	5245	C low (-0.043). P off by -8.6 dbar at bottom. P variable at stops < 1000 m.
	5247	C high (+0.031). P off by +20.0 dbar at bottom. P variable at stops < 1000m.
	5485	C high (+0.045). P off by +5.3 dbar at bottom. P variable at stops < 400m.
	5765	P off by 11.7 dbar at bottom.
ST 18	5770	T high by 0.01. P off by -9.7 dbar at bottom. P variable at stops < 400m.
CAST	5772	C low (-0.061). P off by -10.1 dbar at bottom. P variable at stops < 400m.
	5783	C low (-0.044). P off by -9.7 dbar at bottom. P variable at stops < 1000m.
	6112	C low (-0.064). P variable at stops < 400m.
	6115	C low (-0.092).
	6799	OK
	6810	C high (+0.036). P off by +9.7 dbar at bottom.
	6817	C low (-0.059).
	6821	C high (+0.028).
	6831	C low (-0.07). P off by +8.6 dbar at bottom.
	7468	C low (-0.034).
	7681	OK
	11744	OK
	12968	Not dipped. Was flooded on first caldip.

	407	0 C high (+0.047). P off by +7.5 dbar at bottom
	446	2 C low (-0.082).
19	1054	5 OK
CAST	1054	6 OK
CA	1283	2 OK
	1290	7 OK
	1299	9 OK

Table 17.4 Calibration casts, instrument serial numbers and notes on calibration checks.

	Nominal	Inst.	Serial	Mean pressure			No.	
Mooring	depth (m)	code	number	(dbar)	Start date	End date	records	Comments
mar3_13_2018	50	337	3910	27.6	04/11/2018	19/12/2020	18618	P drift (reduction) of 4 dbar
mar3_13_2018	100	337	4549	69.6	04/11/2018	19/12/2020	18618	P drift (reduction) of 7 dbar
mar3_13_2018	175	337	6819	154.2	04/11/2018	19/12/2020	18608	P drift (reduction) of 5 dbar
mar3_13_2018	250	337	5246	230.5	04/11/2018	19/12/2020	18618	P drift (reduction) of 5 dbar
mar3_13_2018	325	337	3248	305.9	04/11/2018	19/12/2020	18618	P drift (reduction) of 5 dbar
mar3_13_2018	400	337	3271	382.7	04/11/2018	19/12/2020	18618	P drift (reduction) of 4 dbar
mar3_13_2018	600	337	5762	585.4	04/11/2018	19/12/2020	18618	P drift (reduction) of 5 dbar, then a sharp increase around Oct 1, 2020 - moved on wire?
mar3_13_2018	800	337	5763	800.4	04/11/2018	19/12/2020	18618	P drift ~ 3 dbar
mar3_13_2018	1000	337	7363	998.5	04/11/2018	19/12/2020	18618	P drift ~ 3 dbar
mar3_13_2018	1200	337	6323	1202.3	04/11/2018	19/12/2020	18618	P drift ~ 3 dbar
mar3 13 2018	1500	310	516	1512.6	04/11/2018	19/12/2020	9308	Some problems with P. Values shallower than 1511.5 dbar are truncated. Salinity wrong
mar3_13_2018	1600	337	4719	1611.5	04/11/2018	19/12/2020	18618	P drift ~ 3 dbar
mar3_13_2018	2000	337	6127	2014.4	04/11/2018	19/12/2020	18618	ОК
mar3_13_2018	2500	337	11424	2508.2	04/11/2018	19/12/2020	18618	ОК
mar3_13_2018	3000	337	6830	3030.3	04/11/2018	19/12/2020	18618	S shaped pressure drift
mar3_13_2018	3500	337	6822	3544.5	04/11/2018	19/12/2020	18618	OK
mar3_13_2018	4000	337	6805	4075.2	04/11/2018	<u>19/12/2020</u> 19/12/2020	18618	Exponential pressure increase of 5 dbar in the first 5 months OK
mar3_13_2018 mar3_13_2018	4500	337 337	6121 6326	4581.4 5101.9	04/11/2018 04/11/2018	19/12/2020	18618 18618	OK OK
mar3_13_2018 mar3_13_2018	5000	302	35612577	5101.9	04/11/2018	19/12/2020	18018	Instrument would not talk

	N T • 1	T (G • 1	Mean			N	
Mooring	Nominal depth (m)	Inst. code	Serial number	pressure (dbar)	Start date	End date	No. records	Comments
mar3l11_11_2017	5039	465	56	5136.4	15/03/2017	16/12/2020	32925	ОК
mar3l11_11_2017	5039	465	426	5137	15/03/2017	16/12/2020	32925	OK
Mooring	Nominal depth (m)	Inst. code	Serial number	Mean pressure (dbar)	Start date	End date	No. records	Comments
mar3l12_12_2018	5039	465	59	5207.3	05/11/2018	19/12/2020	18590	OK
mar3l12_12_2018	5039	465	38	5208.2	05/11/2018	19/12/2020	18590	OK
Mooring	Nominal depth (m)	Inst. code	Serial number	Mean pressure (dbar)	Start date	End date	No. records	Comments
nog_2018	2900	370	6765	2924.2	04/11/2018	19/12/2020	37240	P drift of +36 dbar
10g_2018	3000	370	9956	2153.1	04/11/2018	19/12/2020	37240	P wrong.
nog_2018	4250	337	3911	4287.9	04/11/2018	19/12/2020	18620	Exponential P drift of +7 dbar in the first 3 months. Salinity noisy.
Mooring	Nominal depth (m)	Inst. code	Serial number	Mean pressure (dbar)	Start date	End date	No. records	Comments
mar1p1_1_2018	5200	316	136	0	07/11/2018	22/12/2020	111672	TT ok. No P or T.
Mooring	Nominal depth (m)	Inst. code	Serial number	Mean pressure (dbar)	Start date	End date	No. records	Comments
mar1_13_2018	50	375	2002					ABC instruments
mar1_13_2018	50	337	3257	40.4	08/11/2018	22/12/2020	18591	Pressure shoals by 5 dbar. Salinity drop on 27/Jan/2020 at 04:00. Looks questionable until 4/Sep/2020 at 19:30
mar1_13_2018	50	348	1114001					ABC instruments
	100	337	3264	86.1	08/11/2018	22/12/2020	18591	Pressure shoals by 5 dbar. Salinity dropout between 3/Aug/2019 04:00 and 9/Aug/2019 13:00

mar1_13_2018	175	337	3486	158.3	08/11/2018	22/12/2020	18591	Pressure shoals by 5 dbar
mar1_13_2018	250	337	3483	236.5	08/11/2018	22/12/2020	18591	Pressure shoals by 4 dbar. Possible S drift between 3483 and 12908.
mar1_13_2018	250	335	12908	235.6	08/11/2018	22/12/2020	4648	Pressure shoals by 4 dbar. Possible S drift between 3483 and 12908.
mar1_13_2018	325	337	5484	313.5	08/11/2018	22/12/2020	18591	Pressure shoals by 4 dbar
mar1_13_2018	400	337	3214	388.3	08/11/2018	22/12/2020	18591	Pressure shoals by 4 dbar
mar1_13_2018	400	335	12911	387.6	08/11/2018	22/12/2020	4648	Pressure shoals by 4 dbar
mar1_13_2018	600	337	3254	594.4	08/11/2018	22/12/2020	18591	Pressure shoals by 4 dbar
mar1_13_2018	600	335	12902	589.5	08/11/2018	22/12/2020	4648	Pressure shoals by 4 dbar. Oxygen dropout between 3/Sep/2019 08:30 and 16:30 and between 29/Feb/2020 04:30 and 13:00
mar1_13_2018	800	337	4307	802.1	08/11/2018	22/12/2020	18591	Pressure shoals by 3 dbar
mar1_13_2018	800	335	12901	798.6	08/11/2018	22/12/2020	4648	Pressure shoals by 3 dbar
mar1_13_2018	1000	337	5779	1004.5	08/11/2018	22/12/2020	18591	Pressure shoals by 2 dbar
mar1_13_2018	1000	335	13000	1004.4	08/11/2018	22/12/2020	4648	Pressure shoals by 2 dbar
mar1_13_2018	1200	337	3928	1211.2	08/11/2018	22/12/2020	18591	Pressure shoals by 2 dbar
mar1_13_2018	1500	335	12835	1514	08/11/2018	22/12/2020	4648	Pressue shoals by 2 dbar
mar1_13_2018	1500	310	507	1511.9	08/11/2018	30/01/2020	5375	Stopped early. Pressure looks odd. Temperature & Salinity wrong. Last current sample looks unusual.
mar1_13_2018	1600	337	5773	1616.5	08/11/2018	22/12/2020	18591	OK
mar1_13_2018	2000	337	4305	2023.5	08/11/2018	22/12/2020	18591	Pressue shoals by 1.5 dbar
mar1_13_2018	2000	335	12834	2023.4	08/11/2018	22/12/2020	4648	Pressue shoals by 1.5 dbar
mar1_13_2018	2500	337	3934	2540.4	08/11/2018	22/12/2020	18591	Pressue shoals by 1.5 dbar
mar1_13_2018	3000	337	3265	3048.4	08/11/2018	22/12/2020	18591	OK
mar1_13_2018	3500	337	5768	3559.3	08/11/2018	22/12/2020	18591	OK
mar1_13_2018	3500	335	12910	3560.1	08/11/2018	22/12/2020	4648	one has P drift of 1 dbar

mar1 13 2018	4000	337	3251	4078.2	08/11/2018	22/12/2020	18591	Initial exponential P drift of 3 dbar over 1 month
mar1 13 2018	4500	337	6828					Flooded
mar1 13 2018	5000	337	6840	5108.1	08/11/2018	22/12/2020	18591	ОК
mar1 13 2018	5100	310	515	5214.4	08/11/2018	22/12/2020	9257	Temperature & Salinity wrong.
Mooring	Nominal depth (m)	Inst. code	Serial number	Mean pressure (dbar)	Start date	End date	No. records	Comments
mar1111_11_2017	5222	465	432	5331.9	18/03/2017	21/12/2020	32971	OK. Not hourly sampling?
<u>mar1111_11_2017</u>	5222 Nominal	465 Inst.	34 Serial	5330.3 Mean pressure	18/03/2017	21/12/2020	32971 No.	Apparent nonlinear drift, but small amplitude (<1 dbar). Not hourly sampling?
Mooring	depth (m)	code	number	(dbar)	Start date	End date	records	Comments
mar1112_12_2018	5222	465	13	5326	06/11/2018	21/12/2020	18620	OK. Not hourly sampling.
mar1112_12_2018	5222	465	14	5323.9	06/11/2018	21/12/2020	18620	OK. Not hourly sampling.
Mooring	Nominal depth (m)	Inst. code	Serial number	Mean pressure (dbar)	Start date	End date	No. records	Comments
mar0_10_2018	4700	337	6325	4779.1	09/11/2018	23/12/2020	18591	ОК
mar0_10_2018	4900	337	6322	4958.9	09/11/2018	23/12/2020	18591	Low C on caldip
mar0_10_2018	5070	337	6137	5149.9	09/11/2018	23/12/2020	18591	Very slight pressure increase (1dbar)
mar0_10_2018	5250	337	6128	5333.5	09/11/2018	23/12/2020	18591	Very slight pressure increase (1dbar)
mar0_10_2018	5370	310	518	5472.3	09/11/2018	23/12/2020	9295	Pressure nil. Temperature way off (+18 deg C)
mar0_10_2018	5440	337	6123	5543.4	09/11/2018	23/12/2020	18591	Very slight pressure increase (1dbar). High C on caldip
Mooring	Nominal depth (m)	Inst. code	Serial number	Mean pressure (dbar)	Start date	End date	No. records	Comments

					1			
wb6 11 2018	4800	337	6333	4845.7	14/11/2018	27/12/2020	18564	Large knockdown (50m) in Nov 2019. Salinity is lower than s/n 3280?
wb6 11 2018	4975	337	3280	5032.9	14/11/2018	27/12/2020	18573	OK
wb6 11 2018	5150	337	3209	5212.1	14/11/2018	27/12/2020	18573	ОК
wb6 11 2018	5325	337	4306	5396.3	14/11/2018	27/12/2020	18573	ОК
wb6_11_2018	5400	370	5490	5531.5	14/11/2018	27/12/2020	37147	P drift of 35 dbar, mostly linear. Currents of 25 cm/s during the knockdown event.
wb6_11_2018	5490	337	3268	5583.6	14/11/2018	27/12/2020	18573	Exponential P drift at beginning.
wb6_11_2018	5497	465	36	5609.5	14/11/2018	27/12/2020	18573	ОК
wb6_11_2018	5497	465	414	5609.6	14/11/2018	27/12/2020	18573	Sample rate isn't quite an hour?
Mooring	Nominal depth (m)	Inst. code	Serial number	Mean pressure (dbar)	Start date	End date	No. records	Comments
wb4_14_2018	50	337	3893	61.7	18/11/2018	01/01/2021	18581	Heavy fouling. Salinity spike (remove) at 22/Feb/2020 07:30, 3 spikes between 10/Mar/2020 10:30 to 11/March/2020 09:00, and at 15/Mar/2020 04:40. Also spike at 31/Dec/2020 at 08:00 700m knockdown from 1/Jun/2019 to 24/Jun/2019
wb4_14_2018	50	335	14148	61.5	18/11/2018	01/01/2021	4647	Heavy fouling. Oxygen is a bit noisy.
wb4_14_2018	100	337	5485	106.8	18/11/2018	01/01/2021	18587	Fouling
wb4_14_2018	100	370	5611	101.7	18/11/2018	01/01/2021	37181	Fouling. 80 cm/s current speeds during knockdown event.
wb4_14_2018	250	337	3249	254.8	18/11/2018	01/01/2021	18591	OK
wb4_14_2018	250	335	14115	255	18/11/2018	01/01/2021	4648	OK
wb4_14_2018	400	337	3244	409	18/11/2018	01/01/2021	18591	OK

Mooring	Nominal depth (m)	Inst. code	Serial number	pressure (dbar)	Start date	End date	No. records	Comments
		-	~ • •	Mean				
wb4_14_2018	4600	370	6050	4706.6	18/11/2018	01/01/2021	37181	ОК
wb4_14_2018	4500	337	3933	4668.3	18/11/2018	01/01/2021	18591	OK
wb4_14_2018	4000	370	5963	4147.3	18/11/2018	01/01/2021	37181	Corroded end cap connector. Temporary swap to download dta.
wb4_14_2018	4000	337	6825	4063.2	18/11/2018	01/01/2021	18591	ОК
wb4_14_2018	3500	335	12999	3556.3	18/11/2018	01/01/2021	4648	ОК
wb4_14_2018	3500	337	6820	3554.5	18/11/2018	01/01/2021	18591	ОК
wb4_14_2018	3000	370	5955	3095.4	18/11/2018	01/01/2021	37176	ОК
wb4_14_2018	3000	337	3230	3044.3	18/11/2018	01/01/2021	18591	ОК
wb4_14_2018	2500	337	3277	2532.2	18/11/2018	01/01/2021	18591	ОК
wb4_14_2018	2000	370	6743	2040.6	18/11/2018	22/12/2020	36678	ОК
wb4_14_2018	2000	335	10546	2022	18/11/2018	01/01/2021	4648	ОК
wb4 14 2018	2000	337	6815	2012.1	18/11/2018	01/01/2021	18591	OK
wb4 14 2018	1600	337	5785	1615.7	18/11/2018	01/01/2021	18591	OK
wb4 14 2018	1500	370	11024	1517.6	18/11/2018	01/01/2021	37181	OK
wb4 14 2018	1200	335	10545	1513	18/11/2018	01/01/2021	4648	OK
wb4_14_2018	1200	370	9427	1220.1	18/11/2018	01/01/2021	37181	OK
wb4_14_2018	1200	337	3252	1226.4	18/11/2018	01/01/2021	18591	OK
wb4_14_2018	1000	335	10517	1009.3	18/11/2018	01/01/2021	4648	OK
wb4_14_2018	1000	337	5780	1009.5	18/11/2018	01/01/2021	18591	OK OK
wb4_14_2018	800	333	5879	815.9	18/11/2018	01/01/2021	37181	OK
wb4_14_2018 wb4_14_2018	800	335	3213 10547	812.6 813	18/11/2018 18/11/2018	01/01/2021	4648	OK OK
wb4_14_2018	800	335 337	10519	608.9			18591	OK OK
wb4_14_2018	600 600	337	3216	609.6	18/11/2018 18/11/2018	01/01/2021	18591 4648	OK OK
wb4_14_2018	400	370	9420	407.1	18/11/2018	01/01/2021	37181	OK

								Salinity dropped out between 10 March
								2019 09:00 and 11 March 2019 05:00.
wbh2_11_2018	1500	335	12832	1644.6	21/11/2018	03/01/2021	4647	Oxygen drift?
wbh2_11_2018	1500	370	8052	1643.2	20/11/2018	03/01/2021	37181	ОК
wbh2_11_2018	2000	335	12907	2137.8	21/11/2018	03/01/2021	4647	Oxygen drift of -7 umol/kg over the record.
wbh2_11_2018	2200	337	3255	2347.9	20/11/2018	03/01/2021	18591	ОК
wbh2_11_2018	2200	370	9435	2343	20/11/2018	03/01/2021	37181	ОК
wbh2_11_2018	3000	337	3900	3135.5	20/11/2018	03/01/2021	18591	ОК
wbh2_11_2018	3000	370	8483	3147.9	20/11/2018	03/01/2021	37181	ОК
wbh2_11_2018	3500	335	10520	3628.4	21/11/2018	03/01/2021	4647	Oxygen drift of -7 umol/kg over the record.
wbh2_11_2018	3800	337	6802	3930.4	20/11/2018	03/01/2021	18591	ОК
wbh2_11_2018	3800	370	8492	3941.7	20/11/2018	03/01/2021	37181	ОК
wbh2_11_2018	4300	337	7681	4417	20/11/2018	03/01/2021	18591	ОК
wbh2_11_2018	4600	370	9204	4714.6	20/11/2018	03/01/2021	37181	ОК
wbh2_11_2018	4690	337	6799	4776.9	20/11/2018	03/01/2021	18591	ОК
	NT • 1	Ŧ	G • 1	Mean			NT	
Mooring	Nominal depth (m)	Inst. code	Serial number	pressure (dbar)	Start date	End date	No. records	Comments
wb2 15 2018	50	337	4062	103.9	23/11/2018	04/01/2021	18545	(Worm in cage guard). Salinity noisy.
wb2 15 2018	100	337	4060	153.2	23/11/2018	04/01/2021	18545	Lightly fouled.
wb2 15 2018	100	370	12700	150.2	23/11/2018	04/01/2021	37091	Lightly fouled.
wb2 15 2018	175	337	7361	225.6	23/11/2018	04/01/2021	18542	OK
wb2 15 2018	175	370	14732	220.7	23/11/2018	04/01/2021	37091	Growth
wb2_15_2018	250	337	4070	298.9	23/11/2018	04/01/2021	18545	ОК
wb2_15_2018	325	337	5992	369.6	23/11/2018	04/01/2021	18545	ОК
wb2_15_2018	400	370	14736	434.8	23/11/2018	04/01/2021	37091	ОК
wb2 15 2018	500	337	4800	544.3	23/11/2018	09/07/2020	14238	ОК

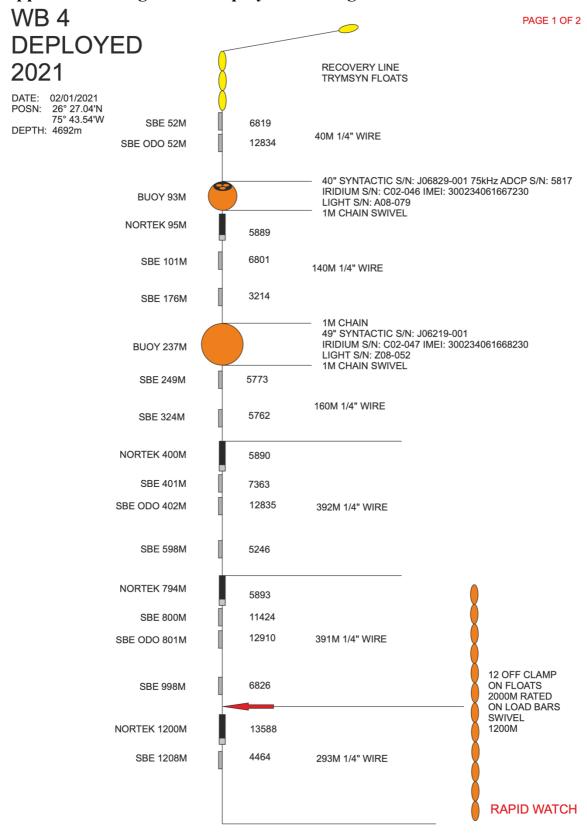
Г					· · · · · · · · · · · · · · · · · · ·			
wb2_15_2018	700	337	4461	744.2	23/11/2018	04/01/2021	18545	OK
wb2_15_2018	800	370	14766	833.5	23/11/2018	04/01/2021	37091	OK
wb2_15_2018	900	337	5991	945.8	23/11/2018	04/01/2021	18545	OK
wb2_15_2018	1100	337	5993	1146.3	23/11/2018	04/01/2021	18545	OK
wb2_15_2018	1200	370	14787	1227.8	23/11/2018	04/01/2021	37091	OK
wb2_15_2018	1300	337	4475	1350.8	23/11/2018	04/01/2021	18545	OK
wb2_15_2018	1500	337	4797	1547.9	23/11/2018	19/08/2020	15238	OK
wb2_15_2018	1500	370	9433	1569.2	23/11/2018	04/01/2021	37091	OK. 2 files on recorder - also 2017
wb2_15_2018	1700	337	5989	1754.5	23/11/2018	04/01/2021	18545	ОК
wb2_15_2018	1900	337	7470	1954.1	23/11/2018	04/01/2021	18542	OK
wb2_15_2018	2050	370	12722	2092.4	23/11/2018	04/01/2021	37091	OK. Faulty end cap
wb2_15_2018	2300	337	4799	2358.8	23/11/2018	02/08/2020	14821	OK
wb2_15_2018	2800	337	4178	2872.1	23/11/2018	04/01/2021	18545	OK
wb2_15_2018	3000	370	9409	3093.5	23/11/2018	04/01/2021	37091	OK
wb2_15_2018	3300	337	7362	3380.1	23/11/2018	04/01/2021	18545	Ok
wb2_15_2018	3850	337	4710	3934.7	23/11/2018	04/01/2021	18545	Ok
	Nominal	Inst.	Serial	Mean pressure			No.	
Mooring	depth (m)	code	number	(dbar)	Start date	End date	records	Comments
wbadcp 14 2018	610	324	15579		19/11/2018			Flooded
				Mean				
	Nominal	Inst.	Serial	pressure			No.	
Mooring	depth (m)	code	number	(dbar)	Start date	End date	records	Comments
wbal7_7_2017	500	465	54		28/03/2017			Recovered to Miami
wbal7_7_2017	500	465	428		28/03/2017			Recovered to Miami
	ът • т	.	a • •	Mean			NT	
Mooring	Nominal depth (m)	Inst. code	Serial number	pressure (dbar)	Start date	End date	No. records	Comments
wb2l12 12 2017	3877	465	57	(ubai)	29/03/2017	Liiu uatt	iccorus	Did not surface
wb2l12_12_2017 wb2l12_12_2017	3877	465	64		29/03/2017			Did not surface
					27/03/2017			

 Table 17.5 Mooring instrument record lengths.

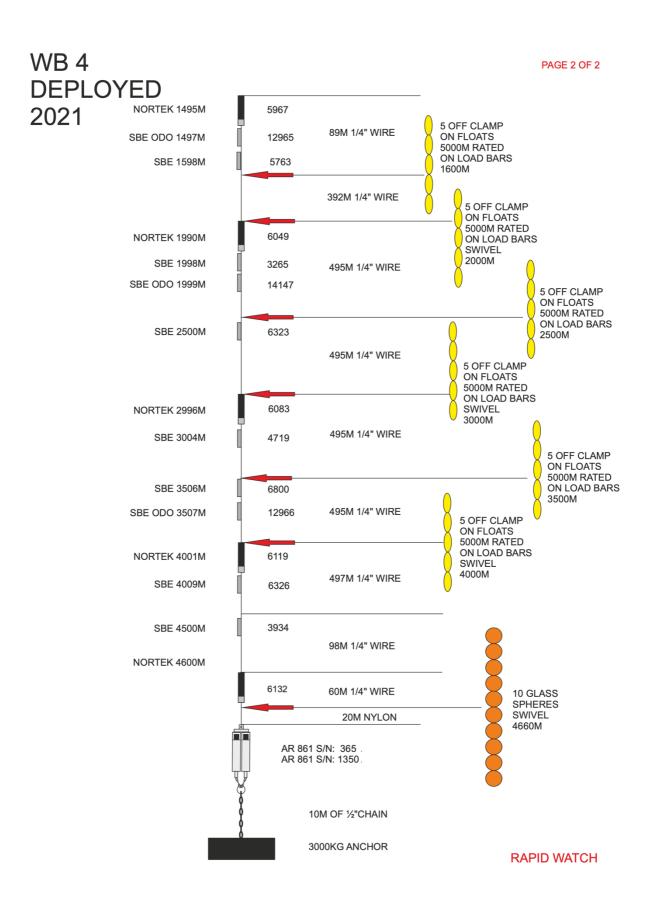
18. PIES recovery

Smeed The PIES at MAR1 was recovered on Tuesday 22 December 2020.

05:37 Release sent. Did not hear 6 ping reply
05:47 Probable 4 second ping repeat.
06:40 Very clear 4s ping. No trace on échange sounder
07:26 On surface
07:57 On deck
Stopped pinging a few minutes later. Rinsed freshwater.

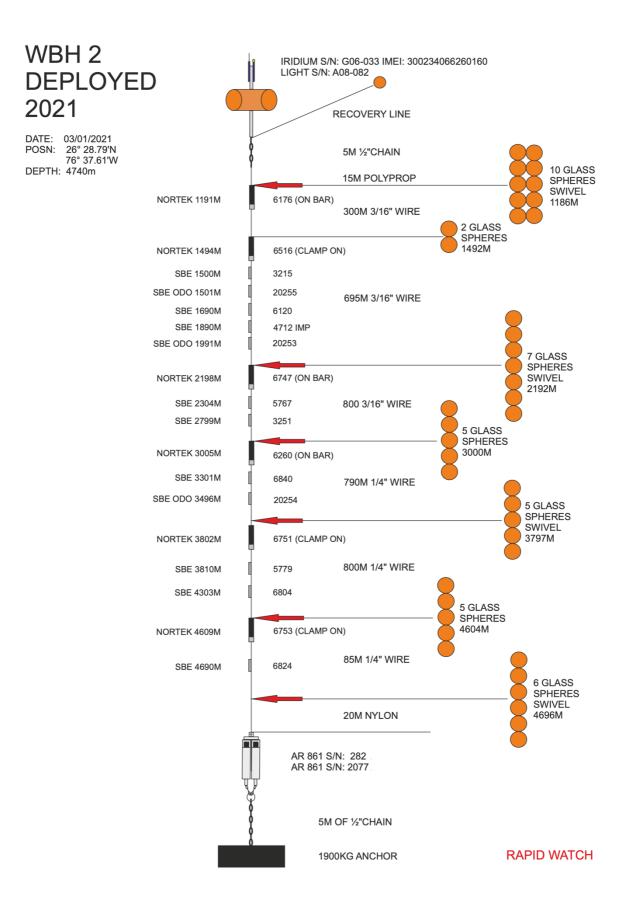


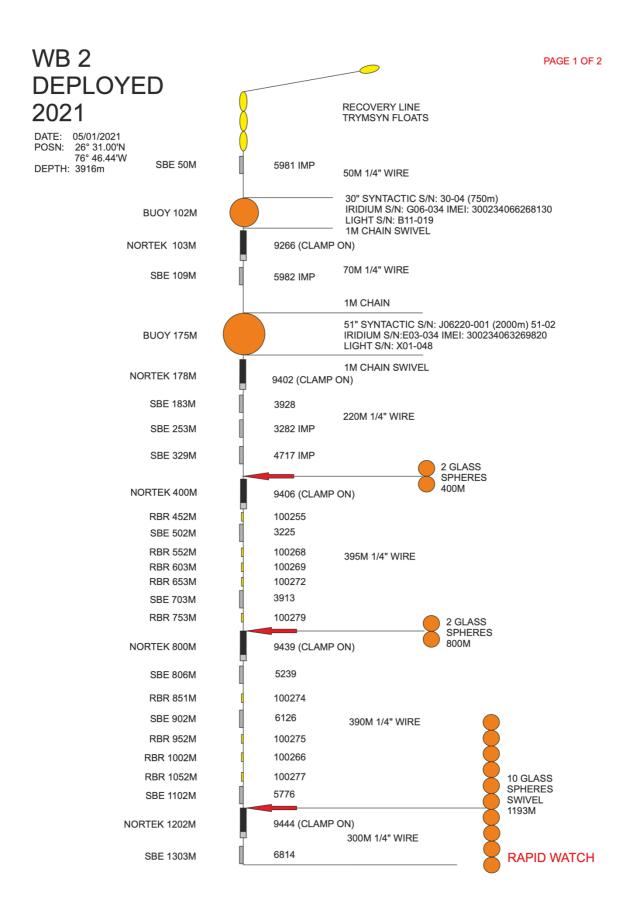
Appendix A: Diagrams of deployed moorings

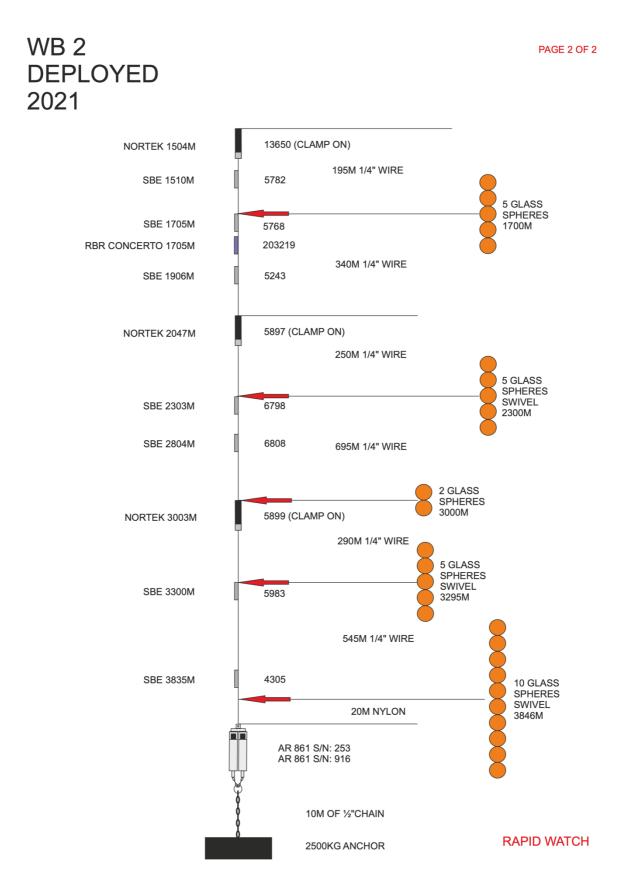


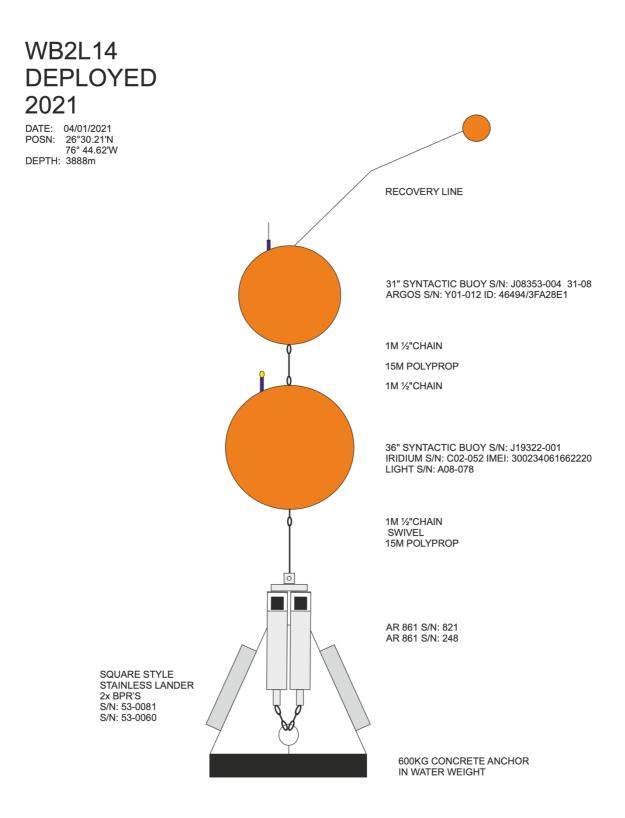
WB4L14 DEPLOYED 2021 DATE: 01/01/2021 POSN: 26° 28.47'N 75° 42.81'W DEPTH: 4690m **RECOVERY LINE** 31" SYNTACTIC BUOY S/N: J19323-001 ARGOS S/N: B03-083 ID: 129576/C02348B 1M 1/2"CHAIN 15M POLYPROP 1M 1/2"CHAIN 36" SYNTACTIC BUOY S/N: J19322-002 IRIDIUM S/N: E03-037 IMEI: 300434063352490 LIGHT S/N: Z02-018 1M 1/2"CHAIN SWIVEL 15M POLYPROP AR 861 S/N: 2074 AR 861 S/N: 316 SQUARE STYLE STAINLESS LANDER 2X BPR'S S/N: 53-0085 S/N: 53-0431 600KG CONCRETE ANCHOR IN WATER WEIGHT

RAPID WATCH

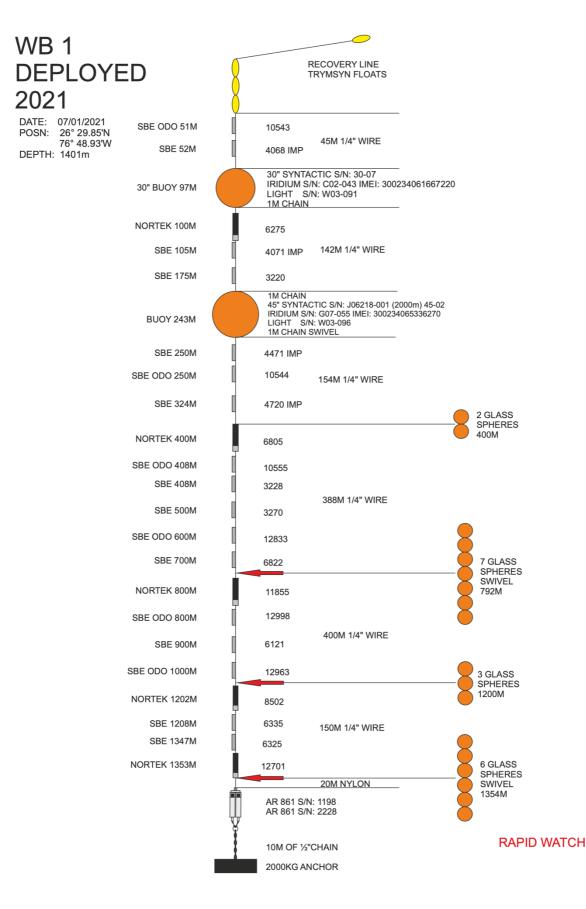


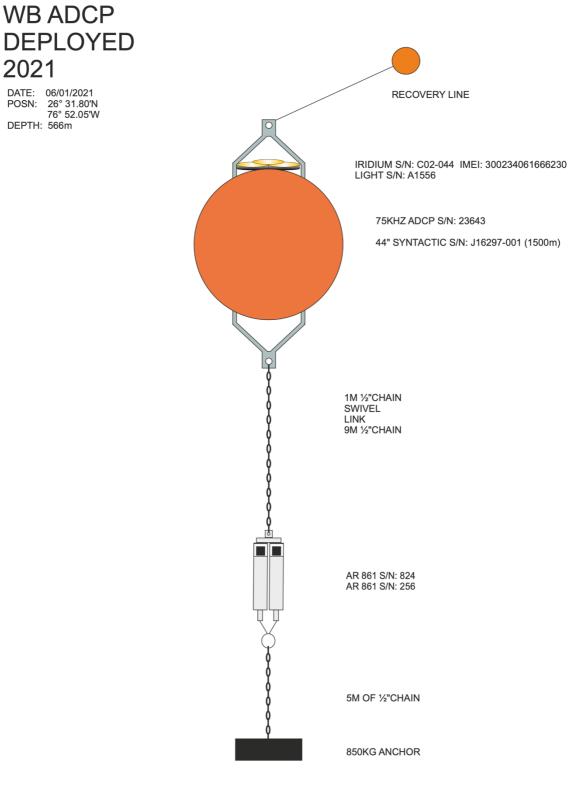




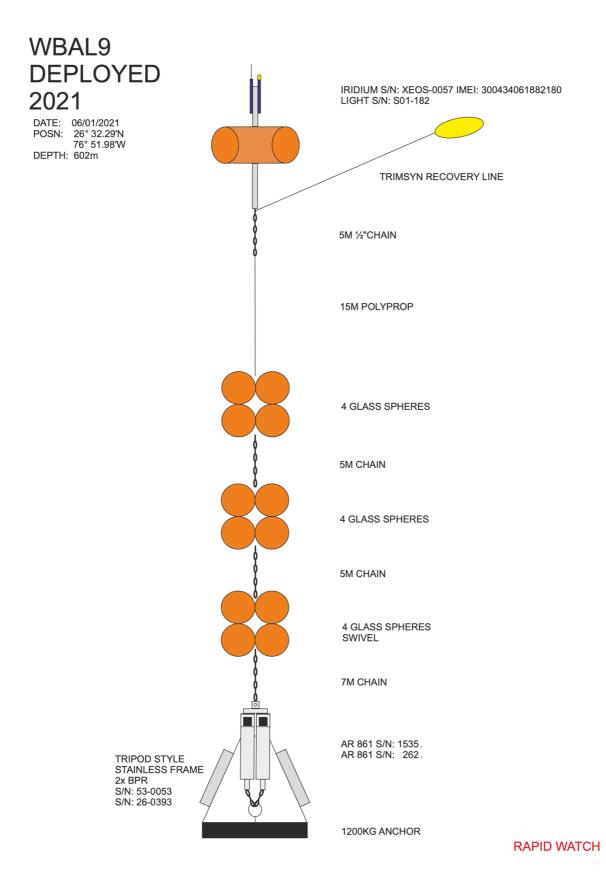


RAPID WATCH





RAPID WATCH



Appendix B: Log sheets of recovered moorings

RAPID-AMOC MOORING LOGSHEET

RECOVERY

Mooring MAR3L11 NB: all times recorded in GMT

Date $16/\underline{Dec}/2020$ Time of first ranging 17:11

Cruise

JC192 DYIZ9

Site arrival time 17:10

C

ITEM	SER NO	COMMENT	TIME
Recovery line	n/a	hooked @ 18:27, tangled	18:33
31" Syntactic	(31-10 ~	hooked @ 18:27, tangled J08353-001	18:33
with Argos Beacon	Y01-009 V	Beacon ID: 46491 aerial bent	
36 Syntactic	34-03	OF SMULLOTIC BUCKEN	18:39
with Light	A08-087	flashing	1499 P.A. 1997
BPR	0056 🗸	7	218:42
BPR	0426 🗸		1
Acoustic Release #1	2219		
Acoustic Release #2	265 🗸		

Ascent Rate

68 m/min

Ranging		. /	Surpried	at \$18:10
Time	Range 1	Range 2	Command/com	nment
17:03				LIGHT SHI ASSOUT
17:11	4992		1	
17:12	4993	4993		
17:14:2	5 4993	atter the	release	release of.
17:15:20	4928	4913	ARM Release	release of. 65 m/mm,
17:17:1	5 4752	4738	ARMAAAM	88 m/m.n.
17:18:2	5. 4664	4652	((")	
17:25	4093.3	4081-5	U li	
	<i>v</i>			
				AR REA EN 2219 ARLA (P10.)
				AR ET SE 265 ARM TABLE P
			1.	
		7	9	
		1		

Date Time of fi	rst ranging_	2070	Site arrival time	night.
		08:54		
	ITEM	SER NO	COMMENT	TIME
Recovery li	ne	n/a	grap@1004	10:0
31" Syntact	ic	J18250-003	0	10:09
with Ar	gos Beacon	B11-025 🖌	Beacon ID: 134366/C93E1E1	
36 Syntact	ic	J18251-002		10:12
with Lig	ght	A08-086		
BPR		53-0038 🗸		310:15
BPR		53-0059 🗸		
Acoustic Re	elease #1	0910		
Acoustic Re	elease #2	(2072 ?)		
Ascent R Ranging	ate Range 1	Range 2	Command/comment	: 9:56
Ranging Time	Range 1	Range 2 5 378	on Surfice	: 9:56
Ranging Time	Range 1	Range 2	Command/comment ARM ARM.	: 9:56
Time <i>OC</i> :54 <i>OS</i> :54 <i>OS</i> :55	Range 1	Range 2 5378 5344	Command/comment ARM ARM.	
Ranging Time 08:54 08:54	Range 1 5-352 5316 5275	Range 2 5378 5344 5311 5269 5153	Command/comment ARM ARM.	
Ranging <u>Time</u> 08:54 08:55 08:55 08:55 08:57:10 08:58:10	Range 1 5-352 5316 5275 5171	Range 2 5378 5344 5311 5269 5153 \$5017.	Command/comment ARM ARM. 	
Time 0£:54 06:54 06:55 06:55 06:55:00 08:55:10 08:57:10 08:58:10 08:58:10	Range 1 5-352 5316 5275 5171 7 4945	Range 2 5378 5344 5311 5269 5153 \$5017, 4944	Command/comment ARM ARM. """"" ARM Relosse released ARM ARM. """"""""""""""""""""""""""""""""""""	
Ranging <u>Time</u> <u>06:54</u> <u>06:54</u> <u>06:55</u> <u>06:56:70</u> <u>08:57:70</u> <u>08:58:70</u> <u>08:58:70</u> <u>08:58:70</u> <u>08:59:10</u> <u>08:59:10</u> <u>08:59:10</u>	Range 1 5-352 5316 5275 5171 7 4945 7 48 33	Range 2 5378 5344 5311 5269 5153 \$5017, 4944 4813	Command/comment ARM ARM. ARM Release release ARM ARM.	
Ranging <u>Time</u> <u>06:54</u> <u>06:54</u> <u>06:55</u> <u>06:56:70</u> <u>08:57:70</u> <u>08:58:70</u> <u>08:58:70</u> <u>08:58:70</u> <u>08:59:10</u> <u>08:59:10</u> <u>08:59:10</u>	Range 1 5-352 5316 5275 5171 7 4945	Range 2 5378 5344 5311 5269 5153 \$5017, 4944	Command/comment ARM ARM. ARM Release release ARM ARM.	
Ranging $\overline{\text{Time}}$ $0 \notin .54$ $0 \notin .54$ $0 \notin .55$ $0 \notin .55$ $0 \notin .57$ 0 # .57 0 # .57 0 # .57 10 # .011	Range 1 5-352 5316 5275 5171 7 4945 7 48 33	Range 2 5378 5344 5311 5269 5153 \$5017, 4944 4813	Command/comment ARM ARM. ARM Relosse release ARM ARM.	
Ranging $\overline{\text{Time}}$ $0 \notin .54$ $0 \notin .54$ $0 \notin .55$ $0 \notin .55$ $0 \notin .57$ 0 # .57 0 # .57 0 # .57 10 # .011	Range 1 $5^{-}35^{2}$ $5^{-}316$ $5^{-}75$ $5^{-}71$ $7^{-}48^{-}33$ $7^{-}48^{-}33$ $7^{-}47^{-}73$	Range 2 5378 5344 5311 5289 5153 \$5017, 4944 4813 4709	Command/comment ARM ARM. (* '' ARM Relesse release ARM ARM. (* '' (* ''	
Ranging $\overline{\text{Time}}$ $0 \notin .54$ $0 \notin .54$ $0 \notin .55$ $0 \notin .55$ $0 \notin .57$ 0 # .57 0 # .57 0 # .57 10 # .011	Range 1 $5^{-}35^{2}$ $5^{-}316$ $5^{-}75$ $5^{-}71$ $7^{-}48^{-}33$ $7^{-}48^{-}33$ $7^{-}47^{-}73$	Range 2 5378 5344 5311 5289 5153 \$5017, 4944 4813 4709	Command/comment ARM ARM. (* '' ARM Relesse release ARM ARM. (* '' (* ''	
Ranging $\overline{\text{Time}}$ $0 \notin .54$ $0 \notin .54$ $0 \notin .55$ $0 \notin .55$ $0 \notin .57$ 0 # .57 0 # .57 0 # .57 10 # .011	Range 1 $5^{-}35^{2}$ $5^{-}316$ $5^{-}75$ $5^{-}71$ $7^{-}48^{-}33$ $7^{-}48^{-}33$ $7^{-}47^{-}73$	Range 2 5378 5344 5311 5289 5153 \$5017, 4944 4813 4709	Command/comment ARM ARM. (* '' ARM Relesse release ARM ARM. (* '' (* ''	
Ranging $\overline{\text{Time}}$ $0 \notin .54$ $0 \notin .54$ $0 \notin .55$ $0 \notin .55$ $0 \notin .57$ 0 # .57 0 # .57 0 # .57 10 # .011	Range 1 $5^{-}35^{2}$ $5^{-}316$ $5^{-}75$ $5^{-}71$ $7^{-}48^{-}33$ $7^{-}48^{-}33$ $7^{-}47^{-}73$	Range 2 5378 5344 5311 5289 5153 \$5017, 4944 4813 4709	Command/comment ARM ARM. (* '' ARM Relesse release ARM ARM. (* '' (* ''	

RAPID-AMOC MOOR	ING LOGSHEET	RECOVERY	
Mooring MAR3		Cruise	7
NB: all times recorded in	GMT		
Date 19	1 Dec/2010	Site arrival time 10:2	2
Time of first ranging			
		1	
		on Surface: 10:36	
ITEM	SER NO	COMMENT	TIME
Recovery line	n/a		11:28
3 x Mini-Trimsyn	n/a /		11:38
MicroCAT	3910 7	Check SN wires set	
24" syntactic float	24-02	· · · · · · · · · · · · · · · · · · ·	12:19
with Light	S01-185 🗸	1	01
and Iridium Beacon		Beacon ID: 300234063352490	OI LIN
MicroCAT	4549	1 1 1 1 1 1 1 1 1 1 1 1 1 1 1 1 1 1 1	12:18
37" Steel Sphere	260005614		12:27
with Light	T05-079	010 010 010	12.21
and Argos Beacon	094	Beacon ID: 24027	0.1-1
Swivel	n/a		
MicroCAT	6819	500 9 85 3 V	12:29
MicroCAT	5246	Locking sleeve Missing.	12:32
MicroCAT	3248	Locking sleeve missing. = LSM	12:34
MicroCAT	3271	Looking steere Missing	12:36
MicroCAT	5762	LSM	12:42
			12:48
10 x 17" glass	n/a 5763	Tangled.	12:50
MicroCAT	7363	LSM	12:50
MicroCAT		LJM	13:0
MicroCAT			13:13
RCM11	516		
MicroCAT	4719		13:17
9 x 17" glass	n/a		13:22
MicroCAT	6127	wit dit i l	13:32
4 x 17" glass	n/a	* Tangle. meat a square cage.	13:47
MicroCAT	11424	R	13:51
4 x 17" glass	n/a	1	
MicroCAT	6830	~ Reel change @ 14:12 ~>	1409
4 x 17" glass	n/a		143
MicroCAT	6822 -		1434
4 x 17" glass	n/a	Langle. 14.47	14:4
MicroCAT	6805		14:47
MicroCAT	6121 🗸		15:0
4 x 17" glass	n/a	tangle	17:48
MicroCAT	6326 🗸		15:2:
SA 54 .	35612577	chupped plantic	15:28

* Tangled bit tied off incl St +7 glars

		Annual				
	7 47" -1		4			15:22
	7 x 17" glass Acoustic Re		n/a 0930 🗸	0101010		15:28
	Acoustic Re		1194 -	· · · · · · · · · · · · · · · · · · ·		10.00 1
		6				
	Ascent Ra	ate	MULLOS			
	Ranging					
	Time	Range 1	Range 2	Command/comment		-
	10:22:00	44	4411	ARM ARM.		
30 4 { 130	102345	5039		ne (men.		
45	102345	Fota /	5038 5019			
11	1025	/	/		- Augusta	
130	102640	5010	5010	ARM Release		1
	10 24 00	1.663	1022	ARM Release	release of	4
	103400	4853	/			
	10 36 00	4752				
	51	ILL = SANEUM	avait be	hose / lean		
				MED V		_
				May / Lon		
	1					
						_
						_
		and the last	1000			<u> </u>
						_
					279.83	1
	21	11				
	3			LITER WHA - JA	Currency -	

RAPID-AMOC MOORING LOGSHEET	REC
Mooring NOG NB: all times recorded in GMT	Cruis
Date (9/ Dac/2020	Site
Time of first ranging 16:30	

3

ERY

98 DY129

vival time 16:30

ITEM	SER NO	COMMENT	TIME
Recovery line	n/a		1734
Billings Float	n/a		
with Light	W03-095		1740
12 x 17" glass	n/a	Onto D	1746
Sediment Trap	11804-03 /		1750
Nortek	6765		1750
Sediment Trap	11804-02		1756
Nortek	9956		DSG
10 x 17" glass	n/a		18 20
MicroCAT	3911	1	18 21
Acoustic Release #1	0321		IC 7
Acoustic Release #2	1749		

Ascent Rate

<u>90 m</u>/min.

Ranging

Range 1	Range 2	Command	l/comment		
4205		ARM	ARM.	321	2
4206	4207	ARM	ARM	1.	
8 /	/ '	ARM	ARM.	1749.	
+209	4209.	ARM	ARM	11	
7'/	_	ARM	Repese	11	no response
7 /	/	le	" (1	11
7 /	/				
4 3965	3955	ARM	ARM.	321	
4 3867	3857	le	61	1/	
4 3685	3				
			RE PORTE		
	4205 4106 4106 4109 7 7 7 4 3965 4 3867	4205 4106 4207 4207 4209 4209 4209 4209 4209 4209 4209 4207 4207 4207 4207 4207 4207 4207 4207 4207 4207 4207 4207 4209 4207 4207 4209 4207 4209 4207 4209 420	4205 4205 4205 4207 4206 4207 4209 4209 4209 4209 4209 4209 4209 4209 4209 4209 4209 4209 4209 4209 4207 4209 4207 4209 4207 4209 4207 4209 4207 4209 4207 4209 4207 4209 4207 4209 4200 4200 4200 4200 4200 4200 4200 4200 4200 4200 4200	4205 4205 4206 4207 4206 4207	4205 ARM ARM. 321 4106 4207 ARM ARM 1. 4106 4207 ARM ARM 1.749. 4109 4209. ARM ARM 1.749. 4209 4209. ARM ARM 1.749. 4209 4209. 4209. 1.1749. 4209 4209. 4209. 1.1749. 4209 4209. 4209. 1.1749. 4385 3955 ARM ARM. 321 43867 3857 1.111. 1.111. 43685 3.111. 1.111. 1.111.

on Surfrare: 17 17 Bottom pach 17 21 Top page

			T DECOURDY	
	RAPID-AMOC MOORIN	NG LOGSHEE	Γ RECOVERY	
	Mooring MAR1L1 NB: all times recorded in	1 GMT	Cruise 301	DY129
	Date $21/\hat{U}$ Time of first ranging	13:18	Site arrival time	07
	ITEM	SER NO	COMMENT	TIME
	Recovery line	n/a		14.28
	31" Syntactic	31-07	(J08353-002)	14 52
	with Argos Beacon	Y01-013	Beacon ID: 46498	14
	34" Syntactic	34-04	(J08352-001)	1434
	with Light	Y01-014	APGOS SN VILANS ID	6498 654.00.00
	BPR	0432		1437
Q	BPR	0034		
	Acoustic Release #1	2229	14.497.491	
	Acoustic Release #2	2243		
	Time Range 1	Range 2	Command/comment	
	13:17:20 -	Range 2	ARM + Release	<u></u>
	13:17:20	5120	ARM + Release	
	13:19:20 13: 19:20 5131 13: 20:20 5046	/	Acm + Rolesse Arm + Rolesse	
	13:15:20 13: 19:20 5131 13: 20:20 5046 13: 22:20	5120	ARM + Release	
	13:19:20 13: 19:20 5131 13: 20:20 5046	5120	Acm + Rolesse Arm + Rolesse	
	13:19:20 13: 19:20 5131 13: 20:20 5046 13: 22:20	5120	Acm + Rolesse Arm + Rolesse	
	13:19:20 13: 19:20 5131 13: 20:20 5046 13: 22:20	5120	Acm + Rolesse Arm + Rolesse	
0	13:19:20 13: 19:20 5131 13: 20:20 5046 13: 22:20	5120	Acm + Rolesse Arm + Rolesse	
0	13:19:20 13: 19:20 5131 13: 20:20 5046 13: 22:20	5120	Acm + Rolesse Arm + Rolesse	
0	13:19:20 13: 19:20 5131 13: 20:20 5046 13: 22:20	5120	Alm + Rolesse Ann + Rolesse	
0	13:19:20 13: 19:20 5131 13: 20:20 5046 13: 22:20	5120	Alm + Rolesse Ann + Rolesse	
0	13:19:20 13: 19:20 5131 13: 20:20 5046 13: 22:20	5120	Alm + Rolesse Ann + Rolesse	
0	13:19:20 13: 19:20 5131 13: 20:20 5046 13: 22:20	5120	Alm + Rolesse Ann + Rolesse	
0	13:19:20 13: 19:20 5131 13: 20:20 5046 13: 22:20	5120	ALM + Role-SE ARM + Role-SE '' ARM - ARM	
0	13:15:20 13: 19:20 5131 13: 20:20 5046 13: 22:20	5120	ALM + Role-SE ARM + Role-SE '' ARM - ARM	
0	13:15:20 13: 19:20 5131 13: 20:20 5046 13: 22:20	5120	ALM + Role-SE ARM + Role-SE '' ARM - ARM	
•	13:15:20 13: 19:20 5131 13: 20:20 5046 13: 22:20	5120	Alm + Rolesse Ann + Rolesse 	
0	13:15:20 13: 19:20 5131 13: 20:20 5046 13: 22:20	5120	ALM + Role-SE ARM + Role-SE '' ARM - ARM	
	13:15:20 13: 19:20 5131 13: 20:20 5046 13: 22:20	5120 5032 4776	Alm + Rolesse Ann + Rolesse 	
	13:19:20 13:19:20 13:20:20 5046 13:22:20 5046 13:22:20 4789	5120	Alm + Rolesse Ann + Rolesse 	
	13:19:0 13:19:0 13:10:20 5046 13:22:20 5046 13:22:20 4789	5120 5032 4776	Alm + Rolesse Ann + Rolesse 	

RANDO-MOORING LOGSHEET RECOVERY Mooring MAR112 Cruise Dy129 Mei all times recorded in GMT Site arrival time 15:13 bit with time to the tim			0			
NB: all times recorded in GMT Date $21/12$ Site arrival time $15:13$ but we wante Time of first ranging $14-41$ Site arrival time $15:13$ but we wante 15:13 but we wante 15:13 but we wante 15:54 but we wante 15:54 but we wante 15:54 but we wante 16:02 but have beecen iD: 134362/C93E1AD beecen iD: 134362/C93		RAPID-AN	MOC MOORIN	NG LOGSHEET	RECOVERY	
$\begin{array}{c c c c c c c c c c c c c c c c c c c $		Mooring NB: all time	MAR1L12 es recorded in (2 GMT	Cruise DY129	
$\begin{array}{c c c c c c c c c c c c c c c c c c c $			1	21/12	Site arrival time 15:13	but re
Recovery line n/a grappled @ 15:54 15:54 31" Syntactic J18250-002 I6:00 with Argos Beacon B11-021 Beacon ID: 134362/C93E1AD 36" Syntactic J18251-003 I6:02 with Light N08-027 I6:02 BPR 53-0013 / I6:05 BPR 53-0013 / I6:05 Acoustic Release #1 0825 I6:05 Acoustic Release #2 1732 I6:05 Ascent Rate 85:6 m/min I6:05 good comms both rulesus expected 15:43 Time Range 1 Range 2 Time Range 1 Range 2 Image 1 Image 2 Command/comment Image 1 Image 2 Command/comment Image 1 Image 2 Command/comment Image 2 SSIP Image 3 Rel case ok Image 3 2937.6 2927.8 Is:09 2937.6 Image 3 2824.3 2816.7 Is:12:00 2138.7 Image 3 2731.3 Image 3 Image 3 Image 3 <td></td> <td>Time of fi</td> <td>rst ranging _</td> <td>14-41</td> <td></td> <td>Marth</td>		Time of fi	rst ranging _	14-41		Marth
Recovery line n/a grappled @ 15:54 15:54 31" Syntactic J18250-002 I6:00 with Argos Beacon B11-021 Beacon ID: 134362/C93E1AD 36" Syntactic J18251-003 I6:02 with Light N08-027 I6:02 BPR 53-0013 / I6:05 BPR 53-0013 / I6:05 Acoustic Release #1 0825 I6:05 Acoustic Release #2 1732 I6:05 Ascent Rate 85:6 m/min I6:05 good comms both rulesus expected 15:43 Time Range 1 Range 2 Time Range 1 Range 2 Image 1 Image 2 Command/comment Image 1 Image 2 Command/comment Image 1 Image 2 Command/comment Image 2 SSIP Image 3 Rel case ok Image 3 2937.6 2927.8 Is:09 2937.6 Image 3 2824.3 2816.7 Is:12:00 2138.7 Image 3 2731.3 Image 3 Image 3 Image 3 <td></td> <td></td> <td></td> <td></td> <td>1st grap Q5:51</td> <td></td>					1st grap Q5:51	
$\begin{array}{c ccccccccccccccccccccccccccccccccccc$						and an other states and an other states and
with Argos Beacon B11-021 Beacon ID: 134362/C93E1AD 16:02 36" Syntactic J18251-003 16:02 with Light N08-027 16:05 BPR 53-0013 / 16:05 BPR 53-0014 / 16:05 Acoustic Release #1 0825 16:05 Acoustic Release #2 1732 1732 Ascent Rate 85.6 m/min 85.4 m/min Ranging on Surface 15:43 15:43 good Comms both ruleases expected 15:45 Time Range 1 Range 2 Command/comment 14:43 5512 14:43 5512 5517 14:45 53:65 12:45 15:10:00 28:24.3 28:16.7 15:11:00 28:24.3 28:16.7 15:12:00 27:38.7 27:31.3					grappled @ 15:54	
$\begin{array}{c ccccccccccccccccccccccccccccccccccc$			A CONTRACTOR OF A CONTRACTOR O			16:00
with Light N08-027 BPR $53-0013 \checkmark$ BPR $53-0014 \checkmark$ Acoustic Release #1 0825 Acoustic Release #2 1732 Ascent Rate 85.16 m/min Ranging on surface 15:43 good comms both ruleases expected 15:45 Time Range 1 Range 2 Command/comment 14 41 1A 1 C 14 43 SS12 SS12 SS17 14 45 S368 15:100 2824.3 15:11:00 2824.3 15:11:2:00 2138.7					Beacon ID: 134362/C93E1AD	
with Light N08-027 BPR $53-0013 \checkmark$ BPR $53-0014 \checkmark$ Acoustic Release #1 0825 Acoustic Release #2 1732 Ascent Rate 85.16 m/min Ranging on surface 15:43 good comms both ruleases expected 15:45 Time Range 1 Range 2 Command/comment 14 41 1A 1 C 14 43 SS12 SS12 SS17 14 45 S368 15:100 2824.3 15:11:00 2824.3 15:11:2:00 2138.7						16:02
BPR $53.0014 \vee$ 10002 Acoustic Release #1 0825 Acoustic Release #2 1732 Ascent Rate 85.16 m/min Ranging on surface 15:43 good comms both releases expected 15:45 Time Range 1 Range 2 Command/comment 1441 1410 1443 5512 5517 1455 Real control of the second se		the second s	iht .			-
BPR53-0014 \checkmark Acoustic Release #10825Acoustic Release #21732Ascent Rate 85.16 m/min Ranging grood comms both ruleaseson surface 15:43TimeRange 1Range 2Command/commentIAIC1441IAIC144355125517IASS1445536815:11:002824.315:11:002824.32816.715:12:002738.72731.3						3 16:05
Acoustic Release #2 Acoustic Release #2 Ascent Rate 85.6 m/min Ranging grood comms both releases Time Range 1 Range 2 Command/comment 14.41 14.43 55.12 55.17 14.43 55.12 55.17 14.45 14.45 15.45 Release ok 17.445 15.100 2824.3 15.16.7 15.12.00 2138.7 2731.3		BPR		53-0014 ~		
Ascent Rate $\underline{85.16 \text{ m/min}}$ Ranging on surface $15:43$ good comms both releases expected $15:45$ Time Range 1 Range 2 Command/comment 14.43 5512 5517 $\overline{1455}$ Release ok 14.43 5512 5517 $\overline{1455}$ Release ok 14.45 $\overline{53.65}$ 15:11:00 2824.3 $2816.715:12:00$ 2138.7 2731.3		Acoustic Re	lease #1	0825	· · · · · · · · · · · · · · · · · · ·	
Ranging good comms both releases on surface $15:43$ good comms both releases expected $15:45$ Time Range 1 Range 2 Command/comment 1441 1443 5512 5517 $1A1C$ 1443 5512 5517 $1A55$ Release or 12:44 - 5 - 5365 15:10 2824.3 2816.7 15:11:00 2824.3 2816.7 15:12:00 2138.7 2731.3		Acoustic Re	lease #2	1732		
$\begin{array}{c ccccccccccccccccccccccccccccccccccc$		good co	muns both.		expected 15:45	
$\begin{array}{c ccccccccccccccccccccccccccccccccccc$						
$\begin{array}{cccccccccccccccccccccccccccccccccccc$		Time	Range 1	Range Z	Command/comment	
$\begin{array}{c ccccccccccccccccccccccccccccccccccc$		111				
$\begin{array}{c ccccccccccccccccccccccccccccccccccc$		111			IAIC	2
15:11:00 2824.3 2816.7 15:12:00 2738.7 2731.3		1441 1443 1444		5517	IAIC	2
15:12:00 2738.7 2731.3		144 1443 1444 1445	5512	5517	IAIC	<u> </u>
		144 1443 1443 1444 1445 1509	5512	5517 5368 2927.8	IAIC	2
		144 1443 1443 12444 1445 1509 15:11:00	5512 	5517 5368 2927.8 2816.7	IAIC	2
		144 1443 1443 1244 1445 1509 15:11:00 15:12:00	5512 	5517 5368 2927.8 2816.7 2731.3	IAIC	2
	10	144 1443 1443 1244 1445 1509 15:11:00 15:12:00	5512 	5517 5368 2927.8 2816.7 2731.3	IAIC	<u>د</u>
	0	144 1443 1443 1244 1445 1509 15:11:00 15:12:00	5512 	5517 5368 2927.8 2816.7 2731.3	IAIC	<
	Ũ	144 1443 1443 1244 1445 1509 15:11:00 15:12:00	5512 	5517 5368 2927.8 2816.7 2731.3	IAIC	٤
	Ũ	144 1443 1443 1244 1445 1509 15:11:00 15:12:00	5512 	5517 5368 2927.8 2816.7 2731.3	IAIC	
	0	144 1443 1443 1244 1445 1509 15:11:00 15:12:00	5512 	5517 5368 2927.8 2816.7 2731.3	IAIC	
	0	144 1443 1443 1244 1445 1509 15:11:00 15:12:00	5512 	5517 5368 2927.8 2816.7 2731.3	IAIC	
	υ	144 1443 1443 1244 1445 1509 15:11:00 15:12:00	5512 	5517 5368 2927.8 2816.7 2731.3	IAIC	
	Ũ	144 1443 1443 1244 1445 1509 15:11:00 15:12:00	5512 	5517 5368 2927.8 2816.7 2731.3	IAIC	
	Ð	144 1443 1443 1244 1445 1509 15:11:00 15:12:00	5512 	5517 5368 2927.8 2816.7 2731.3	IAIC	
	Ð	144 1443 1443 1244 1445 1509 15:11:00 15:12:00	5512 	5517 5368 2927.8 2816.7 2731.3	IAIC	
	Ð	144 1443 1443 1244 1445 1509 15:11:00 15:12:00	5512 	5517 5368 2927.8 2816.7 2731.3	IAIC	
		144 1443 1443 1244 1445 1509 15:11:00 15:12:00	5512 	5517 5368 2927.8 2816.7 2731.3	IAIC	
		144 1443 1443 1244 1445 1509 15:11:00 15:12:00	5512 	5517 5368 2927.8 2816.7 2731.3	IAIC	
		144 1443 1443 1244 1445 1509 15:11:00 15:12:00	5512 	5517 5368 2927.8 2816.7 2731.3	IAIC	
		144 1443 1443 1244 1445 1509 15:11:00 15:12:00	5512 	5517 5368 2927.8 2816.7 2731.3	IAIC	
		144 1443 1443 1244 1445 1509 15:11:00 15:12:00	5512 	5517 5368 2927.8 2816.7 2731.3	IAIC	
		144 1443 1443 1244 1445 1509 15:11:00 15:12:00	5512 	5517 5368 2927.8 2816.7 2731.3	IAIC	
		144 1443 1443 1244 1445 1509 15:11:00 15:12:00	5512 	5517 5368 2927.8 2816.7 2731.3	IAIC	
		144 1443 1443 1244 1445 1509 15:11:00 15:12:00	5512 	5517 5368 2927.8 2816.7 2731.3	IAIC	

	RAPID-AMOC MOORING	31 OCSUE	T RECOVERY	
	KAI ID-AWOC WOOKING	JLOUSHEE		
	Mooring MAR1 NB: all times recorded in Gl	π	Cruise DY12	7
	Date 22 Time of first ranging _	112/202		lot
	2-17		on Surface: 10:32	1
	ITEM	SER NO	COMMENT	TIME
	Mini-Trimsyn	n/a	no float - cut?	11:34
	24.5" syntactic float		,	11:44
	with Light	X01-052		
	and Iridium Beacon	C02-046	ID: 300234061667230	
	8 x 17" glass	n/a		11:44
	RAS-500	13278-02	2	11:48
	Contros pCO2	1114-001		
)	SeaFET	2002		
	MicroCAT-ODO	12903		
	MicroCAT (in frame)	3257	J	
	MicroCAT	3264 🗸	HOW & SAMERA DI CONTRA DE LA	11:54
	37" McLa. SS		1	11:55
	with Light	S01-189	The second se	
	and Argos Beacon	A08-069	Beacon ID: 121990	1. 200
	MicroCAT	3486	no lock shield	11:58
	MicroCAT 5	3483	no lock shield 34?? No stricker	12:00
	MicroCAT-ODO 4	12908	Was first off, shallower by 1/2 m.	f Parath my
	MicroCAT Z N	5484 ~	0	12:03
	MicroCAT 5 45	3214	al of . The last	1.
	MicroCAT-ODO ¥ 3	12911	Ism - Lock shield missing guide	\$12:03
	MicroCAT S	3254 🖌		1
	MicroCAT-ODO	12902 🗸	3m sep	\$ 12:11
	9 x 17" glass	n/a		12:17
	MicroCAT-ODO	12901		\$12:22
1	MicroCAT	4307		1
	MicroCAT 5	5779 ~		>
	MicroCAT-ODO	13000 -		12:28
	MicroCAT	3928		1
	RCM-11	507 /		12:42
	MicroCAT-ODO	12835 ✓		12:44
	MicroCAT	5773		12:48
	12 x 17" glass	n/a		12:53
	MicroCAT	4305	7	10015
	MicroCAT-ODO	12834	}	1304
	8 x 17" glass	n/a		13:18
	MicroCAT	3934 ✓	1333 reeler issue fill 13.39	13:21
	MicroCAT	3265	1) 55 mul usale 11 12.39	10.2

3x 17 glass na transfer water 15 57 MerocA1-ODD 12910 / 44:17 MerocA1 3251 / 44:17 MerocA1 3251 / 44:37 MerocA1 3251 / 45:00 15:			Constant and the second states			
$\frac{MicroCAT}{MicroCAT} = \frac{5768}{5768} \frac{1}{14^{17}}$ $\frac{4 \times 17^{\circ} glass}{4 \times 17^{\circ} glass} = \frac{1}{14^{\circ}} $		3 x 17" glass	5	n/a	Lach I wist @ 17:0	-7
$ \begin{array}{c ccccccccccccccccccccccccccccccccccc$					Tungle w 4500m 15 3	
$ \begin{array}{c} 1 & 17" \text{ glass} & 1/a & 14'30 \\ 1 & 10' & 10' & 14'32 \\ 1 & 10' & 10' & 14'32 \\ \hline 10' & 10' & 11' & 10' & 14' & 10' & 14'32 \\ \hline 10' & 11' & 10' & $						
$ \begin{array}{c ccccccccccccccccccccccccccccccccccc$		4 x 17" glass	3	n/a	143	20
$ \begin{array}{c ccccccccccccccccccccccccccccccccccc$	onelade	MicroCAT	and the second s		14:	32
Midde AI 6040 5237 0 15 0% 14 1000 RCM11 515 \checkmark 15 16 15 16 15 16 15 16 9 x 17" glass n/a 2 implosions 15 18 15 18 Acoustic Release #1 2076 \checkmark 15 19 15 19 Acoustic Release #2 1383 \checkmark 15 19 Ranging Range 1 Range 2 Command/comment 10 16 - - 10 17 - 10 17 - 10 17 - 10 16 - - 10 12 1 5165 5168 -	imploor	MicroCAT	Alt		no end cap/wire quary 14:0	
Midde AI 6040 5237 0 15 0% 14 1000 RCM11 515 \checkmark 15 16 15 16 15 16 15 16 9 x 17" glass n/a 2 implosions 15 18 15 18 Acoustic Release #1 2076 \checkmark 15 19 15 19 Acoustic Release #2 1383 \checkmark 15 19 Ranging Range 1 Range 2 Command/comment 10 16 - - 10 17 - 10 17 - 10 17 - 10 16 - - 10 12 1 5165 5168 -	->	4 x 17" glass	5		Tangle 15:01 1003	9
$\begin{array}{c c c c c c c c c c c c c c c c c c c $					15 0.21 1400	
Acoustic Release #1 2076 V 15.19 Acoustic Release #2 1383 J 15.19 Ranging expected all up 18:25 gmt Time Range 1 Range 2 Command/comment 10.16 — — 10 17 10.17 — No supported of 0966 1021 5165 5168 10.22 — — — 10 12.884 Release — no answer 10:27:00 5166 12.884 Release — no answer 10:27:00 5077 Coming up - Rel OK 10:29:00 10:27:00 4992 4971 Diagnostic Diagnostic 10						
Acoustic Release #2 1383 Image: Second all up 18:25 gmt Ranging expected all up 18:25 gmt Time Range 1 Range 2 Command/comment 10:15 — — — 10:17 — No supporters 0966 10:21 5165 5168 10:22 — — 10:27:00 5166 12.884 10:27:00 5077 Coming up - Red OK 10:29:00 4992 4971 10:31:04 — 4776						
89 m/min expected all up 18:25 gmt Time Range 1 Range 2 Command/comment 10:15 — — 10 — 10:17 — No supportes 0966 1021 5165 5168 10:22 — — 10 122 — 10:27:00 5166 12.884 Release — no answer 10:27:00 5070 5077 Coming up - Red OK 0K 10:29:00 4992 4971 Diagnostic 0K					15	19
Ranging Expected all up 12:25 gmt Time Range 1 Range 2 Command/comment $10:15$ — — — $10:17$ — Λ_0 responses 0966 — $10:21$ 5165 5168 — $10:22$ — — — $10:27:00$ 5166 12.884 Release — $10:27:00$ 5077 Coming up - Ref OK — $10:28:00$ 5090 5077 Coming up - Ref OK $10:29:00$ 4992 4971 — $10:31:04$ — 4776 Diagnoshic		rioductio ric		- All All All All All All All All All Al		
Ranging Expected all up 12:25 gmt Time Range 1 Range 2 Command/comment $10:15$ — — — $10:17$ — Λ_0 responses 0966 — $10:21$ 5165 5168 — $10:22$ — — — $10:27:00$ 5166 12.884 Release — $10:27:00$ 5077 Coming up - Ref OK — $10:28:00$ 5090 5077 Coming up - Ref OK $10:29:00$ 4992 4971 — $10:31:04$ — 4776 Diagnoshic			89 m,	Imin	0	
1016 — — 1017 — No responses 0966 1021 5165 5168 1022 — — 10:27:00 5166 12884 Release — no answer 10:28:00 5090 5077 Coming up - Red OK 10:29:00 4992 4977 10:31:04 — 4776 Diagnostic					expected all up 18.25 gmt	
1017 — No responses 0966 1021 5165 5168 1022 — — 10:27:00 5166 12884 Release no answer 10:28:00 5090 5077 Coming up - Rel OK 10:29:00 4992 4977 10:31:04 — 4776 Diagnostic			Range 1	Range 2	Command/comment	
1021 5165 5168 1022 — 10:27:00 5166 12884 Release no answer 10:28:00 5090 5077 Coming up - Rel OK 10:29:00 4992 4977 10:31:04 — 4776 Diagnostic			_		1	
10:27:00 5166 12884 Release - no answer 10:28:00 5090 5077 Coming up - Rel OK 10:29:00 4992 4977 10:31:04 - 4776 Diagnostic		Contraction of the second second second	-11-	-119	10 responses 0966	
10:27:00 5166 12884 Release - no answer 10:28:00 5090 5077 Coming up - Rel OK 10:29:00 4992 4977 10:31:04 - 4776 Diagnostic			5765	5168		
10:28:00 5090 5077 Coming up - Rel OK 10:29:00 4992 4977 10:31:04 - 4776 Diagnostic			5111	12 8811	Polone - no c	
10:31:04 - 4776 Diagnostic		10:28:00	5090		Consider to answer	
10:31:04 - 4776 Diagnostic					coming up her ok	
			-		Diagnosti	
			4719			
					1290	
					10017 2 1 1 1 1 1 1 1 1 1 1 1 1 1 1 1 1 1 1	
					1	
		8111			V LOST V DOBRON	
			and the second second	10 A 12 1		

	RAPID-AMOC MO	ORING LOGSHEET	RECOVERY		
	Mooring MAR NB: all times recorde		Cruise	1129	
	Date 23/Da Time of first rangi	ing 10:30	Site arrival time <u>+0: +0</u>		
	ITEM	SER NO	COMMENT	TIME	
	Recovery line	n/a		1150	
	5 x Rugby Ball floats	n/a		11 55	
	MicroCAT	6325 🗸		1262	
	MicroCAT	6322		12.02	
	MicroCAT	6137	A STATE OF S	12 11	
	MicroCAT	6128		1216	
	RCM11	518		1220	
	MicroCAT	6123 V		12 27	
	36' Syntactic	J18251-001	A CONTRACTOR OF THE OWNER OF THE	17 24	
	Acoustic Release #1	0319		10	
	Acoustic Release #2	2073		11	
	0:30:00 5402 10:30:00 5402 10:30:06 5405 10:31:08		ARM * LEL release of	<u> </u>	
3	$\begin{array}{c} 0 & 31: 08 \\ 0 & 34: 08 \\ 0 & 35: 20 \\ 0 & 35: 20 \\ 0 & 36: 08 \\ 0 & 36: 08 \\ 0 & 27 \\ 0 & 36: 08 \\ 0 & 47 \\ 0 & 7 \\ 0 & 36: 08 \\ 0 & 47 \\ 0 & $	1 5°007 4910 1 4719	71M POLVEETER		
3	0:34:08 0:34:08 10:35:20 502 0:36:02 4923	1 5°007 4910			
3	$\begin{array}{c} 0 & 31: 08 \\ 0 & 34: 08 \\ 0 & 35: 20 \\ 0 & 35: 20 \\ 0 & 36: 08 \\ 0 & 36: 08 \\ 0 & 27 \\ 0 & 36: 08 \\ 0 & 47 \\ 0 & 7 \\ 0 & 36: 08 \\ 0 & 47 \\ 0 & $	1 5°007 4910 1 4719	On su-fac 1128 Thn 1138		
3	$\begin{array}{c} 0 & 31: 08 \\ 0 & 34: 08 \\ 0 & 35: 20 \\ 0 & 35: 20 \\ 0 & 36: 08 \\ 0 & 36: 08 \\ 0 & 27 \\ 0 & 36: 08 \\ 0 & 47 \\ 0 & 7 \\ 0 & 36: 08 \\ 0 & 47 \\ 0 & $	1 5°007 4910 1 4719	On surfac 1128 Thn 1138		

98

Mooring WE	36	Cruise		129
NB: all times record				
Date	27th Decho	Site arrival time	17.77	
Time of first ran	aina 17:78	Site arrival time	e (<u>/····</u>	
		-		
ITEM	SER NO	COMMENT	TIME	
Recovery Line	n/a		1912	
31" syntactic	J18250-001		1921	
with light And Iridium beca	T05-078	024061669220		
		024061668230	1921	
MicroCAT	6333		Bart.	
MicroCAT	3280		1928	
MicroCAT	3209		1933	
MicroCAT	4306		1938	
Nortek	5490	Tangled	2 1940	
MicroCAT	3268	Tanaled	1945	
31" SYNTACTIC	J08353-003	5	1945	
34" SYNTACTIC	n/a		1945	
BPR #1	0414			
BPR #2	0036		1000	
BPR #2 Acoustic Release #	0036		1951	
BPR #2 Acoustic Release # Acoustic Release # Ascent Rate Time at end of r	1 0324 2 1461 72_1	m(m.n.	1951	
Acoustic Release # Acoustic Release # Ascent Rate Time at end of r	1 0324 2 1461 72_1	m(m.n.	1951	
Acoustic Release # Acoustic Release # Ascent Rate	1 0324 2 1461 ecovery	m(m.n. Command/comment]
Acoustic Release # Acoustic Release # Ascent Rate Time at end of r Ranging Time Rang 17:2852 540	1 0324 2 1461 ecovery 7 2 e 1 Range 2 64 \$4.66	ARM+ARM. 0	324]
Acoustic Release # Acoustic Release # Ascent Rate Time at end of r Ranging Time Rang	1 0324 2 1461 ecovery	ARM+ARM O HAN+ARM 11]
Acoustic Release # Acoustic Release # Ascent Rate Time at end of r Ranging Time Rang 17:2852 540	$ \begin{array}{c ccccccccccccccccccccccccccccccccccc$	ARM+ARM. OF ARM+ARM IC ARM+ARM OF	324	
Acoustic Release # Acoustic Release # Ascent Rate Time at end of r Ranging Time Rang 17:2852 540 17:24:27	$ \begin{array}{c ccccccccccccccccccccccccccccccccccc$	ARM+ARM. 01 HAM+ARM 11 ARM+ARM 03	324	03
Acoustic Release # Acoustic Release # Ascent Rate Time at end of r Ranging Time Rang 17:2852 540 17:2852 540 17:31:20 54 17:35:00 54	$ \begin{array}{c ccccccccccccccccccccccccccccccccccc$	ARM+ARM OF HRM+ARM I ARM+ARM OF ARM+REL	324 +6] 324 release of k	03
Acoustic Release # Acoustic Release # Ascent Rate Time at end of r Ranging 17:2851 540 17:26:27 17:26:27 17:36:00 54 17:37:00 54 17:38:00 54	$ \begin{array}{c ccccccccccccccccccccccccccccccccccc$	ARM+ARM OF HAM+ARM IN ARM+ARM OF ARM+REL	324 +61 324	03
Acoustic Release # Acoustic Release # Ascent Rate Time at end of r Ranging 17:2851 540 17:2851 540 17:26:27 17:36:00 54 17:37:00 54 17:38:00 54	$ \begin{array}{c ccccccccccccccccccccccccccccccccccc$	ARM+ARM OF HRM+ARM I ARM+ARM OF ARM+REL	324 +6] 24 release of k	03
Acoustic Release # Acoustic Release # Ascent Rate Time at end of r Ranging Time Rang 17:2852546 17:2852546 17:26546 17:3650546 17:37:0054	$ \begin{array}{c ccccccccccccccccccccccccccccccccccc$	ARM+ARM OF ARM+ARM IN ARM+ARM OF ARM+PEL	324 +6] 24 release of k	03
Acoustic Release # Acoustic Release # Ascent Rate Time at end of r Ranging Time Rang 17:28:12540 17:24:27 17:31:20540 17:37:00540 17:38:0053	$ \begin{array}{c ccccccccccccccccccccccccccccccccccc$	ARM+ARM OF ARM+ARM IN ARM+ARM OF ARM+PEL	324 +6] 24 release of k	03
Acoustic Release # Acoustic Release # Ascent Rate Time at end of r Ranging Time Rang 17:28:12540 17:24:27 17:31:20540 17:37:00540 17:38:0053	$ \begin{array}{c ccccccccccccccccccccccccccccccccccc$	ARM+ARM OF ARM+ARM IN ARM+ARM OF ARM+PEL	324 +6] 24 release of k	03
Acoustic Release # Acoustic Release # Ascent Rate Time at end of r Ranging 17:2851 540 17:26:27 17:26:27 17:36:00 54 17:37:00 54 17:38:00 54	$ \begin{array}{c ccccccccccccccccccccccccccccccccccc$	ARM+ARM OF ARM+ARM IN ARM+ARM OF ARM+PEL	324 +6] 24 release of k	03
Acoustic Release # Acoustic Release # Ascent Rate Time at end of r Ranging 17:2851 540 17:26:27 17:26:27 17:36:00 54 17:37:00 54 17:38:00 54	$ \begin{array}{c ccccccccccccccccccccccccccccccccccc$	ARM+ARM OF ARM+ARM IN ARM+ARM OF ARM+PEL	324 +6] 24 release of k	03
Acoustic Release # Acoustic Release # Ascent Rate Time at end of r Ranging 17:2851 540 17:2851 540 17:26:27 17:36:00 54 17:37:00 54 17:38:00 54	$ \begin{array}{c ccccccccccccccccccccccccccccccccccc$	ARM+ARM OF ARM+ARM IN ARM+ARM OF ARM+PEL	324 +6] 24 release of k	03
Acoustic Release # Acoustic Release # Ascent Rate Time at end of r Ranging 17:2852540 17:2852540 17:2852540 17:31:20540 17:35:00540 17:37:00540 17:38:00530	$ \begin{array}{c ccccccccccccccccccccccccccccccccccc$	ARM+ARM OF ARM+ARM IN ARM+ARM OF ARM+PEL	324 +6] 24 release of k	03
Acoustic Release # Acoustic Release # Ascent Rate Time at end of r Ranging 17:2851 540 17:26:27 17:26:27 17:36:00 54 17:37:00 54 17:38:00 54	$ \begin{array}{c ccccccccccccccccccccccccccccccccccc$	ARM+ARM OF ARM+ARM IN ARM+ARM OF ARM+PEL	324 +6] 24 release of k	03
Acoustic Release # Acoustic Release # Ascent Rate Time at end of r Ranging 17:2851 540 17:2851 540 17:26:27 17:36:00 54 17:37:00 54 17:38:00 54	$ \begin{array}{c ccccccccccccccccccccccccccccccccccc$	ARM+ARM OF ARM+ARM IN ARM+ARM OF ARM+PEL	324 +6] 24 release of k	03
Acoustic Release # Acoustic Release # Ascent Rate Time at end of r Ranging 17:2852540 17:2852540 17:2852540 17:31:20540 17:35:00540 17:37:00540 17:38:00530	$ \begin{array}{c ccccccccccccccccccccccccccccccccccc$	ARM+ARM OF ARM+ARM IN ARM+ARM OF ARM+PEL	324 +6] 24 release of k	03
Acoustic Release # Acoustic Release # Ascent Rate Time at end of r Ranging 17:2852540 17:2852540 17:2852540 17:31:20540 17:35:00540 17:37:00540 17:38:00530	$ \begin{array}{c ccccccccccccccccccccccccccccccccccc$	ARM+ARM OF ARM+ARM IN ARM+ARM OF ARM+PEL	324 +6] 24 release of k	033
Acoustic Release # Acoustic Release # Ascent Rate Time at end of r Ranging 17:2851 540 17:2851 540 17:26:27 17:36:00 54 17:37:00 54 17:38:00 54	$ \begin{array}{c ccccccccccccccccccccccccccccccccccc$	ARM+ARM OF ARM+ARM IN ARM+ARM OF ARM+PEL	324 +6] 24 release of k	03
Acoustic Release # Acoustic Release # Ascent Rate Time at end of r Ranging 17:2857540 17:2657540 17:31:2054 17:35:0054 17:37:0054 17:38:0053	$ \begin{array}{c ccccccccccccccccccccccccccccccccccc$	ARM+ARM OF ARM+ARM IN ARM+ARM OF ARM+PEL	324 +6] 24 release of k	03

RAPID-AMOC MOORI	NG LOGSHEET	RECOVERY		
Mooring WB4		Cruise	24129	
NB: all times recorded in Date 1/ <u>5</u> Time of first ranging		Site arrival time Overnige	11	
ITEM	SER NO	COMMENT	TIME	
Recovery Line	n/a	More Division and American American	13:33	
3 TRYMSYN floats	n/a	Ci Dine Tab	13:34	
MicroCAT	3893	Heavy fonling	13:3	
MicroCAT-ODO	14148		13:3	
	J07216/10311	Heavy fonling the	13:40	
40" syntactic + ADCP			13.4	
with Iridium beacon		ID: 300234066260160 hege		
and light	W03-097	5.1.	13:5	
Nortek	5611	Forling	13:57	
MicroCAT	5485	Much-Stoaling		
49" syntactic	J08203-003		13 5	
with Iridium beacon		ID: 300234066268130	11	
and light	Z02-021	1 1 2 1	11	
MicroCAT	3249	Guard Screw sheard	135	
MicroCAT-ODO	14115 V		11	
Nortek	9420		140	
MicroCAT	3244		140	
MicroCAT-ODO	14114 V	color	140	
MicroCAT	3216 V	Plastic arow top prohn	1410	
MicroCAT-ODO	10519 V	+ 01.4	141	
Nortek	5879	2 3 MAR 1 4 30 4 30 4 30	141	
MicroCAT	3213	To be the second	14 10	
MicroCAT-ODO	10547		141	
MicroCAT	5780 🗸	No loching sleen	142	
MicroCAT-ODO	10517	J	111	
11 x Orange CF-16s	n/a		142	
1 x Yellow CF-16	n/a		11	
Nortek	9427	a state and the state of the st	143	
MicroCAT	3252		11	
Nortek	11024	C End Cast and	1443	
MicroCAT-ODO	10545 -		144	
5 x yellow CF-16s	n/a		1448	
MicroCAT	5785 ✓	· · · · · · · · · · · · · · · · · · ·	1450	
In an and the second	n/a		1502	
5 x yellow CF-16s	6743 V	The second se	1502	
Nortek				
MicroCAT	6815		150	
MicroCAT-ODO	10546		41	

t

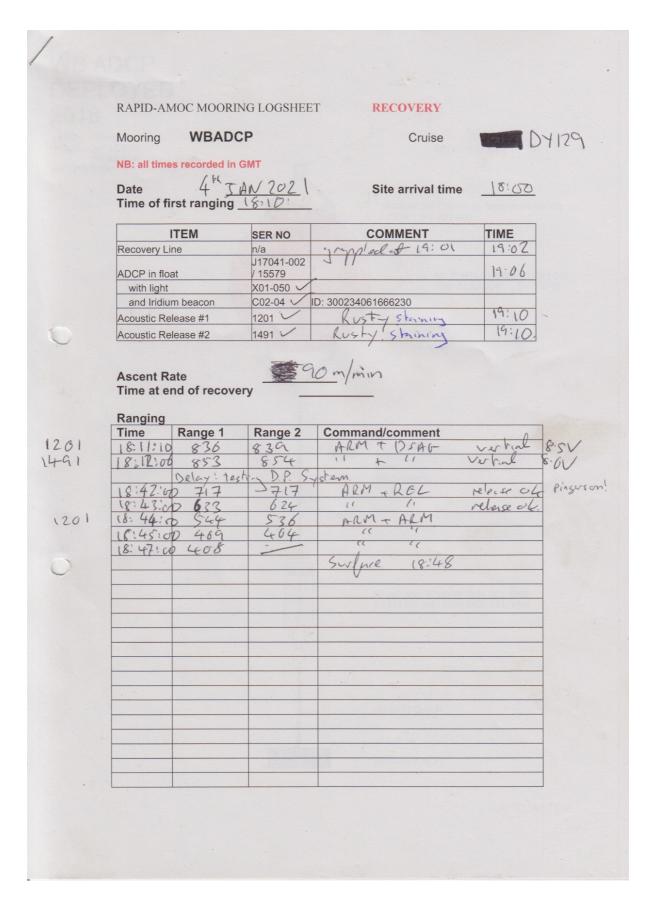
		Shoc	hle ofs
the second second		rec	rd?
5 x yellow CF-16s	n/a	Chang drun	157
MicroCAT	3277	- hang aran	157
5 x yellow CF-16s	n/a		154
Nortek	5955 /	Sild down par	PI I
MicroCAT	3230 🗸	ALTER ANTI	155
5 x yellow CF-16s	n/a		160
MicroCAT ODO	6820	521 Saladi Ara	160
MicroCAT-ODO 5 x yellow CF-16s	12999 //		1)
Nortek	5963	a realized and a realized	662
MicroCAT	6825	March Carl Contraction	16 21
MicroCAT	3933 🗸	sini sini	1640
Nortek	6050 -		16 40
10 x glass	n/a	& imploded	1644
Acoustic Release 1 Acoustic Release 2	0364 1733		21648
2:27:00	/		- Sector A
Time Range 1 2:26:20	Range 2	Command/comment	Constant I
12:27:00	/		1000
0:07.77			
2:27:33	1.464		Constant de
12:28:35 -	4664		
12:28:35	4664 4663 4665	te te	eok
12:28:35	4663	in in ARM + Release relas	eo4
12:28:35 12:29:10 4664 12:30:00 4664 12:32:00 12:33:07	4663	in in ARM + Release relas	
12:28:35 12:21:10 4664 12:30:00 4664 12:32:00 12:33:07 11:34:06	4663	1. 1. 1. 1. ARM + Release relas 1. 1. no =	
12:28:35 12:21:10 4664 12:30:00 4664 12:32:00 12:33:07 12:34:06 11:35:20	4063	in in ARM + Release relas	
12:28:35 12:29:10 4664 12:30:00 4664 12:32:00 12:33:07 12:34:06 11:35:20 12:36:58	4063	ARM + Release relas ARM + Release relas 11 11 No =	
12:28:35 12:29:10 4664 12:30:00 4664 12:30:00 4664 12:32:00 12:33:07 12:34:06 11:35:20 12:36:58 12:38:06 39.69 12:38:06 39.69 12:38:06 39.85	4063 4065	ARM + ARM.	
12:28:35 12:29:10 4664 12:30:00 4664 12:30:00 4664 12:32:00 12:33:07 12:34:06 11:35:20 12:36:58 12:38:06 39.69 12:38:06 39.69 12:38:06 39.85	4063 4065	1. L. 1. L. 1. I. ARM + Release relas 1. I. No = ARM + ARM. 1. I. ALM - ARM. 1. I. ALM - U.	
12:28:35 12:29:10 4664 12:30:00 4664 12:32:00 12:33:07 12:34:06 11:35:20 12:36:58 12:38:06 3969	4063	ARM + ARM. 11 11 ARM + Roleage relas 11 11 ARM + ARM. 11 11 ARM - ARM. 11 11 ARM - ARM. 11 11 11 11 111	
12:28:35 12:29:10 4664 12:30:00 4664 12:30:00 4664 12:32:00 12:33:07 12:34:06 11:35:20 12:36:58 12:38:06 39.69 12:38:06 39.69 12:38:06 39.85	4063 4065	ARM + ARM. 11 11 ARM + Roleage relas 11 11 ARM + ARM. 11 11 ARM - ARM. 11 11 ARM - ARM. 11 11 11 11 111	
12:28:35 12:29:10 4664 12:30:00 4664 12:30:00 4664 12:32:00 12:33:07 12:34:06 11:35:20 12:36:58 12:38:06 39.69 12:38:06 39.69 12:38:06 39.85	4063 4065	ARM + ARM. 11 11 ARM + Roleage relas 11 11 ARM + ARM. 11 11 ARM - ARM. 11 11 ARM - ARM. 11 11 11 11 111	
12:28:35 12:29:10 4664 12:30:00 4664 12:30:00 4664 12:32:00 12:33:07 12:34:06 11:35:20 12:36:58 12:38:06 39.69 12:38:06 39.69 12:38:06 39.85	4063 4065	ARM + ARM. 11 11 ARM + Roleage relas 11 11 ARM + ARM. 11 11 ARM - ARM. 11 11 ARM - ARM. 11 11 11 11 111	
12:28:35 12:29:10 4664 12:30:00 4664 12:30:00 4664 12:32:00 12:33:07 12:34:06 11:35:20 12:36:58 12:38:06 39.69 12:38:06 39.69 12:38:06 39.85	4663 4665	ARM + ARM. 11 11 ARM + Roleage relas 11 11 ARM + ARM. 11 11 ARM - ARM. 11 11 ARM - ARM. 11 11 11 11 111	
12:28:35 12:29:10 4664 12:30:00 4664 12:30:00 4664 12:32:00 12:33:07 12:34:06 11:35:20 12:36:58 12:38:06 39.69 12:38:06 39.69 12:38:06 39.85	4663 4665	$\frac{1}{11} \frac{1}{11}$ $\frac{1}{11} \frac{1}{11}$ $\frac{1}{11} \frac{1}{11}$ $\frac{1}{11} \frac{1}{11}$ $\frac{1}{11} \frac{1}{11}$ $\frac{1}{11} \frac{1}{11}$ $\frac{1}{11}$ $\frac{1}{11}$ $\frac{1}{11}$ $\frac{1}{11}$ $\frac{1}{11}$ $\frac{1}{11}$	
12:28:35 12:29:10 4664 12:30:00 4664 12:30:00 4664 12:32:00 12:33:07 12:34:06 11:35:20 12:36:58 12:38:06 39.69 12:38:06 39.69 12:38:06 39.85	4663 4665	$\frac{1}{11} \frac{1}{11}$ $\frac{1}{11} \frac{1}{11}$ $\frac{1}{11} \frac{1}{11}$ $\frac{1}{11} \frac{1}{11}$ $\frac{1}{11} \frac{1}{11}$ $\frac{1}{11} \frac{1}{11}$ $\frac{1}{11}$ $\frac{1}{11}$ $\frac{1}{11}$ $\frac{1}{11}$ $\frac{1}{11}$ $\frac{1}{11}$	
12:28:35 12:29:10 4664 12:30:00 4664 12:30:00 4664 12:32:00 12:33:07 12:34:06 11:35:20 12:36:58 12:38:06 39.69 12:38:06 39.69 12:38:06 39.85	4663 4665	$\frac{1}{11} \frac{1}{11}$ $\frac{1}{11} \frac{1}{11}$ $\frac{1}{11} \frac{1}{11}$ $\frac{1}{11} \frac{1}{11}$ $\frac{1}{11} \frac{1}{11}$ $\frac{1}{11} \frac{1}{11}$ $\frac{1}{11}$ $\frac{1}{11}$ $\frac{1}{11}$ $\frac{1}{11}$ $\frac{1}{11}$ $\frac{1}{11}$	

Mercart and induction of the second secon	Mooring WB	H2	Cruise	DYIZG
Date $3/34M202$ Site arrival time $3/34M202$ Time of first rangingSite arrival time $3/34M202$ ITEMSER NOCOMMENTTIMERecovery Linen'a $3/34M202$ $1/4 \cdot 1/4$ Billings floatn/a $1/4 \cdot 1/4$ $1/4 \cdot 1/4$ Billings floatn/a $1/4 \cdot 1/4$ $1/4 \cdot 5/5$ and Iridium beacon $0/2 \cdot 0/2 \cdot 0/2$ $D: 300234061662220$ no anni $1/6$ Nortek 8052 $1/5 \cdot 0/5$ Nortek $9/435$ $1/5 \cdot 0/5$ Nortek $9/435$ $1/5 \cdot 0/5$ Nortek $9/435$ $1/5 \cdot 0/5$ MicroCAT 3255 $1/5 \cdot 0/5$ MicroCAT 3255 $1/5 \cdot 0/5$ Nortek $8/483$ $1/6 \cdot 0/5$ MicroCAT 3900 $1/6 \cdot 0/5$ Nortek $8/483$ $1/6 \cdot 0/5$ Nortek $8/483$ $1/6 \cdot 0/5$ Nortek $8/492$ $1/6 \cdot 0/5$ Nortek $8/204$ $1/6 \cdot 5/6$ Nortek $9/204$ $1/6 \cdot 5/6$ Nortek $9/204$ $1/6 \cdot 5/6$ Nortek $9/204$ $1/6 \cdot 5/6$ </th <th>NB: all times record</th> <th>ed in GMT</th> <th>Partie Serves Congrades</th> <th></th>	NB: all times record	ed in GMT	Partie Serves Congrades	
Time of first rangingITEM SER NOCOMMENTTIMERecovery Linen/aGraphel at 14:1614:14:7Billings floatn/a14:1614:55and Iridium beaconC02-052D: 300234061662220no ennil form Beacon12 x 17" glassn/a15:05RAS-50014520-0215:05Nortek8052		ZJJAW	202 Site arrival time overvic	ht
ITEMSER NOCOMMENTTIMERecovery Linen/aGraphel at 14.1414.14.52Billings floatn/a14.55with lightY01-01814.55and Iridium beaconC02-052D: 300234061662220no ennil from Beacon12 x 17" glassn/a14.50.02Nortek8052MicroCAT-ODO12832MicroCAT-ODO129077 x 17" glassn/aNortek9435MicroCAT-ODO129077 x 17" glassn/aNortek9435MicroCAT-ODO129077 x 17" glassn/aNortek9435Nortek9435MicroCAT3255MicroCAT3900MicroCAT-ODO10520Nortek8492MicroCAT6802MicroCAT7681MicroCAT7681MicroCAT7699MicroCAT7699MicroCAT799MicroCAT799MicroCAT6199MicroCAT6199 <tr< th=""><th></th><th>ging</th><th></th><th></th></tr<>		ging		
Recovery Line n/a Graphel at (4:16) 14:44 Billings float n/a 14:55 with light Y01-018 14:55 and Indium beacon C02-052 ID: 300234061662220 0.00 eval 12 x 17" glass n/a 15:05 RAS-500 14520-02 ID: 300234061662220 0.00 eval Nortek 8052 15:07 MicroCAT-ODO 12832 15:07 MicroCAT-ODO 12832 15:37 Nortek 9435 15:37 Nortek 8483 16:00 Nortek 8483 16:00 Nortek 8483 16:00 MicroCAT-ODO 10520 16:00 S x 17" glass n/a 16:25 Nortek 8492 16:35 S x 17" glass <				
Recovery Line n/a Graphel at (4:16) 14:44 Billings float n/a 14:55 with light Y01-018 14:55 and Indium beacon C02-052 ID: 300234061662220 0.00 eval 12 x 17" glass n/a 15:05 RAS-500 14520-02 ID: 300234061662220 0.00 eval Nortek 8052 15:07 MicroCAT-ODO 12832 15:07 MicroCAT-ODO 12832 15:37 Nortek 9435 15:37 Nortek 8483 16:00 Nortek 8483 16:00 Nortek 8483 16:00 MicroCAT-ODO 10520 16:00 S x 17" glass n/a 16:25 Nortek 8492 16:35 S x 17" glass <	ITEM	SERNO	COMMENT	TIME
Billings float n/a 14 14 5 with light Y01-018 14 5 and Iridium beacon CO2-052 ID: 300234061662220 16 14 55 12 x 17" glass n/a 15 05 14 55 15 05 RAS-500 14520-02 15 00 $14520-02$ 15 07 Nortek 8052 15 07 15 07 MicroCAT-ODO 12832 15 15 07 MicroCAT-ODO 12832 15 15 07 MicroCAT 3255 15 15 55 15 55 Nortek 9435 15 15 55 15 55 15 55 15 55 15 55 15 55 15 55 15 55 16 00 16 16 55 16 00 16 16 55 16 55 16 55 16 55 <td></td> <td></td> <td></td> <td></td>				
with light Y01-018 14:55 and Iridium beacon C02-052 ID: 300234061662220 00 annil from beacon 14:55 $12 \times 17"$ glass n/a 15:05 15:07 RAS-500 14520-02 15:07 15:07 Nortek 8052 15:07 15:57 Nortek 9435 15:37 15:37 Nortek 9435 15:37 15:37 MicroCAT 3255 15:37 15:37 MicroCAT 3900 16:00 16:00 Nortek 8483 16:00 16:00 MicroCAT-ODO 10520 16:01 16:02 S x 17" glass n/a 16:02 16:02 Nortek 8492 16:02 16:02 Nortek 9204 16:50 16:50			Suppled at 14:45	
and Iridium beacon C02-052 D: 300234061662220 no munit form beacon 14:55 12 x 17" glass n/a 15:05 15:07 RAS-500 14520-02 15:07 15:07 Nortek 8052 15:07 15:07 MicroCAT-ODO 12832 15:11 15:37 MicroCAT-ODO 12907 15:35 15:37 Nortek 9435 15:37 15:37 Nortek 8483 15:37 15:37 MicroCAT 3255 15:37 16:00 Nortek 8483 16:00 16:00 Nortek 8483 15:37 16:00 Nortek 8483 16:00 16:00 Nortek 8492 16:00 16:00 Nortek 8492 16:00 16:20 Nortek 8492 16:00 16:				
$12 \times 17"$ glass n/a $15 05$ RAS-500 $14520-02$ $15 07$ Nortek 8052 $15 07$ MicroCAT-ODO 12832 $15 11$ MicroCAT-ODO 12907 $15 30$ 7 $\times 17"$ glass n/a $15 35$ Nortek 9435 $15 35$ Nortek 9435 $15 37$ MicroCAT 3255 $15 35$ Nortek 8483 $15 37$ MicroCAT 3900 $16 00$ Nortek 8483 $16 00$ MicroCAT-ODO 10520 $16 00$ MicroCAT 3900 $16 02$ MicroCAT 3900 $16 02$ MicroCAT 6802 $16 25$ Nortek 8492 $16 27$ MicroCAT 6802 $16 27$ MicroCAT 6802 $16 27$ MicroCAT 6802 $16 25$ Nortek 9204 $16 55$ Nortek 9204 $16 55$ MicroCAT 6799 $16 550$			ID: 300234061662220 00 000 100 100 100 100	
RAS-500 14520-02 1509 Nortek 8052 1509 MicroCAT-ODO 12832 1515 MicroCAT-ODO 12907 1515 7 x 17" glass n/a 1555 Nortek 9435 1537 MicroCAT 3255 1537 MicroCAT 3255 1537 MicroCAT 3255 1600 Nortek 8483 1600 Nortek 8483 1600 MicroCAT 3900 1600 Nortek 8483 1600 MicroCAT 3900 1600 Nortek 8483 1600 MicroCAT 3900 1600 MicroCAT 10520 1600 S x 17" glass n/a 1625 Nortek 8492 1625 MicroCAT 6802 1625 MicroCAT 6802 1625 Nortek 9204 1625 Nortek 9204 1635 MicroCAT 6799 1635 MicroCAT			10. 000204001002220 110 What I from Dealon,	
Nortek 8052 1 MicroCAT-ODO 12832 15 MicroCAT-ODO 12907 15 7 x 17" glass n/a 15 Nortek 9435 15 37 MicroCAT 3255 15 37 MicroCAT 3255 15 37 MicroCAT 3255 16 00 Nortek 8483 1 1 5 MicroCAT 3900 1 16 00 Nortek 8483 1 16 00 16 00 Nortek 8483 1 16 00 16 00 MicroCAT 000 10520 16 16 16 16 16 Nortek 8492 16 16 16 16 16 16 16 16 16 <td></td> <td></td> <td></td> <td>2</td>				2
MicroCAT-ODO 12832 /5 /1 MicroCAT-ODO 12907 /5 /5 7 x 17" glass n/a /5 5 Nortek 9435 /5 /5 5 MicroCAT 3255 /5 15 37 MicroCAT 3255 /5 16 00 Nortek 8483 // // 16 00 Nortek 8483 // // // // // // MicroCAT 3900 //				1000
$7 \times 17"$ glass n/a $15 \ 5 \ 5 \ 5 \ 5 \ 5 \ 5 \ 5 \ 5 \ 5 \$				15 11
$7 \times 17"$ glass n/a $15 \cdot 55$ Nortek 9435 $15 \cdot 37$ MicroCAT 3255 $15 \cdot 37$ $5 \times 17"$ glass n/a $15 \cdot 37$ MicroCAT 3255 $16 \cdot 00$ Nortek 8483 $10 \cdot 105 \cdot 104 \cdot 5$ $16 \cdot 00$ Nortek 8483 $10 \cdot 105 \cdot 104 \cdot 5$ $16 \cdot 00$ MicroCAT 3900 $16 \cdot 00$ $16 \cdot 00$ MicroCAT-ODO 10520 $16 \cdot 00$ $16 \cdot 15$ Nortek 8492 $16 \cdot 25$ $16 \cdot 25$ Nortek 8492 $16 \cdot 25$ $16 \cdot 25$ MicroCAT 6802 $16 \cdot 25$ $16 \cdot 50$ MicroCAT 781 $16 \cdot 50$ $16 \cdot 50$ Nortek 9204 $16 \cdot 50$ $16 \cdot 50$ Nortek 9204 $16 \cdot 50$ $16 \cdot 50$ MicroCAT 6799 $16 \cdot 50$ $16 \cdot 50$ MicroCAT 6799 $16 \cdot 50$ $16 \cdot 50$ Acoustic Release #1 0246 released $10 \cdot 57$ Acoustic Release #2 1465 $16 \cdot 50$	MicroCAT-ODO	12907 /		1530
MicroCAT 3255 1537 $5 \times 17"$ glass n/a 2 $imp p sions$ 1600 Nortek 8483 1600 1600 MicroCAT 3900 1600 1600 MicroCAT 3900 1600 1600 MicroCAT 3900 1600 1600 MicroCAT 3900 16020 1602 S x 17" glass n/a 1620 16027 MicroCAT 6802 16027 16027 MicroCAT 7681 16520 16520 MicroCAT 7681 16520 16520 S x 17" glass n/a $5mp$ loded 16520 Nortek 9204 16550 16520 MicroCAT 6799 16550 16520 MicroCAT 6799 16550 16520 Acoustic Release #1 0246 161520 16550 Acoustic Release #2 1465 161590 161590	7 x 17" glass			IFRE
MicroCAT 3255 1535 $5 \times 17"$ glass n/a 2 imp a_{5100} 1600 Nortek 8483 imp a_{5100} 1600 MicroCAT 3900 1600 1600 MicroCAT-ODO 10520 1600 1600 $5 \times 17"$ glass n/a 1620 1625 Nortek 8492 imf imf MicroCAT 6802 imf imf MicroCAT 781 imf imf MicroCAT 781 imf imf $5 \times 17"$ glass n/a $5imf$ $16:50$ Nortek 9204 $16:50$ $6x17"$ glass $16:50$ MicroCAT 6799 $16:50$ $6x17"$ glass $1/a$ $16:50$ Acoustic Release #1 0246 $mleised$ $16:50$ $16:50$ Acoustic Release #2 1465 $16:50$ $16:50$ $16:50$	Nortek			1537
$5 \times 17"$ glass n/a 1 1 mp 1600 Nortek 8483 1 1 600 1 600 MicroCAT 3900 1 600 1 600 1 600 MicroCAT 3900 1 600 1 600 1 600 S × 17" glass n/a 1 6125 1 6125 6002 6027 MicroCAT 6802 1 6125 6027 16227 6027 6027 6027 MicroCAT 6802 1 61257 6027 16277 66277 MicroCAT 7681 1 61550 6500 16550 6500 Nortek 9204 1 65500 165500 65000 1655000 MicroCAT 6799 1 $65500000000000000000000000000000000000$		3255		
Nortek 8483 16.04 MicroCAT 3900 16.04 MicroCAT-ODO 10520 16.07 $5 \times 17"$ glass n/a 16.25 Nortek 8492			2 implesions	
MicroCAT-ODO 10520 16 0 0 $5 \times 17"$ glass n/a 16 2 5 Nortek 8492 16 2 5 MicroCAT 6802 16 2 7 MicroCAT 7681 16 2 7 MicroCAT 7681 16 5 0 S x 17" glass n/a 5 m ploded Nortek 9204 16 5 0 MicroCAT 6799 16 5 0 MicroCAT 6799 16 5 0 MicroCAT 10 5 0 16 5 0 Acoustic Release #1 0246 released 16 5 0 Acoustic Release #2 1465 16 5 0 16 5 0				11
$5 \times 17"$ glass n/a 1.6 ± 5 Nortek 8492 1.6 ± 5 MicroCAT 6802 1.6 ± 5 MicroCAT 7681 1.6 ± 5 $5 \times 17"$ glass n/a 1.6 ± 5 Nortek 9204 1.6 ± 5 MicroCAT 6799 1.6 ± 5 Acoustic Release #1 0246 released 1.6 ± 5 Acoustic Release #2 1465 1.6 ± 5 1.6 ± 5				1604
Nortek 8492 Image: Constraint of the second				16 07
MicroCAT 6802 16 76 MicroCAT 7681 16 45 5 x 17" glass n/a 5 16 5 Nortek 9204 16 5 6 MicroCAT 6799 16 5 6 MicroCAT 6799 16 5 6 MicroCAT 6799 16 5 6 6x 17" glass n/a 10 5 7 Acoustic Release #1 0246 released 10 5 6 Acoustic Release #2 1465 16 5 6 16 5				1625
MicroCAT 7681 16 45 5 x 17" glass n/a 5 16 5 Nortek 9204 16 5 16 MicroCAT 6799 16 5 6 MicroCAT 6799 16 5 6 6x 17" glass n/a 16 5 7 Acoustic Release #1 0246 released 16 5 Acoustic Release #2 1465 16 5 6			/	Ler ba
5 x 17" glass n/a 5 imploded. 16 : 5 C Nortek 9204 16 : 5 C MicroCAT 6799 16 : 5 C 6x 17" glass n/a 16 : 5 C Acoustic Release #1 0246 releised. 16 : 5 G Acoustic Release #2 1465 16 : 5 G 16 : 5 G				1027
Nortek 9204 16:50 MicroCAT 6799 16:56 6x 17" glass n/a 16:57 Acoustic Release #1 0246 releved 10:57 Acoustic Release #2 1465 16:57			5 implication	16:45
MicroCAT 6799 16:56 6x 17" glass n/a 16:57 Acoustic Release #1 0246 releved 10:57 Acoustic Release #2 1465 16:57		0004	flocket.	10:50
6x 17" glass n/a 16:57 Acoustic Release #1 0246 released 10:57 Acoustic Release #2 1465 16:57			7	110 - 10
Acoustic Release #1 0246 released 10:59 Acoustic Release #2 1465 (6:59				
Acoustic Release #2 1465			relaised	
				1. 0
Ascent Rate <u>20 m/min</u>			1	1 0 3 1
	Ascent Rate	í	Om/min.	

					1
	1 48:03	milia and			
	Ranging				1
12011	Time	Range 1	Range 2	Command/comment	M
0246	12:00:00	4764	4765	ALM+ARM	2
1465	12:02:30	4 FOQ	4765	11 11	
	12:03:10	4765	4765	10 4	
0248	12:08:00		4705	ALM + Release velense	oL
	12:09:00	4725	4718		-
	12:10:02	4681	4676	HAM ARM.	
	12:11:00		4643.	<i>l</i> . <i>l</i> .	
	12:12:00		2200	(L /.	
	12:13:00		4585		
	12:15:00		4534	le li	D.
	12:18:00	4466	4464		
	12:23:00		4346	CLARKE COULANT	
			4320		
1465	12:25.00		4304	ARM DIAG vertical	
	122600	4284	4281	VERT - 8.3 balt v	- 1465 relase
	12:28:00	4243	4240		
	11:29:00	100.0	0.000	0.010 10.000	
0246.	12:53:00	3820	3819.	ARM ARM	
	12:54:00	3800	3799		min,
	13:07:00	3767	3766	pings on.	-
	13:04:00	3766	3766.	The second second	
	1306 00	3766	3766	suil mover @ 13:09.	
	1311 00	3755	3755]]
75.	1314.00	3737	3735.		6
,0 60	132000	3662	3660.		
114	132400	3602	3601		1000
F 96 16 31	132200	3558 3462	3556 3460		830m Ship moved
16 31	133300	3406	3429	COMPANY COMPANY	Release hype
	133800	3431 3398	3398		V 365m
	134100	3413	3413		0.01
	134200	3419	3419	X	
	1343	3425	3425		Moun Sw
	134900	3421	3421		
	135000	3412	3411		
	135100	3403 3391	3402		
	135200	3378	3389 3377		
	135400	3361		×	
			3353		
		335.5			
	1355	3353 3317			
	1355	3317	3316		
	1355				

Mooring WB2			
		Cruise DY	129
			1-1
NB: all times recorded i	n GMT	1071	11
		Site arrival time	itw.
Time of hist ranging	J ł		
		and a state of the	
ITEM	SER NO	COMMENT	TIME
Recovery Line	n/a	13:48 grappled	13:48
30" Syntactic	30-05		13:56
with Iridium beacon	C02-043	ID: 300234061667220	
and light	A08-080	1	
MicroCAT	4062	worm in cage/quard	13:57
Nortek	12700 ✓		14:00
MicroCAT	4060	righting Jourea	14:00
Nortek	14732 √	areas of shudding	14:05
MicroCAT	7361 🗸		14:05
MicroCAT	4070 ~		14:12
	J08541-	7	
			14:24
		7	
	the second se		
			14:26
			14:33
			14:38
			1412*
			14:50
			14:52
			14:52
			15:02
			15:08
			15:11 15:14
		5	15:18 15 26
			15:26
		touched upprovided 1.14 (Ke)	15:34
		hangua wordinge a bottom	15:34
			15:50
Nortek		12.772	15:55
	J17050-	1	
49" telemetry syntactic	002	tanded	16:08
with Argos beacon	A08-076	antenna intact was on	
	Time of first ranging ITEM Recovery Line 30" Syntactic with Iridium beacon and light MicroCAT Nortek MicroCAT Nortek MicroCAT MicroCAT MicroCAT 49" telemetry syntactic with Argos beacon and light MicroCAT 5 x clamp-on glass Nortek MicroCAT 6 x clamp-on glass Nortek MicroCAT 4 x clamp-on glass Nortek MicroCAT 5 x clamp-on glass Nortek MicroCAT MicroCAT 5 x clamp-on glass Nortek MicroCAT MicroCAT 5 x clamp-on glass Nortek MicroCAT Nortek MicroCAT Nortek MicroCAT Nortek MicroCAT Nortek MicroCAT Nortek MicroCAT S x clamp-on glass MicroCAT Nortek MicroCAT MicroCAT MicroCAT Nortek MicroCAT MicroCAT <td>Time of first rangingITEMSER NORecovery Linen/a30" Syntactic30-05with Iridium beaconC02-043*and lightA08-080*MicroCAT4062Nortek12700MicroCAT4060Nortek14732*MicroCAT4060Nortek14732*MicroCAT407049" telemetry syntactic001001-with Argos beaconY01-010*and lightB11-018*MicroCAT59925 x clamp-on glassn/aNortek14736MicroCAT4800MicroCAT5991MicroCAT5991MicroCAT59934 x clamp-on glassn/aNortek14787MicroCAT59934 x clamp-on glassn/aNortek14787MicroCAT5993MicroCAT4475MicroCAT5989MicroCAT5989MicroCAT5989MicroCAT5989MicroCAT7470MicroCAT7470MicroCAT7470MicroCAT5989MicroCAT5989MicroCAT7470MicroCAT7470MicroCAT7470MicroCAT7470MicroCAT7470MicroCAT7470MicroCAT7470MicroCAT7470MicroCAT7470</td> <td>Time of first rangingItem of first rangingItem of a SER NOCOMMENTRecovery Linen/a13:4% guppted30° Syntactic30-0530:0234061667220and lightA08-080MicroCATMicroCAT4062worm in Cage/guardNortek12700highty foultedNortek12700highty foultedNortek14732arcas of shulddingMicroCAT7361fangles cut white wireMicroCAT7361fangles cut white wireMicroCAT108541-fangles cut white wireMicroCAT90541-fangles cut white wireMicroCAT5992fangles cut white wireMicroCAT5992fangles cut white wireMicroCAT4600MicroCATMicroCAT5992fangles cut white wireMicroCAT461fanglesMicroCAT5993fanglesNortek14786fanglesMicroCAT4461fanglesMicroCAT5993fanglesMicroCAT5993fanglesMicroCAT4755fangled wireMicroCAT14757fangled wireMicroCAT12722fangled wireMicroCAT1475fangled wireMicroCAT170fangled wireMicroCAT17050-fangled wireMicroCAT17050-fangledMicroCAT17050-fangledMicroCAT17050-fangled</td>	Time of first rangingITEMSER NORecovery Linen/a30" Syntactic30-05with Iridium beaconC02-043*and lightA08-080*MicroCAT4062Nortek12700MicroCAT4060Nortek14732*MicroCAT4060Nortek14732*MicroCAT407049" telemetry syntactic001001-with Argos beaconY01-010*and lightB11-018*MicroCAT59925 x clamp-on glassn/aNortek14736MicroCAT4800MicroCAT5991MicroCAT5991MicroCAT59934 x clamp-on glassn/aNortek14787MicroCAT59934 x clamp-on glassn/aNortek14787MicroCAT5993MicroCAT4475MicroCAT5989MicroCAT5989MicroCAT5989MicroCAT5989MicroCAT7470MicroCAT7470MicroCAT7470MicroCAT5989MicroCAT5989MicroCAT7470MicroCAT7470MicroCAT7470MicroCAT7470MicroCAT7470MicroCAT7470MicroCAT7470MicroCAT7470MicroCAT7470	Time of first rangingItem of first rangingItem of a SER NOCOMMENTRecovery Linen/a13:4% guppted30° Syntactic30-0530:0234061667220and lightA08-080MicroCATMicroCAT4062worm in Cage/guardNortek12700highty foultedNortek12700highty foultedNortek14732arcas of shulddingMicroCAT7361fangles cut white wireMicroCAT7361fangles cut white wireMicroCAT108541-fangles cut white wireMicroCAT90541-fangles cut white wireMicroCAT5992fangles cut white wireMicroCAT5992fangles cut white wireMicroCAT4600MicroCATMicroCAT5992fangles cut white wireMicroCAT461fanglesMicroCAT5993fanglesNortek14786fanglesMicroCAT4461fanglesMicroCAT5993fanglesMicroCAT5993fanglesMicroCAT4755fangled wireMicroCAT14757fangled wireMicroCAT12722fangled wireMicroCAT1475fangled wireMicroCAT170fangled wireMicroCAT17050-fangled wireMicroCAT17050-fangledMicroCAT17050-fangledMicroCAT17050-fangled

	al manena an			
MicroCAT		4799 -		1608
MicroCAT	t time	4178 1 54	sapping reels	1640
2 x clamp-on	glass	n/a	mipheries	164
Nortek		9409 🗸		(64
4 x clamp-on	n glass	n/a		165
MicroCAT		7362	CLARKER MARTIN	165 15:3
MicroCAT		4701	470 %	
10 x 17" gla	SS	n/a	000	1534
Acoustic Rel	ease #1	0920		15:34
Acoustic Rel	ease #2	1345		
Ranging	11		All finished 17=17	
Time [2]:	Range 1	Range 2	Command/comment	terre in .
12:50:00	7907	2778	ARMAAAM	
12:58:15		3900	ARM + ARM,	
12:59:70		3901	ALM+DIHG Vartical ARM+REL PERER 1'+" allase	8.4V.
12:00:15	3901	3901	ARM + REL release	04
13:01:15	-3805	3791	ALMEARM.	ch
13:02:15	3	3681	ALM = ARM.	
13:03:15		7402		
13:04:15	3374	3463	~ 100 m/min	
13:03.07		-	~ ice nimin	
•				
01				Contra
				DOI: NOT
			N TATA	
2111				
			The second second	
			LICE THE	261746
			Der Ny	
				ALC: NOT THE REPORT OF



Appendix C: Logsheets of deployed moorings

	RAPID-AMOC MOORING	J LOGSHEE		
	Mooring WB4L 14	AT	Cruise DY129	
	NB: all times recorded in GI	. 1/2021	Site arrival time US:00	
	Setup distance	Oatloca		-
		03	End time 18:10	
	Start Position			-
	Latitude 26.47	185 LO	ngitude75.71025	
	ITEM	SER NO	COMMENT	TIME
	Recovery line	n/a		18:03
	31" syntactic float	n/a		18:05
	with Light	702-018		
	Argos or Iridium Beacon		Beacon ID = 129576/ C02348B	10 - 7
	36" syntactic float	n/a		18:07
1	with Light	E 02 -027	Beacon ID = 300434063352490	
	Argos or Iridium Beacon SBE26/53		Beacon ID = 300434063352490.	
	SBE26/53	0085		
	Acoustic Release #1 (tripod)	2074	Record codes below	
	Acoustic Release #2 (tripod)	0316	Record codes below	
	600kg Anchor	n/a		18:10:2
	looong Anchoi	jina .		10
	Release #1 arm code Release #1 release cod	e		
0	Release #2 arm code Release #2 release cod Argos beacon #1 ID Anchor Drop Position Latitude <u>26.4718</u>	12 35 N LO	$ration = \frac{75 \cdot 71024}{75 \cdot 71024} W$	
	Release #2 release cod Argos beacon #1 ID Anchor Drop Position Latitude <u>26.4718</u> Uncorrected water dep Corrected water depth	<u>12</u> <u>35</u> N Lo th 4655 46°		

RAPID-AMOC MOORI	NG LOGSHEE	T DEPLOYMENT	
Mooring WB4		Cruise DY129 DY1	29
NB: all times recorded in	GMT		
	JAN/2021	Site arrival time	night
Setup distance	4.59nm	Frankling	
Start time	4210:48	End time	
Start Position	6)10	ngitude 75°43	
Latitude <u>26-27</u> 26.50		75.77964W	
		COMMENT	TIME
ITEM	SER NO	COMINIENT	
Recovery Line	n/a		14:10
3 TRYMSYN floats	n/a		14:11
MicroCAT	6819		
MicroCAT-ODO	12834	01 ADCP 5817	14:11
40" syntactic + ADCP			17.21
with beacon		ID: 300234061667230	
and light	A08-079		111:20
Nortek	5889		14:21
MicroCAT	6801	plug tacing forward > down	14:23
MicroCAT	3214	PFF	14:27
49" syntactic	J06219-00		14:34
with beacon		ID: 30234061668230	
and light	208-052	-	11.71
MicroCAT	5773		14:36
MicroCAT	5762		14:39
Nortek	5890	bouncing on deck	> 14:46
MicroCAT	7363		14:46
MicroCAT-ODO	12835		14:52
MicroCAT	5246		
Nortek	5893		14:59
MicroCAT	11424		
MicroCAT-ODO	12910		15:01
MicroCAT	n/a	Otto 127 all orange	15:07
12 x Orange CF-16s	n/a 13588	Crocy ice un orange	15:24
Nortek	4464	0	15:25
MicroCAT	5967	\$300m in 11 min	15:36
Nortek			15:31
MicroCAT-ODO	12965	5	15:44
5 x yellow CF-16s	n/a	Hala de Frak	15:40
MicroCAT	5763	Thefne glass floats	15:57
5 x yellow CF-16s	n/a 6049	2 iglassafter	15:57
Nortek	3265	I plug facing up	16:02
MicroCAT	1211	11 - 1 - 10	11.02

5 x yellow CF-16s	n/a (500 m wire + floats =	15min 16:17
MicroCAT	6323	16 19
5 x yellow CF-16s	n/a	16:36
Nortek	6083	16:38
MicroCAT	4719	1639
5 x yellow CF-16s	n/a	1659
MicroCAT	6800	1201
MicroCAT-ODO	12966	1701
5 x yellow CF-16s	n/a	1717
Nortek	6119	17 19
MicroCAT	6326	1721
MicroCAT	3934	1738
Nortek	6132	1740
10 x glass	n/a	1747
Acoustic Release 1	365	70:02:07
Acoustic Release 2	1350	20:02:07
2800kg Anchor	n/a	20:02:07

Release #1 arm code Release #1 release code Release #2 arm code Release #2 release code Argøs beacon #1 ID Iridium Argøs beacon #2 ID

<u>30023406</u>1667230 <u>30023406</u>1668230

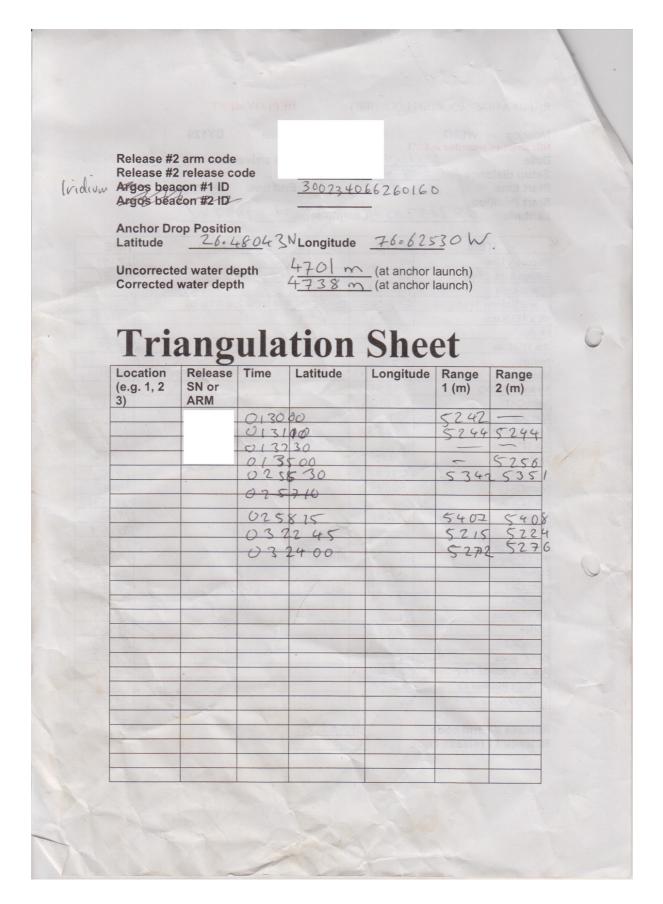
Anchor Drop Position Latitude <u>26.4462</u>9N Longitude <u>-75.7</u>2198W

Uncorrected water depth Corrected water depth 4657 (at anchor launch) 4693 m (at anchor launch)

109

RAPID-AMOC MOORI	NG LOGSHEE	T DEPLOYMENT	
Mooring WBH2		Cruise DY129	
NB: all times recorded in			
	11/2021	Site arrival time 18:1	30 cranes a
Setup distance	2.76 nm 2.2.		2.440
	:41:01	End time 21:4	2.49
Start Position	STOCTN.	ngitude 76.52857W	
Latitude 10 Co	5 60) T LO	$\frac{1}{10000000000000000000000000000000000$	
ITEM	SER NO	COMMENT	TIME
Recovery Line	n/a	Internet	18:41
Billings float (4)	n/a	ales water capter	18:41
with Light	A08-082	The second secon	000100
and Beacon Iridium	G06-033	ID: 300234066260160	
10 x 17" glass		6+4) 18:44
Nortek	6176	· · · · · · · · · · · · · · · · · · ·	5
2 x 17" glass		TALL REPAIR CONSIST	\$18:59
Nortek	6516	Contraction of the second	10.01
MicroCAT	3215	relates Time Estimate	7 19:01
MicroCAT-ODO	20255	200m in Emin	
MicroCAT	6120	ARIA	19:07
MicroCAT	4712		19113
MicroCAT-ODO	20253	2	19:20
7 x 17" glass	n/a	7200 m in Et min	19:27
Nortek	6747	1	19:28
MicroCAT	5767		19:32
MicroCAT	3251	and a starte in the	19:47
5 x 17" glass			19:54
Nortek	6260		19:56
MicroCAT	6840	(67 min torum i widget)	20:04
MicroCAT-ODO	20254		20:10
5 x 17" glass	n/a	(\$6 min to run widget)	20:21
Nortek	6751	5	20:21
MicroCAT	5779	end clamp replaced	20:29
MicroCAT	5779		20:43
5 x 17" glass	n/a		20:54
Nortek	6753		20:54
	6824		20:58
MicroCAT	the state of the s		
MicroCAT 6x 17" glass	n/a		21:02
MicroCAT	and the second	1	21:02

Release #1 arm code Release #1 release code



		DEPLOYMENT	
RAPID-AMOC MOOR	ING LOGSHEET		
Mooring WB2L14		Cruise DY129	
NB: all times recorded in Date	JAN 2021	Site arrival time	
Setup distance	BNM onte 0:32	Jet End time 20:39:10	
			•
Start Position 26.5	0336 N Lor	ngitude 76.74368W.	
			TIME
ITEM	SER NO	COMMENT	ZO:3
Recovery line	n/a	1 2 2 57 0 Al	20:3
31" syntactic float	n/a	508353-004	2000
with Light-	-101 012	Beacon ID = 46494/3FA286	
Argos or Iridium Bea		J19322-001	20:
34" syntactic float	n/a A08-078	1	-
with Light		Beacon ID = 300234061662220	
Argos-or Iridium Bea	0081		
SBE26/53	0060		
SBE26/53 Acoustic Release #1 (trip		Record codes below	
			0.11
Acoustic Release #2 (trip 600kg Anchor Release #1 arm coo	bod) <u>Z4</u> 8 n/a	Record codes below	20%
Acoustic Release #2 (trip 600kg Anchor Release #1 arm coor Release #1 release Release #2 arm coor Release #2 release Argos beacon #1 II Anchor Drop Posit Latitude <u>2.6</u>	$\frac{de}{n/a}$ $\frac{de}{code}$	ecord codes below ongitude 76.74423 W 49 m (at anchor launch)	20:
Acoustic Release #2 (trip 600kg Anchor Release #1 arm coor Release #1 release Release #2 arm coor Release #2 release Argos beacon #1 II Anchor Drop Positi Latitude <u>2.6</u>	$\frac{de}{n/a}$ $\frac{de}{code}$	ecord codes below ongitude 76.74423 W 49 m (at anchor launch)	20:
Acoustic Release #2 (trip 600kg Anchor Release #1 arm coo Release #1 release Release #2 arm coo Release #2 release Argos beacon #1 II Anchor Drop Positi Latitude <u>2.6</u> Uncorrected water do	$\frac{de}{n/a}$ $\frac{de}{n/a}$ $\frac{de}{code}$ $$	ecord codes below ongitude 76.74423 W 49 m (at anchor launch)	20:
Acoustic Release #2 (trip 600kg Anchor Release #1 arm coor Release #1 release Release #2 arm coor Release #2 release Argos beacon #1 II Anchor Drop Positi Latitude <u>2.6</u> Uncorrected water do 2.0: 2.0:	$\frac{de}{n/a}$ $\frac{de}{n/a}$ $\frac{de}{code}$ $\frac{de}{code}$ $\frac{de}{code}$ $\frac{de}{code}$ $\frac{de}{code}$ $\frac{de}{20344N}$ $\frac{384}{28}$ $\frac{22700}{23-20}$	$\frac{\text{Record codes below}}{\text{ongitude} \frac{76 \cdot 74423}{4423} \text{ W}}$ $\frac{49 \text{ m}}{68} (\text{at anchor launch})$ $50.61 5055$	20:
Acoustic Release #2 (trip 600kg Anchor Release #1 arm coor Release #1 release Release #2 arm coor Release #2 release Argos beacon #1 II Anchor Drop Positi Latitude <u>2.6</u> Uncorrected water do 2.0: 2.0:	$\frac{de}{n/a}$ $\frac{de}{n/a}$ $\frac{de}{code}$ $\frac{de}{code}$ $\frac{de}{code}$ $\frac{de}{code}$ $\frac{de}{code}$ $\frac{de}{20344N}$ $\frac{384}{28}$ $\frac{22700}{23-20}$	$\frac{\text{Record codes below}}{\text{ongitude} \frac{76 \cdot 74423}{4423} \text{ W}}$ $\frac{49 \text{ m}}{68} (\text{at anchor launch})$ $50.61 5055$	20:
Acoustic Release #2 (trip 600kg Anchor Release #1 arm coor Release #1 release Release #2 arm coor Release #2 release Argos beacon #1 II Anchor Drop Positi Latitude <u>2.6</u> Uncorrected water do 2.0: 2.0:	$\frac{de}{code}$	$\frac{\text{Record codes below}}{\text{ongitude } \frac{76.74423}{(\text{at anchor launch})}}{\frac{68}{(\text{at anchor launch})}}$	20:
Acoustic Release #2 (trip 600kg Anchor Release #1 arm coor Release #1 release Release #2 arm coor Release #2 release Argos beacon #1 II Anchor Drop Positi Latitude <u>2.6</u> Uncorrected water do 2.0: 2.0:	$\frac{de}{n/a}$ d	Record codes below ongitude 76.74423 W 49 m (at anchor launch) $\overline{68}$ (at anchor launch) $\overline{5061}$ $\overline{5055}$ 5012 $5008 4465$	20:
Acoustic Release #2 (trip 600kg Anchor Release #1 arm coor Release #1 release Release #2 arm coor Release #2 release Argos beacon #1 II Anchor Drop Positi Latitude <u>2.6</u> Uncorrected water Corrected water du 2.0: 2.2 2.2	$\frac{de}{code} \\ \frac{de}{code} \\ \frac{de}{code} \\ \frac{de}{code} \\ \frac{de}{code} \\ \frac{50344}{2344} \\ \frac{384}{2} \\ \frac{22700}{2330} \\ \frac{23700}{2330} \\ \frac{2430}{2510} \\ \frac{2510}{2} \\ \frac{100}{2} $	ecord codes below $\frac{149}{100} = \frac{76.74423}{100}$ $\frac{149}{100} = \frac{76.74423}{100}$ $\frac{149}{100} = \frac{100}{100}$ $\frac{140}{100} = \frac{100}{100}$ $\frac{140}{100} = \frac{100}{100}$ $\frac{100}{100} = \frac{100}{100}$	20:
Acoustic Release #2 (trip 600kg Anchor Release #1 arm coor Release #1 release Release #2 arm coor Release #2 release Argos beacon #1 II Anchor Drop Positi Latitude <u>2.6</u> Uncorrected water Corrected water du 2.0: 2.2 2.2	$\frac{de}{code} \\ \frac{de}{code} \\ \frac{de}{code} \\ \frac{de}{code} \\ \frac{de}{code} \\ \frac{50344}{2344} \\ \frac{384}{2} \\ \frac{22700}{2330} \\ \frac{23700}{2330} \\ \frac{2430}{2510} \\ \frac{2510}{2} \\ \frac{100}{2} $	Record codes below ongitude 76.74423 W 49 m (at anchor launch) 68 (at anchor launch) 50.61 505550.12 $5008 44.65$	20:

RAPID-AMOC MOOI	RING LOGSHEET	DEPLOYMENT	
Mooring WB2		Cruise DY129	
NB: all times recorded	IN GMT	Cite enviral time (1)/3/	nicht.
	[DEC/2021	Site arrival time	<u></u>
Setup distance	4.0 NM. 14:30	End time -ttt [8:38:47
Start time Start Position			
Latitude 26	4640ZMLong	itude 76.69241W	
	-10		ACIENTIAL CONTRACT
ITEM	SER NO	COMMENT	TIME
Recovery line	n/a		14:4
3 x Mini-Trimsyns	n/a		14:4
MicroCAT	5891		B
30" syntactic	30-04		14:4
with Light	B11-019	- 2	
Argos or Iridium Bea	acon G06-034 B	eacon ID = ?	111.110
Nortek	9266		14:49
MicroCAT	5982		14:51
51" syntactic	51-02		15:00
with Light	X01-048	- 7	-
Argos or Iridium Bea		eacon ID = 300 234063269 82	0
Nortek	9402		15:01
MicroCAT	3928	DINE INTERNET	15:1
MicroCAT	3282	in the second	15:0
MicroCAT	4717		15:1
2 x 17" glass	n/a		15:1
Nortek	9406	Sense	15:1
RBR-SoloT	100255	2 cable this + duct tapes does	15:2
MicroCAT	3225	F	15:2
RBR-SoloT	100268		15:2
RBR-SoloT	100269		15:2
RBR-SoloT	100272		15:2
MicroCAT	3913		15:3
RBR-SoloT	100279		15:34
2 x 17" glass	n/a		15:4
Nortek	9439		15:4
MicroCAT	5239		15:4
RBR-SoloT	100274		. 15:4
MicroCAT	6126	A Marsh Alean old	15:4
RBR-SoloT	100275		15:4
RBR-SoloT	100266	and the fair of the second	15:5
RBR-SoloT	100277		15:5
MicroCAT	. 5776		15:5
	n/a		16:0
10 x 17" glass	9444		16:0

MicroCAT	6814	16012-04-5	16:11
Nortek	13650	40 40 40 40 40 AD AD AD	16:20
MicroCAT	5782		16:21
5 x 17" glass	n/a	101	16:32
MicroCAT	5768	+ RBR C3 203219	16:37
MicroCAT	5243		1645
Nortek	5897	1000 11 12 1 1 1 1 1 1 1 1 1 1 1 1 1 1 1	16 50
5 x 17" glass			16 59
MicroCAT	6798	No mark	1700
RBR Concerto3		1584	The second state
MicroCAT	6808		1714
2 x 17" glass			17-22
Nortek	5899	the second from and second	1727
5 x 17" glass	n/a		1232
MicroCAT	5983		1734
MicroCAT	4305		1750
10 x 17" glass	n/a		17 55
Acoustic Release #1	916	Record codes below	

Release #1 arm code Release #1 release code Release #2 arm code Release #2 release code Argos beacon #1 ID Argos beacon #2 ID

300234063269820

Anchor Drop Position Latitude 26.51857

Longitude 76.74329W.

Uncorrected water depth Corrected water depth

3754 (at anchor launch) 771 (at anchor launch)

No reply from release #2 While triangulating

114

/				
			1 i .	
	RAPID-AMOC MOORI	NG LOGSHEE	T DEPLOYMENT	
	Mooring WBADCI NB: all times recorded in		Cruise DY129	
	Date 6 m	JAN 702	Site arrival time	0
	Setup distance Start time	target	End time 20:11	:22
	Start Position Latitude 26.53	034NL0	ongitude <u>76.86754</u>	
	ITEM	SER NO	COMMENT	TIME
	Recovery line	n/a		20:05
	Syntactic float	n/a	516297-001	20:07
	with Light	A1556		
	Iridium Beacon	72/1.7	Beacon ID = 300234061666230	0
-	ADCP	23643	Depend and an holow	
	Acoustic Release #1	824	Record codes below	
	Acoustic Release #2	250	Record codes below	20:11:22
	800kg Anchor	n/a		LU e HeL
REDEVM	Release #2 arm code Release #2 release co Argos beacon #1 ID Argos beacon #2 ID	ode 3	00234081666230	
C)	Release #2 release co Argos beacon #1 ID	ode <u>3</u> n <u>55</u> N Lo epth <u>5</u>	$\frac{76.801540}{568m}$ (at anchor launch)	
CO MULTO	Release #2 release co Argos beacon #1 ID Argos beacon #2 ID Anchor Drop Position Latitude 26 - 5302 Uncorrected water de	ode $\frac{3}{3}$ n $\frac{55}{55}$ N Lc epth $\frac{5}{5}$	$\frac{-50 \text{ m}}{568 \text{ m}}$ (at anchor launch) (at anchor launch)	
C	Release #2 release co Argos beacon #1 ID Argos beacon #2 ID Anchor Drop Position Latitude 26 - 5302 Uncorrected water de	ode $\frac{3}{3}$ n $\frac{55}{55}$ N Lc epth $\frac{5}{5}$	bingitude 76.80754W	
C 22010M	Release #2 release co Argos beacon #1 ID Argos beacon #2 ID Anchor Drop Position Latitude 26 - 5302 Uncorrected water de	ode $\frac{3}{3}$ n $\frac{55}{55}$ N Lc epth $\frac{5}{5}$	$\frac{-}{500}$ (at anchor launch) $\frac{-500}{-568}$ (at anchor launch) (at anchor launch) -000 - 1391	
C	Release #2 release co Argos beacon #1 ID Argos beacon #2 ID Anchor Drop Position Latitude 26 - 5302 Uncorrected water de	ode $\frac{3}{5}$ n 55 N Lo epth 5 th $21 : 16 :$ 21 : 16 :	$\frac{-}{500}$ (at anchor launch) $\frac{-500}{-568}$ (at anchor launch) (at anchor launch) -000 - 1391	
M01012	Release #2 release co Argos beacon #1 ID Argos beacon #2 ID Anchor Drop Position Latitude 26 - 5302 Uncorrected water de	ode $\frac{3}{3}$ n 55 N Lo epth 5 th $21:16:20$ 21:16:20 21:16:20 21:16:20 21:16:20 21:16:20	$\frac{-}{500} = \frac{76.80754}{540}$ $\frac{-60m}{568m}$ (at anchor launch) $\frac{-60m}{568m}$ (at anchor launch) $\frac{-}{568m} = 1391$ $\frac{-}{30} = 1410 = 1417$ $\frac{-}{510} = 1566$	
WN1017	Release #2 release co Argos beacon #1 ID Argos beacon #2 ID Anchor Drop Position Latitude 26 - 5302 Uncorrected water de	ode $\frac{3}{3}$ n 55 N Lo epth 5 th $21:16:20$ 21:16:20 21:16:20 21:16:20 21:16:20 21:16:20 21:16:20 21:16:20 21:16:20	$\frac{-500}{568} = \frac{76.86754}{1391}$ $\frac{-60}{568} = \frac{1391}{(at anchor launch)}$ $= 0.6 = 1391$ $= 3.0 1.410 1.417$ $= 15.66$ $= 1616 1.624$	
MNTO17	Release #2 release co Argos beacon #1 ID Argos beacon #2 ID Anchor Drop Position Latitude 26 - 5302 Uncorrected water de	ode $\frac{3}{3}$ n 55 N Lo epth 5 21:16: 21:55:	$\frac{-}{60 \text{ m}} (\text{at anchor launch}) \\ \frac{-60 \text{ m}}{568 \text{ m}} (\text{at anchor launch}) \\ \frac{-60 \text{ m}}{568 \text{ m}} (\text{at anchor launch}) \\ \frac{-60 \text{ m}}{568 \text{ m}} (\text{at anchor launch}) \\ \frac{-60 \text{ m}}{568 \text{ m}} (\text{at anchor launch}) \\ \frac{-60 \text{ m}}{568 \text{ m}} (\text{at anchor launch}) \\ \frac{-60 \text{ m}}{568 \text{ m}} (\text{at anchor launch}) \\ \frac{-60 \text{ m}}{568 \text{ m}} (\text{at anchor launch}) \\ \frac{-60 \text{ m}}{568 \text{ m}} (\text{at anchor launch}) \\ \frac{-60 \text{ m}}{568 \text{ m}} (\text{at anchor launch}) \\ \frac{-60 \text{ m}}{568 \text{ m}} (\text{at anchor launch}) \\ \frac{-60 \text{ m}}{568 \text{ m}} (\text{at anchor launch}) \\ \frac{-60 \text{ m}}{568 \text{ m}} (\text{at anchor launch}) \\ \frac{-60 \text{ m}}{568 \text{ m}} (\text{at anchor launch}) \\ \frac{-60 \text{ m}}{568 \text{ m}} (\text{at anchor launch}) \\ \frac{-60 \text{ m}}{568 \text{ m}} (\text{at anchor launch}) \\ \frac{-60 \text{ m}}{568 \text{ m}} (\text{at anchor launch}) \\ \frac{-60 \text{ m}}{568 \text{ m}} (\text{at anchor launch}) \\ \frac{-60 \text{ m}}{568 \text{ m}} (\text{at anchor launch}) \\ \frac{-60 \text{ m}}{568 \text{ m}} (\text{at anchor launch}) \\ \frac{-60 \text{ m}}{568 \text{ m}} (\text{at anchor launch}) \\ \frac{-60 \text{ m}}{568 \text{ m}} (\text{at anchor launch}) \\ \frac{-60 \text{ m}}{568 \text{ m}} (\text{at anchor launch}) \\ \frac{-60 \text{ m}}{568 \text{ m}} (\text{m}) \\ \frac{-60 \text{ m}}{568 \text{ m}} ($	
C.	Release #2 release co Argos beacon #1 ID Argos beacon #2 ID Anchor Drop Position Latitude 26 - 5302 Uncorrected water de	ode $\frac{3}{3}$ n 55 N Lo epth 5 21:16: 21:55:	$\frac{-}{60 \text{ m}} (\text{at anchor launch}) \\ \frac{-60 \text{ m}}{568 \text{ m}} (\text{at anchor launch}) \\ \frac{-60 \text{ m}}{568 \text{ m}} (\text{at anchor launch}) \\ \frac{-60 \text{ m}}{568 \text{ m}} (\text{at anchor launch}) \\ \frac{-60 \text{ m}}{568 \text{ m}} (\text{at anchor launch}) \\ \frac{-60 \text{ m}}{568 \text{ m}} (\text{at anchor launch}) \\ \frac{-60 \text{ m}}{568 \text{ m}} (\text{at anchor launch}) \\ \frac{-60 \text{ m}}{568 \text{ m}} (\text{at anchor launch}) \\ \frac{-60 \text{ m}}{568 \text{ m}} (\text{at anchor launch}) \\ \frac{-60 \text{ m}}{568 \text{ m}} (\text{at anchor launch}) \\ \frac{-60 \text{ m}}{568 \text{ m}} (\text{at anchor launch}) \\ \frac{-60 \text{ m}}{568 \text{ m}} (\text{at anchor launch}) \\ \frac{-60 \text{ m}}{568 \text{ m}} (\text{at anchor launch}) \\ \frac{-60 \text{ m}}{568 \text{ m}} (\text{at anchor launch}) \\ \frac{-60 \text{ m}}{568 \text{ m}} (\text{at anchor launch}) \\ \frac{-60 \text{ m}}{568 \text{ m}} (\text{at anchor launch}) \\ \frac{-60 \text{ m}}{568 \text{ m}} (\text{at anchor launch}) \\ \frac{-60 \text{ m}}{568 \text{ m}} (\text{at anchor launch}) \\ \frac{-60 \text{ m}}{568 \text{ m}} (\text{at anchor launch}) \\ \frac{-60 \text{ m}}{568 \text{ m}} (\text{at anchor launch}) \\ \frac{-60 \text{ m}}{568 \text{ m}} (\text{at anchor launch}) \\ \frac{-60 \text{ m}}{568 \text{ m}} (\text{at anchor launch}) \\ \frac{-60 \text{ m}}{568 \text{ m}} (\text{at anchor launch}) \\ \frac{-60 \text{ m}}{568 \text{ m}} (\text{m}) \\ \frac{-60 \text{ m}}{568 \text{ m}} ($	
C.	Release #2 release co Argos beacon #1 ID Argos beacon #2 ID Anchor Drop Position Latitude 26 - 5302 Uncorrected water de	ode $\frac{3}{3}$ n 55 N Lo epth 5 21:16: 21:16: 21:16: 21:16: 21:16: 21:16: 21:15: 21:5:	$\frac{-}{60 \text{ m}} (\text{at anchor launch}) \\ \frac{-60 \text{ m}}{568 \text{ m}} (\text{at anchor launch}) \\ \frac{-60 \text{ m}}{568 \text{ m}} (\text{at anchor launch}) \\ \frac{-60 \text{ m}}{568 \text{ m}} (\text{at anchor launch}) \\ \frac{-00 \text{ m}}{568 \text{ m}} (\text{at anchor launch}) \\ \frac{-00 \text{ m}}{568 \text{ m}} (\text{at anchor launch}) \\ \frac{-00 \text{ m}}{568 \text{ m}} (\text{at anchor launch}) \\ \frac{-00 \text{ m}}{568 \text{ m}} (\text{at anchor launch}) \\ \frac{-00 \text{ m}}{568 \text{ m}} (\text{at anchor launch}) \\ \frac{-00 \text{ m}}{568 \text{ m}} (\text{at anchor launch}) \\ \frac{-00 \text{ m}}{568 \text{ m}} (\text{at anchor launch}) \\ \frac{-00 \text{ m}}{568 \text{ m}} (\text{at anchor launch}) \\ \frac{-00 \text{ m}}{568 \text{ m}} (\text{at anchor launch}) \\ \frac{-00 \text{ m}}{568 \text{ m}} (\text{at anchor launch}) \\ \frac{-00 \text{ m}}{568 \text{ m}} (\text{at anchor launch}) \\ \frac{-00 \text{ m}}{568 \text{ m}} (\text{at anchor launch}) \\ \frac{-00 \text{ m}}{568 \text{ m}} (\text{at anchor launch}) \\ \frac{-00 \text{ m}}{568 \text{ m}} (\text{at anchor launch}) \\ \frac{-00 \text{ m}}{568 \text{ m}} (\text{at anchor launch}) \\ \frac{-00 \text{ m}}{568 \text{ m}} (\text{m}) \\ \frac{-00 \text{ m}}{568 $	
MNTOT N	Release #2 release co Argos beacon #1 ID Argos beacon #2 ID Anchor Drop Position Latitude 26 - 5302 Uncorrected water de	ode $\frac{3}{3}$ n 55 N Lo epth 5 21:16: 21:16: 21:16: 21:16: 21:16: 21:16: 21:16: 21:15: 21:5	$\frac{-}{60 \text{ m}} (\text{at anchor launch}) \\ \frac{-60 \text{ m}}{568 \text{ m}} (\text{at anchor launch}) \\ \frac{-60 \text{ m}}{568 \text{ m}} (\text{at anchor launch}) \\ \frac{-60 \text{ m}}{568 \text{ m}} (\text{at anchor launch}) \\ \frac{-60 \text{ m}}{568 \text{ m}} (\text{at anchor launch}) \\ \frac{-60 \text{ m}}{568 \text{ m}} (\text{at anchor launch}) \\ \frac{-60 \text{ m}}{568 \text{ m}} (\text{at anchor launch}) \\ \frac{-60 \text{ m}}{568 \text{ m}} (\text{at anchor launch}) \\ \frac{-60 \text{ m}}{568 \text{ m}} (\text{at anchor launch}) \\ \frac{-60 \text{ m}}{568 \text{ m}} (\text{at anchor launch}) \\ \frac{-60 \text{ m}}{568 \text{ m}} (\text{at anchor launch}) \\ \frac{-60 \text{ m}}{568 \text{ m}} (\text{at anchor launch}) \\ \frac{-60 \text{ m}}{568 \text{ m}} (\text{at anchor launch}) \\ \frac{-60 \text{ m}}{568 \text{ m}} (\text{at anchor launch}) \\ \frac{-60 \text{ m}}{568 \text{ m}} (\text{at anchor launch}) \\ \frac{-60 \text{ m}}{568 \text{ m}} (\text{at anchor launch}) \\ \frac{-60 \text{ m}}{568 \text{ m}} (\text{at anchor launch}) \\ \frac{-60 \text{ m}}{568 \text{ m}} (\text{at anchor launch}) \\ \frac{-60 \text{ m}}{568 \text{ m}} (\text{at anchor launch}) \\ \frac{-60 \text{ m}}{568 \text{ m}} (\text{at anchor launch}) \\ \frac{-60 \text{ m}}{568 \text{ m}} (\text{at anchor launch}) \\ \frac{-60 \text{ m}}{568 \text{ m}} (\text{at anchor launch}) \\ \frac{-60 \text{ m}}{568 \text{ m}} (\text{at anchor launch}) \\ \frac{-60 \text{ m}}{568 \text{ m}} (\text{at anchor launch}) \\ \frac{-60 \text{ m}}{568 \text{ m}} (\text{at anchor launch}) \\ \frac{-60 \text{ m}}{566 \text{ m}} (\text{at anchor launch}) \\ \frac{-60 \text{ m}}{566 \text{ m}} (\text{at anchor launch}) \\ \frac{-60 \text{ m}}{566 \text{ m}} (\text{at anchor launch}) \\ \frac{-60 \text{ m}}{566 \text{ m}} (\text{at anchor launch}) \\ \frac{-60 \text{ m}}{566 \text{ m}} (\text{at anchor launch}) \\ \frac{-60 \text{ m}}{566 \text{ m}} (\text{at anchor launch}) \\ \frac{-60 \text{ m}}{566 \text{ m}} (\text{at anchor launch}) \\ \frac{-60 \text{ m}}{566 \text{ m}} (\text{at anchor launch}) \\ \frac{-60 \text{ m}}{566 \text{ m}} (\text{m}} (m$	6
MN1017	Release #2 release co Argos beacon #1 ID Argos beacon #2 ID Anchor Drop Position Latitude 26 - 5302 Uncorrected water de	ode $\frac{3}{3}$ n 55 N Lo epth 5 21:16: 21:16: 21:16: 21:16: 21:16: 21:16: 21:16: 21:15: 21:5	$\frac{-}{60 \text{ m}} (\text{at anchor launch}) \\ \frac{-60 \text{ m}}{568 \text{ m}} (\text{at anchor launch}) \\ \frac{-60 \text{ m}}{568 \text{ m}} (\text{at anchor launch}) \\ \frac{-60 \text{ m}}{568 \text{ m}} (\text{at anchor launch}) \\ \frac{-00 \text{ m}}{568 \text{ m}} (\text{at anchor launch}) \\ \frac{-00 \text{ m}}{568 \text{ m}} (\text{at anchor launch}) \\ \frac{-00 \text{ m}}{568 \text{ m}} (\text{at anchor launch}) \\ \frac{-00 \text{ m}}{568 \text{ m}} (\text{at anchor launch}) \\ \frac{-00 \text{ m}}{568 \text{ m}} (\text{at anchor launch}) \\ \frac{-00 \text{ m}}{568 \text{ m}} (\text{at anchor launch}) \\ \frac{-00 \text{ m}}{568 \text{ m}} (\text{at anchor launch}) \\ \frac{-00 \text{ m}}{568 \text{ m}} (\text{at anchor launch}) \\ \frac{-00 \text{ m}}{568 \text{ m}} (\text{at anchor launch}) \\ \frac{-00 \text{ m}}{568 \text{ m}} (\text{at anchor launch}) \\ \frac{-00 \text{ m}}{568 \text{ m}} (\text{at anchor launch}) \\ \frac{-00 \text{ m}}{568 \text{ m}} (\text{at anchor launch}) \\ \frac{-00 \text{ m}}{568 \text{ m}} (\text{at anchor launch}) \\ \frac{-00 \text{ m}}{568 \text{ m}} (\text{at anchor launch}) \\ \frac{-00 \text{ m}}{568 \text{ m}} (\text{at anchor launch}) \\ \frac{-00 \text{ m}}{568 \text{ m}} (\text{m}) \\ \frac{-00 \text{ m}}{568 $	6

8 7:58 TIME 20:51 20:51 20:51 20:51 20:51	RAPID-AMOC MOOF Mooring WBALS NB: all times recorded i Date 6 ^{+h} J Setup distance Start time Start Position Latitude <u>26</u> . ITEM Mini-Trimsyn Recovery line
TIME 20:51	NB: all times recorded i Date 6 ^{+h} J Setup distance Start time Start Position Latitude <u>26</u> . ITEM Mini-Trimsyn
TIME 20:51	Date 6 ^{+A}] Setup distance Start time Start Position Latitude <u>26</u> . ITEM Mini-Trimsyn
TIME 20:51	Setup distance Start time Start Position Latitude <u>26</u> . ITEM Mini-Trimsyn
20:51 20:51	Start time Start Position atitude <u>26</u> . ITEM Mini-Trimsyn
20:51 20:51	Latitude <u>26</u> . ITEM Mini-Trimsyn
20:51	ITEM Mini-Trimsyn
20:51	/lini-Trimsyn
20:51	
1051	Recovery line
1051	
20.51	Billings 3 sphere
52 80 10.5	with Light
	Argos or Iridium Beau x 17" glass
20:52	x 17 glass
20:52	x 17" glass
20:54	BE26/53
	BE26/53
20:57	Acoustic Release #1 (tripo
20:57	coustic Release #2 (tripo
	200kg Anchor
	Argos beacon #1 ID Argo s beacon #2 ID Anchor Drop Positio atitude <u>26 テ</u>
	Incorrected water d Forrected water dep
	Acoustic Release #1 (tripo Acoustic Release #2 (tripo 200kg Anchor Release #1 arm code Release #1 release o Release #2 arm code Release #2 release o Argos beacon #1 ID Argos beacon #2 ID

RAPID-AMOC MOORI Mooring WB1 NB: all times recorded in Date 7 Setup distance 5 Start time		T DEPLOYMENT				
NB: all times recorded in Date 7 Setup distance	GMT					
Date 7 Setup distance	GMT	Cruise DY129				
Setup distance	11/2021	Cite emised time	L			
	2 nm	Site arrival time overnight	it			
Start time	14=09	End time 16=1	2			
	,					
Latitude _26.53238N Longitude _76.81550 W						
ITEM	SER NO	COMMENT	TIME			
Recovery line	n/a	ase #2 release code	14:09			
3 x Mini Trimsyns	n/a	e beacon #1 ID	14:10			
MicroCAT-ODO 50m	10543	s beacon//2 ID	14:10			
MicroCAT 52m	4068		14:10			
30" syntactic float	n/a 30-07		14:15			
with Light	W03-091	anular 12012-07 1000	116.3			
and Beacon	C02-043	Beacon ID = 300234061667220				
Nortek 100m	6275	infected water deptin	14:15			
MicroCAT 105m	4071	20 H I Repth	14:18			
MicroCAT 175m	3220		14:20			
45" syntactic float	n/a 45-02		14:27			
with Light	W03-096	1				
and Beacon	G07-055					
MicroCAT 250m	4471	Cadded later	14:30			
MicroCAT-ODO 250m	10544		14:30			
MicroCAT 324m	4720		14:33			
2 x 17" glass			14:37			
Nortek 400m	6805		14:37			
MicroCAT-ODO 408m	10555		14:40			
MicroCAT 408m	3228		14.40			
MicroCAT 500m	3270		14:43			
MicroCAT-ODO 600m	12833		14:47			
MicroCAT 700m	6822		14:50			
7 x 17" glass		· · · ·	傍			
Nortek 800m	11835	re-positioning clamps	15:02			
MicroCAT-ODO 800m	12998		15:03			
MicroCAT 900m	6121		1507			
MicroCAT-ODO 1000m	12963		15:10			
3 x 17" glass	n/a		15 19			
Nortek 1202m	8502		1519			
MicroCAT 1208m	. 6335		15 20			
Nortek 1347m MicroCAT 1353m	6325		1530			

16:12:18

Acoustic Release #2 Record codes below 2 2000kg Anchor 161218 n/a Release #1 arm code Release #1 release code Release #2 arm code Release #2 release code Argos beacon #1 ID Argos beacon #2 ID Anchor Drop Position Latitude 26.49621 N Longitude 76-8150 2W (at anchor launch) (405m (at anchor launch) Uncorrected water depth Corrected water depth